### M.L. 2016, Chp. 186, Sec. 2, Subd. 09c Project Abstract

For the Period Ending June 30, 2019

PROJECT TITLE: Conservation Easements in the Avon Hills - Phase III

PROJECT MANAGER: John Geissler

**AFFILIATION:** Saint John's Outdoor U, Saint John's University

MAILING ADDRESS: 104 New Science Building CITY/STATE/ZIP: Collegeville, MN 56321-3000

**PHONE:** (320) 363-3126

**E-MAIL:** jgeissler001@csbsju.edu **WEBSITE:** www.csbsju.edu/outdooru

FUNDING SOURCE: Environment and Natural Resources Trust Fund

LEGAL CITATION: M.L. 2016, Chp. 186, Sec. 2, Subd. 09c

**APPROPRIATION AMOUNT: \$ 1,300,000** 

**AMOUNT SPENT: \$ 1,110,239 AMOUNT REMAINING: \$ 189,761** 

#### **Sound bite of Project Outcomes and Results**

Permanently protected 477 acres of forests, grasslands, wetlands, and almost 3 miles of undeveloped shoreline in the Avon Hills of Minnesota through the acquisition of two conservation easements. Provided quality educational programming to over 2000 participants that promoted environmental literacy and illustrated the importance of conservation efforts in central Minnesota.

#### **Overall Project Outcome and Results**

Conservation easements to permanently protect private land from development are the main goal of this project located in the Avon Hills 10 miles west of St. Cloud, MN. The project permanently protected 477 acres of forests, grasslands, wetlands, and almost 3 miles of undeveloped shoreline in the Avon Hills through the acquisition of two conservation easements. These two conservation easements continue to demonstrate the effectiveness of a reverse bidding system termed the MN Multi-faceted Approach for Prioritizing Land Easements (MMAPLE) to rank submitted easement locations. MMAPLE ranks proposed easements by comparing the land's inherent ecological features to the cost per acre for the easement, thereby focusing on the best value. Land which has many inherent ecological values receives a higher score. Conversely, landowners who bid a higher price per acre for the easement receive a lower score.

Using this competitive bidding process, MMAPLE again proved its ability to efficiently leverage the grant funding. For example, the Serenity easement acquisition was purchased for \$201,100 below its full market value. Appraised value of the two purchased easements in this phase was \$1,191,000, with the grant providing \$989,900 towards acquisition; donated value of the bargain sale, in conjunction with landowner contributions to the Land Trust's stewardship fund (\$40,000) amounted to \$241,100 of total leveraged funds (almost \$100,000 more than estimates in the original proposal).

The grant also provided funding to support outreach and education to increase landowner awareness of easements and land protection as well as overall conservation. Examples of the varied educational programming offered reaching over 2000 participants included the Living in the Avon Hills Conference, MN Master Naturalist Volunteer trainings, Collegeville Colors, monthly Landowner Learning Series, and an Avon Hills Master Woodland Owner Training.

#### **Project Results Use and Dissemination**

The Land Trust shared news of the easement acquisitions on both the Avon Hills (Serenity) and (Redhead) parcels on its website and Facebook page. Multipage newsletters and flyers featuring the easements and

educational programming were mailed to every landowner with over 40 acres in the Avon Hills several times throughout the project. The MMAPLE process used in this project is being advocated for use in other grants and for other funders such as the Lessard-Sams Outdoor Heritage Council and will be presented as a topic at the national conference of the Land Trust Alliance in Raliegh, NC in October, 2019.



# **Environment and Natural Resources Trust Fund (ENRTF) M.L. 2016 Work Plan Final Report**

Date of Report: August 6, 2019

**Final Report** 

**Date of Work Plan Approval:** June 7, 2016 **Project Completion Date:** June 30, 2019

PROJECT TITLE: Conservation Easements in Avon Hills – Phase III

Project Manager: John Geissler

Affiliation: Saint John's Outdoor U, Saint John's University

Mailing Address: 104 New Science Building

City/State/Zip Code: Collegeville, MN 56321-3000

**Telephone Number:** (320) 363-3126

Email Address: jgeissler001@csbsju.edu
Web Address: www.csbsju.edu/outdooru

**Location:** Stearns County. The target area is approximately 65,000 acres in parts of the following townships: Albany, Avon, Brockway, Collegeville, Farming, LeSauk, Rockville, St. Joseph, St. Wendel, and Wakefield

Total ENRTF Project Budget: ENRTF Appropriation: \$1,300,000

Amount Spent: \$1,110,239

Balance: \$189,761

**Legal Citation:** M.L. 2016, Chp. 186, Sec. 2, Subd. 09c

#### **Appropriation Language:**

\$1,300,000 the second year is from the trust fund to the commissioner of natural resources for an agreement with Saint John's University in cooperation with Minnesota Land Trust to secure permanent conservation easements on approximately 500 acres of high-quality habitat in Stearns County, prepare conservation management plans, and provide public outreach. A list of proposed easement acquisitions must be provided as part of the required work plan. An entity that acquires a conservation easement with appropriations from the trust fund must have a long-term stewardship plan for the easement and a fund established for monitoring and enforcing the agreement. Funding for the long-term monitoring and enforcement fund must come from nonstate sources for easements acquired with this appropriation. The state may enforce requirements in the conservation easements on land acquired with this appropriation and the conservation easement document must state this authority and explicitly include requirements for water quality and quantity protection. This appropriation is available until June 30, 2019, by which time the project must be completed and final products delivered.

#### I. PROJECT TITLE: Conservation Easements in the Avon Hills -- Phase 3

#### **II. PROJECT STATEMENT:**

Use the MMAPLE reverse-bid and conservation easement ranking system to protect approximately 500 acres of priority private lands. This will be the final test in the Avon Hills using ENRTF for MMAPLE's novel method. MMAPLE uses precision conservation and a market-based approach to assure the best easement value for the ENRTF. In a new tactic, landowners will pay the MN Land Trust's stewardships costs.

The Avon Hills area is a 65,000 acre unique natural landscape located in Stearns County just 15 miles west of St. Cloud. The landscape is glacial moraine that rises out of the surrounding farmland; it contains the highest concentration of native plant communities in the county, including oak and maple-basswood forests, tamarack and mixed-hardwood swamps, and wet meadows. It harbors rare species, including American ginseng, cerulean warbler, red-shouldered hawk, Blanding's turtle, and least darter. The area has been identified as *ecologically significant* by The Nature Conservancy's Eco-Regional Plan and the MN DNR's County Biological Survey. The USF&WS, the MN DNR and others have invested in protection efforts, signaling the priority for protection. The Avon Hills now has 1,400 acres of easements, most of which were established using the ENRTF.

Using ENRTF grants, the Avon Hills team developed and twice tested a novel ranking system for acquiring easements dubbed the *Minnesota Multi-faceted Approach for Prioritizing Land Easements (MMAPLE)*. Under this system, each property is given an Environmental Benefits Score based on available data about its ecological qualities (e.g., shoreline, biodiversity, adjacency to protected properties). For properties meeting the minimum environmental threshold, MMAPLE uses a market-based approach that asks landowners to submit a sealed bid for the lowest price they will accept for a conservation easement. Those properties with the best ratio of environmental benefits to easement cost become the priority for acquisition. In the 2013-2016 round of MMAPLE, the \$1,448 /acre average payment represents just 30% of the estimated market value of undeveloped land.

MMAPLE is being promoted as new approach for combining ecological and economic factors in a reasonably simple ranking system. Using lessons-learned to fine-tune followed by a final successful test will be proof that MMAPLE is a viable model for landowners, funders, and easement holders. MMAPLE emphasizes the best easement value for the ENRTF. Also, landowner payment of the easements' stewardship costs meets a goal of LCCMR and the State Auditor.

In addition, we intend to invest in community outreach and education to ensure that local decision makers, landowners, and others understand the importance of the Avon Hills landscape and the options that exist for its protection. Finally, we will ensure that the land eligible for conservation easements will be managed effectively by supporting the development of land management plans for targeted parcels.

Due to the pending retirement of Tom Kroll (SJU project manager) on May 1, 2017, project management will be shifted to his replacement at that time. Stearns County SWCD will be contracted to do field work as they are more familiar with the local landowners and land than the incoming replacement for Kroll is likely to be.

#### **III. OVERALL PROJECT STATUS UPDATES:**

#### Project Status as of January 31, 2017:

This project has not been started as the fact of Tom Kroll's retirement in May 2017 initiated a round of talks between the funder and the partners over options to best continue the project. It was determined that Saint John's University will continue to be the grant holder and provide the project manager. The only significant

changes will be 1) the handoff of project manager to a new Saint John's employee after Kroll's retirement and 2) Saint John's will shift \$11,000 from the project manager's salary to allow for sub-contracting with Stearns County Soil and Water Conservation district (SWCD) and SWCD will perform much of the field work associated with contacting landowners, evaluating and scoring properties using MMAPLE, assisting with the silent auction process, and ranking of bids.

#### Amendment Request (01/31/2017):

Tom Kroll (the original project manager) retires in May 2017, project management will be shifted to his replacement. SJU would like to subcontract with Stearns SWCD to perform landowner outreach and engagement, as well as some initial site assessment, scoring of applicant properties and management of the sealed bids by participating landowners.

#### Amendment Approved: February 13, 2017

#### Project Status as of July 30, 2017:

The project partners have met several times since January 1, 2017 to coordinate strategic implementation of outreach within the Avon Hills program area. Under the coordination and direction of SJU and MLT, Stearns SWCD has undertaken a substantial amount of outreach and engagement with landowners in the Avon Hills over the past four months, including targeted mailings and meetings with landowners in the program area. The deadline for submission of a bid to the program has been set for December 1, 2017 at noon and must be submitted in a sealed envelope directly to the Stearns SWCD office.

## Amendment Request (08/01/2017):

SJU has named John Geissler as the new Outdoor University Director and Land Manager for the Abbey. SJU requests that John Geissler be listed as the new project manager for this grant.

#### Amendment Approved: August 3, 2017

#### Project Status as of January 31, 2018:

A first bidding round for landowners interested in participating in the program officially closed on December 1<sup>st</sup>, 2017, at which time all submitted sealed bids were opened, reviewed, and ranked. The MMAPLE ranking process identified several priority projects to pursue for easement acquisition based upon their project Conservation Value Rating (CRV), available funding and indicated bid purchase price. Easement project development will begin on these prioritized projects within the next several weeks pending review and approval of the proposed parcel list. Additional outreach and education pertaining to the Avon Hills easement program is planned for February 2018 as part of the Avon Hills Initiative conference.

#### Amendment Request (1/31/2018):

Eight sealed bids were submitted during the open bidding round. Parcels associated with each bid were ranked and prioritized using the MMAPLE process. MLT is currently seeking the addition of 3 parcels to the approved parcel list so that project development can be initiated. MLT will pursue action with the top-ranked properties prioritized for this program.

Saint John's is requesting to shift \$2,000 from the SJU Personnel (project manager) to Professional Services subcontract with Stearns County Soil and Water Conservation district (SWCD). SWCD personnel took a larger share of the individual landowner outreach than new SJU project manager because of their previous connections with landowners and did a wonderful job. Moving forward, the additional \$2000 will allow SWCD to perform additional general outreach including easement presentations/booth at "Living in the Avon Hills" and be available for continued linkage to landowners with submitted bids. SJU project management is still able to perform necessary functions of grant with shift.

#### Amendment Approved by LCCMR 4/6/18

#### Project Status as of July 30, 2018:

Project development has begun in earnest on two potential easement acquisitions. To date necessary title, surveys, appraisals, and habitat management plans have been completed or drafted for the two projects. Easement negotiations have also been initiated and closings on these two easement are anticipated to occur in Fall 2018. The owners of a potential third easement project will be approached to see if they will accept the available remaining funding to complete an easement over their property.

#### Amendment Request (7/30/2018):

MLT is currently seeking the removal of landowner names from the parcels on the approved parcel list so that landowner privacy can be protected to the extent possible under this public process. It has been MLT's practice to exclude landowner names on approved parcel lists for other ENRTF grant-funded projects.

#### Amendment Approved by LCCMR 8/6/18

#### Amendment Request (10/26/2018):

MLT is requesting to add habitat management plans as another service under the list of activities encompassed by its Professional Services related to Activity 1. This request is intended to provide consistency, specifically with intent to reflect expectations from previous conversations with LCCMR staff regarding the scope and purpose of habitat management plans created for properties that come under easement through the Avon Hills program. Shifting creation and coordination of habitat management plans also provides added continuity; there is a significant linkage between the easement document and the habitat management plan- having the easement holder coordinate the management plan as part of the process of creation of the easement is more practical from the standpoint of both project development and long-term stewardship.

#### Amendment Approved by LCCMR 11/09/2018

#### Project Status as of January 31, 2019:

The Land Trust closed on the code name "Serenity" easement on 9/28/18. The easement extinguished 7 building entitlements, and was purchased as a bargain sale, leveraging \$200,000 in acquisition costs through donation of easement value on the part of the landowner.

Project development continues on "Redhead", the final easement acquisition projected under this phase of the grant. An option agreement is out to the landowner for review and signature. A closing date is expected sometime before the end of February. The remaining easement project, "KillAzzz", has declined the offer of the remaining funding to purchase a conservation easement over their property. They have withdrawn their bid at this time.

#### **Overall Project Outcomes and Results:**

Conservation easements to permanently protect private land from development was the main goal of this project located in the Avon Hills 10 miles west of St. Cloud, MN. The project permanently protected 477 acres of forests, grasslands, wetlands, and almost 3 miles of undeveloped shoreline in the Avon Hills through the acquisition of two conservation easements. These two conservation easements continue to demonstrate the effectiveness of a reverse bidding system termed the MN Multi-faceted Approach for Prioritizing Land Easements (MMAPLE) to rank submitted easement locations. MMAPLE ranks proposed easements by comparing the land's inherent ecological features to the cost per acre for the easement, thereby focusing on the best value. Land which has many inherent ecological values receives a higher score. Conversely, landowners who bid a higher price per acre for the easement receive a lower score.

Using this competitive bidding process, MMAPLE again proved its ability to efficiently leverage the grant funding. For example, the Serenity easement acquisition was purchased for \$201,100 below its full market value. Appraised value of the two purchased easements in this phase was \$1,191,000, with the grant providing \$989,900 towards acquisition; donated value of the bargain sale, in conjunction with landowner contributions to the Land Trust's stewardship fund (\$40,000) amounted to \$241,100 of total leveraged funds (almost \$100,000 more than estimates in the original proposal).

The grant also provided funding to support outreach and education to increase landowner awareness of easements and land protection as well as overall conservation. Examples of the varied educational programming offered reaching over 2000 participants included the Living in the Avon Hills Conference, MN Master Naturalist Volunteer trainings, Collegeville Colors, monthly Landowner Learning Series, and an Avon Hills Master Woodland Owner Training.

#### **IV. PROJECT ACTIVITIES AND OUTCOMES:**

**ACTIVITY 1:** Complete approximately 500 acres of Conservation Easements (3-10 landowners) using MMAPLE Ranking and Reverse Bidding system.

Description: Help landowners permanently protect land through the use of conservation easements. Saint John's University (SJU) will partner with the Minnesota Land Trust (MLT). SJU will work with experts to "finetune" the MMAPLE system and then focus on landowner outreach, the reverse-bid process, and ranking using MMAPLE. SJU will subcontract with Stearns SWCD to perform landowner outreach and engagement performed under previous phases by SJU, including some or all of the following: a) landowner identification and outreach, b) site assessments and GIS mapping, c) scoring of properties using MMAPLE, (d) assisting with organizing a sealed bid session(s) for participating landowners. Ranking of the bids received will be led by SJU and assisted by Stearns SWCD and MLT. MLT will use the ranked parcels to negotiate easements; prepare documents including easements and baseline reports; secure appraisals, title work, and mapping; and conduct long-term easement monitoring and enforcement. The MMAPLE system will prioritize quality woodlands and wetlands and no more than 20% of any easement may be agricultural land. No irrigated lands will be allowed in the easement.

The selection of the successful landowners follows the reverse-bid process, so specific parcels will be described and submitted to LCCMR after the bidding. Landowners with completed easements will receive a payment from ENRTF for the amount they bid. ENRTF funding will be used for MLT costs specified in the budget. No ENRTF will be used for direct stewardship payments to MLT. Landowners will be asked to pay \$20,000 per easement directly to MLT for long-term stewardship costs.

Justification for the Minnesota Land Trust's proposed travel budget request is as follows. This is an estimate based on a total of 3-10 completed easements for approximately 500 acres. Costs are based on the Land Trust's 2012 cost analysis with some adjustments made for future projections and inflation in years 2016-2018. These costs anticipate working on a minimum of 6 potential projects to get to the completed number. It also anticipates working on this grant for 3 years.

There are essentially four separate site visits that occur as an easement acquisition moves from a potential easement project to a finalized, recorded conservation easement. There is an initial site visit for assessment and engagement purposes. This is followed by a visit to meet with the landowners to run through the easement documents. Another site visit is necessary for baseline documentation. A final visit occurs upon closing of the easement, when the easement document is recorded. These visits are necessary parts of the easement acquisition process. As the project develops and is determined to not be an eventual easement acquisition it is likely that only several of these visits occur.

On average a round-trip visit to the Avon Hills area is approximately 200 miles. MLT assumes 6 potential easement projects are in play from the onset.

6 initial site visits @ 200 miles/site = 1200 miles
6 visits for easement documentation @ 200 miles/site = 1200 miles
6 visits for baseline documentation @ 200 miles/site = 1200 miles
6 visits for recording and closing on easement @ 200 miles/site = 1200 miles

Total = **4,800 miles** 

4,800 miles @ current Federal mileage reimbursement = \$2,616

Rounded to \$2,500

To the extent possible MLT tries to bunch up site visits to minimize the amount of trips. MLT also tries to utilize rental car options as these are more cost effective than MLT employees using their personal vehicles to conduct site visits, or meet with landowners. However, this is not always possible. Also, inevitably during the easement acquisition process there are unexpected site visits that occur to complete the acquisition.

Summary Budget Information for Activity 1: ENRTF Budget: \$1,272,000

Amount Spent: \$ 1,088,787 Balance: \$ 183,213

Outcome	<b>Completion Date</b>
1. Protect approximately 500 acres completing permanent conservation easements for	June 30, 2019
3-10 landowners to be held by the MN Land Trust. SJU and MLT will promote program,	
contact landowners, implement the MMAPLE reverse-bidding system, and complete all	
legal components of conservation easement projects, including assurance of long-term	
monitoring and enforcement. Payments for easements to landowners will be based on	
their bids. This will result in the expansion of existing protected areas and will protect	
working forests, ecological diversity, wildlife habitat, and water quality.	
(est. \$1,168,000 from ENRTF budget.)	
2. Create land stewardship plans for landowners who bid land into the project. Provide	April 30, 2019
up to \$9/acre for land stewardship plans prepared by private sector natural resource	
professionals approved by MN DNR. (est. \$4,000 from ENRTF budget.)	
3. Fund long-term stewardship costs from non-state funds. Landowners cooperating	May 30, 2019
with MLT to create an easement will pay MLT for the stewardship costs of \$20,000 per	
easement from non-state funds. (\$0 from ENRTF budget.)	

#### Activity Status as of January 31, 2017:

This project has not been started as the fact of Tom Kroll's retirement in May 2017 initiated a round of talks between the funder and the partners over options to best continue the project. It was determined that Saint John's University will continue to be the grant holder and provide the project manager. The only significant changes will be 1) the handoff of project manager to a new Saint John's employee after Kroll's retirement and 2) Saint John's will shift \$11,000 from the project manager's salary to allow for sub-contracting with Stearns County Soil and Water Conservation district (SWCD) and SWCD will perform much of the field work associated with contacting landowners, evaluating and scoring properties using MMAPLE, assisting with the silent auction process, and ranking of bids.

#### Activity Status as of July 30, 2017:

SJU and MLT (the "partnership") convened a technical committee meeting in the spring of 2017 to review and refine the MMAPLE ranking criteria and weighting. The technical committee was made up of conservation professionals from local, state, and federal entities who were familiar with the unique ecological factors of the Avon Hills. The partnership targeted parcels through GIS analysis that were located with the Avon Hills program area, were larger than 40 acres in size, and also fell within a MN DNR designated Site of Biodiversity Significance. Mailings describing the program and soliciting interest went out to all the landowners of parcels who met these criteria. Stearns SWCD followed up with face-to-face meetings with 15 different landowners, and phone conversations with another 25 landowners to promote the program and answer questions. Encouragingly, one sealed bid has already been submitted well before the December 1st bid submission deadline. At this time it is anticipated that another 5 to 10 bids will be received by the deadline. Additionally, all past landowner applicants who submitted a bid under previous phases of the program will receive a personalized letter soliciting bids.

#### Activity Status as of January 31, 2018:

The bidding period for the first round of applications to the Avon Hills easement program under this grant officially closed at noon on December 1st, 2017. Sealed bids received prior to the bid deadline were then opened, scored, and displayed in a public meeting also held on that same day following the deadline. A total of 8 sealed bids were received during the third bid round. Bids were scored using the MMAPLE criteria and ranked by their Conservation Value Rating (CVR). Based upon available funding it appears that the top two highest CVR scores, code names "Serenity" and "Redhead" will be funded should the landowners choose to complete an easement. Both of these parcels have small amounts of agricultural land that will be included within the conservation easement area. Agricultural acreage within the easement will not exceed 20% of overall easement and landowners will not receive payment for agricultural acreage within the easement. For each individual easement terms will include provisions to sunset the agricultural uses on each property permanently. In instances were agriculture uses continue within the easement area easement terms will stipulate that all agricultural practices follow current best management practices (BMPs) established by the State of Minnesota, including any use of chemicals, pesticides, or fertilizers. The habitat management plan created for the easement property will also cross-reference and reinforce adherence to BMPs as stipulated by the easement terms, while additionally directing restoration or enhancement activities to employ current BMPs for pollinator habitat enhancement as established by the State of Minnesota. Preliminary easement negotiations, title work, and site visits will begin once the parcel list is approved. The partnership also met on December 6, 2017 to review submitted bids and discuss roles and responsibilities as grant activities shift from outreach and property ranking to easement project development.

#### Activity Status as of July 30, 2018:

Project development has begun on both the "Serenity" and "Redhead" easement projects. Title work, surveys, and appraisals have been completed for both projects, while habitat management plans have been drafted and are currently in review. Additionally, easement negotiations continue for each project, but are near final proposed draft status. Signed option agreements for each project are anticipated to be secured by mid-August, with easement closings projected for later this fall. Maps of each easement area are attached to this work plan update and a short summary of each easement project is included below:

#### Serenity Easement Project

The conservation easement will cover 286 acres of forest, wetlands, grasslands, open water, cultivated land, and also includes 3,905 of undeveloped shoreline along several unnamed open wetlands and an unnamed lake in Stearns County. Portions of the property covered by the easement are within "Upper Spunk Lake SE", a Site of Outstanding Biodiversity Significance, and "Collegeville 10", a Site of Moderate Biodiversity Significance, as identified by the MN DNR. The property is adjacent to 77 acres owned by Saint John's University and within 1 mile of the 2,900-acre Saint John's Abbey Arboretum, a property of significant importance for the Avon Hills area, which includes 1,800 acres of a MBS Site of Outstanding Biodiversity Significance and has served as a designated state wildlife refuge since 1933. Within 3 miles of the property there are five (5) other private

properties permanently protected with conservation easements held by the Minnesota Land Trust, two (2) federal Waterfowl Production Areas, two (2) Stearns County parks, and one (1) State of Minnesota Scientific and Natural Area. To date easement negotiations will prohibit residential use and development and industrial uses, while restricting agricultural uses to a limited area. Additionally, under the terms of the easement roughly 30 acres of lands currently in cultivation will be retired and restored to natural habitat by the landowner. Permanently vegetated buffers of 150-feet along all waterbodies (including wetlands) adjacent to the remaining cultivated lands on the easement property will also be put into place per terms of the conservation easement.

#### Redhead Easement Project

The conservation easement will cover 191 acres of forest, wetlands, grasslands, open water, cultivated land, and also includes 10,019 feet of undeveloped shoreline along several unnamed open wetlands and an unnamed lake in Stearns County. The property is identified as a high priority candidate for conservation for the Minnesota Scientific and Natural Areas Program based upon that program's *Strategic Land Protection Plan*. The property abuts a 34-acre private property also permanently protected with a conservation easement held by the Minnesota Land Trust. A half mile to the northwest of the property is the 2,900-acre Saint John's Abbey Arboretum, a property of significant importance for the Avon Hills area, which includes 1,800 acres of outstanding biodiversity habitat and has served as a designated state wildlife refuge since 1933. Within 3 miles of the property there are six (6) other private properties permanently protected with conservation easements held by the Minnesota Land Trust, two (2) federal Waterfowl Production Areas, two (2) Stearns County parks, and one (1) State of Minnesota Scientific and Natural Area. To date easement negotiations will prohibit residential use and development and industrial uses, while restricting agricultural uses to a limited area. Permanently vegetated buffers of 150-feet along all waterbodies (including wetlands) adjacent to the remaining cultivated lands on the easement property will also be put into place per terms of the conservation easement.

With the anticipated closings of these two easement projects, approximately 477 acres of land will be protected. This is a shortfall of 23 acres from the outcomes listed in the approved work plan, however this acreage shortage corresponds with the amount of remaining funding available. The cost of acquisition for both the Serenity and Redhead easements will total \$988,300, leaving approximately \$124,700 in remaining acquisition funding. On the approved parcel list the next highest ranked bid, "KillAzzz", behind Serenity and Redhead will be approached to see if they will accept this remaining amount in payment for an easement, though it is \$252,000 less their easement bid. They will be allowed to either accept this amount, or decline pursuing the potential sale of a conservation easement over their property at this time.

#### **Activity Status as of January 31, 2019:**

The Land Trust acquired a conservation easement over the "Serenity" project on 9/28/18 which encompassed 286 acres of forest, wetlands, grasslands, and included three quarters of a mile of undeveloped shoreline along an unnamed lake (known locally as "Winkel Lake") and several unnamed open wetlands. These natural systems are key habitat for several Species in Greatest Conservation Need, including red-shouldered hawk, Blanding's turtle, and American Bittern. Portions of the property covered by the easement are within "Upper Spunk Lake SE", a Site of Outstanding Biodiversity Significance, and "Collegeville 10", a Site of Moderate Biodiversity Significance, as identified by the MN DNR. Sites of Outstanding Biodiversity Significance contain the best occurrences of the rarest species, the most outstanding examples of the rarest native plant communities, and the most ecologically intact landscapes.

Acquisition of an easement on the "Redhead" property is projected for the end of February. Meanwhile "KillAzzz" declined the offer of remaining funding available to purchase an easement and formally withdrew their bid from the program.

Regarding the status of outcome #2 for activity 1, an amendment request transferring habitat management plans as another service under the list of activities encompassed by the Land Trust's Professional Services

related to Activity 1 was approved on 11/9/18. The Land Trust has since created habitat management plans for both the Serenity and Redhead properties-these plans interface with the conservation easement terms and requirements of the grant, and guide any habitat management occurring on the protected properties so as to protect and promote the conservation values of each property.

Regarding the status of outcome #3 for activity 1, the Land Trust received a stewardship contribution from the landowner of the Serenity easement acquisition. This contribution went to the dedicated stewardship fund which the Land Trust utilizes for the long-term monitoring and enforcement of the conservation easement.

#### **Final Report Summary:**

Through the Preserving the Avon Hills – Phase 3 program, Saint John's University, Stearns County Soil and Water Conservation District, and the Minnesota Land Trust collaborated in realizing the protection of 477 acres of important wildlife habitat through the acquisition of two conservation easements. This outcome was 23 acres shy of that proposed (500 acres). A balance of \$114,190 for easement acquisition was left unused, an amount proportional to the unmet acreage deliverables proposed through the grant. However, deliverables for leverage were significantly exceeded; \$241,100 in donative value was realized as an outcome during this phase of the program, surpassing the proposed amount (\$150,000) by nearly \$100,000. In total, across the two easement acquisitions 477 acres were permanently protected, including almost 3 miles of undeveloped shoreline (14,581 feet) and the extinction of 10 building entitlements via terms of the easement agreement.

The two completed projects – both closed during the last half of fiscal year 2019 – included:

- Serenity easement The Serenity easement acquisition is a 286-acre property in Collegeville Township, several miles south of the town of Avon. Of the 286 acres, portions are within "Upper Spunk Lake SE", a Site of Outstanding Biodiversity Significance, and "Collegeville 10", a Site of Moderate Biodiversity Significance, as identified by the MN DNR. The acquisition is adjacent to the 2,900-acre Saint John's Abbey Arboretum, a property of significant importance for the Avon Hills area, which includes 1,800 acres of a MBS Site of Outstanding Biodiversity Significance and has served as a designated state wildlife refuge since 1933. Within 3 miles of the easement there are five (5) other private properties permanently protected with conservation easements held by the Minnesota Land Trust, two (2) federal Waterfowl Production Areas, two (2) Stearns County parks, and one (1) State of Minnesota Scientific and Natural Area. The natural attributes of the easement acquisition include: 156 acres of mesic mixed-hardwood forest, 33 acres of wetlands, 12 acres of grasslands, 8 acres of open water, and 77 acres of cultivated land and includes approximately 3,671 feet of undeveloped shoreline along several unnamed open wetlands and an unnamed lake (known locally as "Winkel Lake"), a MN DNR-classified Natural Environment Lake approximately 29 acres in size.
- 2. Redhead easement The Redhead easement acquisition is a 191-acre property in Collegeville Township, approximately 2 miles south of Avon. The natural attributes of the easements acquisition include 120 acres of high-quality mesic mixed-hardwood forest, 23 acres of open water, 17 acres of grasslands, 16 acres of wetlands, 4 acres of woodlands, and 11 acres of cultivated land, and also includes 10,019 feet of undeveloped shoreline along several unnamed open wetlands and an unnamed lake in Stearns County. The property is identified as a high priority candidate for conservation for the Minnesota Scientific and Natural Areas Program based upon that program's Strategic Land Protection Plan. The Protected Property is adjacent to a 34-acre private property also permanently protected with a conservation easement held by the Minnesota Land Trust which was acquired during the first phase of the Avon Hills program in 2009. A half mile to the northwest of the easement is the 2,900-acre Saint John's Abbey Arboretum. Within 3 miles of the easement are six (6) other private properties permanently protected with conservation easements held by the Minnesota Land Trust, two (2) federal Waterfowl Production Areas, two (2) Stearns County parks, and one (1) State of Minnesota Scientific and Natural Area.

Over the course of the grant period negotiations related to the acquisition of conservation easements were initiated with three landowners. Pursuit of easements was discontinued with only one of the three landowners due to concerns with easement valuation and future tax implications, and land use restrictions imposed by the easement itself. MMAPLE again proved its ability to efficiently leverage the grant funding under this phase of the project; one of the easement acquisitions was a significant bargain sale by the landowner. For the Serenity easement acquisition the easement was purchased for \$201,100 below its full market value. Appraised value of the two purchased easements was \$1,191,000, with the grant providing \$989,900 towards acquisition; donated value of the bargain sale, in conjunction with landowner contribution to the Land Trust's stewardship fund (\$40,000) amounted to \$241,100 of total leveraged funds.

Baseline property reports were prepared for both easements, detailing the condition of the property for future monitoring and enforcement. The Environment and Natural Resources Trust Fund did not provide grant funds to the Land Trust's dedicated Stewardship and Enforcement Fund for this required perpetual obligation during this phase of the program. The Land Trust will report to LCCMR annually on the status of the easements acquired with funds through this grant.

#### **ACTIVITY 2:** Avon Hills Community Education and Outreach

**Description:** Facilitate communication among landowners, environmental groups, local units of government, and others within the Avon Hills community to promote land-use education, land protection, understanding of ecological principles, and land stewardship.

Summary Budget Information for Activity 2: ENRTF Budget: \$ 28,000

Amount Spent: \$ 21,452 Balance: \$ 6,548

Outcome	<b>Completion Date</b>
1. Increase awareness of the Avon Hills landscape and increase land stewardship by	June 30, 2019
hosting annual conferences and/or other events to provide environmental education and	
promote community involvement. Assist Avon Hills Initiative Executive committee.	

#### Activity Status as of January 31, 2017:

Nothing has been done to date using ENRTF funding as the negotiations with LCCMR were still underway. The Collegeville Colors event was held on October 16 with over 1,000 attendees going for walks in the woods of Saint John's Abbey Arboretum. <a href="http://www.csbsju.edu/outdooru/education/events/collegevillecolors">http://www.csbsju.edu/outdooru/education/events/collegevillecolors</a> . This event meets the intent of Activity 2, but no ENRTF funds were used.

#### Activity Status as of July 30, 2017:

The annual Collegeville Colors event will be held October 3, 2017. An informational booth which highlights the Avon Hills program will be part of the planned activities hosted by SJU staff. During the last week of July and first week of August 2017 Stearns SWCD will also have a booth at the Stearns County Fair with information available to landowners who might be interested in participating in the program.

#### Activity Status as of January 31, 2018:

Collegeville Colors was held in early October and an informational booth staffed by members from Stearns SWCD and MLT were present to answer questions about the Avon Hills easement program and process. The upcoming "Living in the Avon Hills" Conference is planned for February, 10 2018, and includes a slate of speakers and presentations that will focus upon issues of land management and stewardship across the Avon Hills, as well as provide additional outreach related to protection of this unique area. The 2018 conference list of speakers and sessions is included in this activity status additional materials enclosure.

#### Activity Status as of July 30, 2018:

Avon Hills conference held on February 10, 2018 was a grand success. There were 143 participants, 30 speakers, 22 exhibit booths, and all activities supported by 36 staff & volunteers. A list of the keynote and breakout session descriptions can be found here -

https://www.csbsju.edu/Documents/OutdoorU/avonhills/conference/2018AHIConferenceBrochure.pdf

#### Activity Status as of January 31, 2019:

Monthly Avon Hills "Landowner Learning Series" developed and offered through Saint John's Outdoor University. Series includes the following offerings January through June 2019: "Intro to GPS and Online Mapping", "Winter Tree and Shrub Identification", "Maple Syrup Production 101 for Landowners", "It's Your Legacy: A landowner's guide to conservation-based estate planning", "Choosing the Right Trees for Your Property and Deer Protection Techniques", and "Identifying and Managing Invasive Plant Species". https://csbsju.edu/outdooru/events/landownerlearning

We are especially excited by the "Its Your Legacy" course in which we have teamed with University of Minnesota Extension. The course will help participants explore the communication process with their family and develop a shared family vision for their land. Landowners will also have the opportunity to discuss with an attorney how they might use different estate planning tools including wills, trusts, and limited liability companies to achieve their goals.

We have further partnered with University of Minnesota Extension to offer a Master Woodland Owner cohort focused on the Avon Hills. We are currently advertising this course that will begin June 2019. http://mwop.umn.edu/join-cohort/june-2019-avon-hills

#### **Final Report Summary:**

The examples below illustrate the project was extremely successful in facilitating communication among landowners, environmental groups, local units of government, and others within the Avon Hills community to promote land-use education, land protection, understanding of ecological principles, and land stewardship.

Examples of the varied educational programming offered include the Avon Hills Conference (143 participants, 30 speakers, 22 exhibit booths, and all activities supported by 36 staff & volunteers), MN Master Naturalist Volunteer Trainings (Two week long 40 hour trainings focused on the Big Woods and Big Rivers and Prairies and Potholes which reached 44 participants – all of whom commit to 40 hours of natural resource volunteer service annually), Collegeville Colors (Preserving the Avon Hills booth at this large fall event that reaches over 1000 participants from the area), Landowner Learning Series (each workshop reached an average of 12 participants) developed and offered through Saint John's Outdoor University included the following offerings January through June 2019: "Intro to GPS and Online Mapping", "Winter Tree and Shrub Identification", "Maple Syrup Production 101 for Landowners", "It's Your Legacy: A landowner's guide to conservation-based estate planning", "Choosing the Right Trees for Your Property and Deer Protection Techniques", and "Identifying and Managing Invasive Plant Species".

We were especially pleased with the "Its Your Legacy" course in which we have teamed with University of Minnesota Extension. The 6 hour course attended by 8 family groups helped participants explore the communication process with their family and develop a shared family vision for their land. Landowners also had the opportunity to discuss various conservation options including easements followed by a session with an attorney to ask questions about how they might use different estate planning tools including wills, trusts, and limited liability companies to achieve their goals.

We have further partnered with University of Minnesota Extension to offer a Master Woodland Owner cohort focused on the Avon Hills. This intensive 6 month educational program blends online and face to face instruction covering all aspects of woodland ownership (18 participants – June to December 2019). http://mwop.umn.edu/join-cohort/june-2019-avon-hills

All of these educational efforts are critical to increase environmental literacy and illustrate the importance for conservation efforts.

#### V. DISSEMINATION:

**Description:** The work and results of this project will be shared in a number of ways including direct outreach to landowners, press releases distributed by Saint John's or the Minnesota Land Trust, print and electronic publications of the partners, and through the local media. The Avon Hills website will be a central location for information: <a href="http://www.csbsju.edu/outdooru/avonhillsinitiative">http://www.csbsju.edu/outdooru/avonhillsinitiative</a>. Finally, we will continue to share results of the MMAPLE method with interested partners as we believe it is a model that could be used more broadly.

#### Activity Status as of January 31, 2017:

None to date.

#### Activity Status as of July 30, 2017:

Stearns SWCD and SJU will send one more newsletter to residents in the Avon Hills prior to December 1<sup>st</sup> advertising the program. Several press releases which feature landowners and easements completed under previous phases of the grant program will follow the newsletter. Press releases will be sent directly to local and regional news outlets, including Minnesota Public Radio, the Saint Cloud Times, and the Outdoor News. Stearns SWCD highlighted the Avon Hills program during its weekly radio show on 1150 AM KASM on June 17, 2017.

#### Activity Status as of January 31, 2018:

In November, Stearns SWCD and SJU sent out a newsletter advertising the easement program to all landowners in the Avon Hills with ownership of at least 40 acres. This newsletter featured a property that was protected under the first round of the Avon Hills easement program, Sand Lake (Lindell). Stearns SWCD also posted related information on its website and Facebook page (on October 26, 2017) highlighting the availability of funding for the program.

Activity Status as of July 30, 2018: Advertisements for the Avon Hills conference were placed in St. Joe/Sartell Newsleaders (1/19 & 2/2), Cold Spring Record (1/12, 1/19), Facebook advertising (1/10-2/7), and  $^{\sim}4000$  piece mailing of the conference brochure including session descriptions to landowners within the 4 townships that make up the Avon Hills.

#### Activity Status as of January 31, 2019:

In December, Stearns SWCD and SJU sent out a newsletter celebrating and promoting the easement program to all landowners in the Avon Hills with ownership of at least 40 acres. This newsletter featured the "Serenity" property that was forever protected under this round of the Avon Hills easement program.

#### **Final Report Summary:**

The Land Trust shared news of the easement acquisitions on both the Avon Hills (Serenity) and (Redhead) parcels on its website and Facebook page. Four page newsletters featuring the easements and educational programming were mailed to every landowner with over 40 acres in the Avon Hills. The MMAPLE process used in this project is being advocated for use in other grants and for other funders such as the Lessard-Sams Outdoor Heritage Council and will be presented as a topic at the national conference of the Land Trust Alliance in Raliegh, NC in October, 2019.

## **VI. PROJECT BUDGET SUMMARY:**

# A. ENRTF Budget Overview:

Budget Category	\$ Amount	Overview Explanation
Personnel (SJU):	\$ 17,500	John Geissler - Project Manager & Forester, \$3,500 (71% salary, 29% benefits) 2% FTE;
		Jenny Kutter, Arboretum Office Coord.,\$4,000 (71% salary, 29% benefits) 10% FTE;
		Kyle Rauch, Arboretum Educ. Staff, \$5,000 (71% salary, 29% benefits) 10% FTE;
		Sarah Gainey, Arboretum Educ. Staff, \$1,000 (71% salary, 29% benefits) 2% FTE;
		TBD, Arboretum Educ. Staff, \$2,000 (71% salary, 29% benefits) 6% FTE;
		Jeremy Scegura, SJU Accountant, \$2,000 (71% salary, 29% benefits) 2% FTE
Professional/Technical/Service Contracts (SJU):	\$6,000	Conference speakers: Estimated \$2,000 for speaker fees and honoraria for 3 landowner educational conferences and workshops;
		Nat. Resource Professionals chosen from MN DNR approved plan preparer list: \$4,000 for preparing Forest Stewardship Plans for lands acceptable for easements. Plan costs not to exceed \$9/acre.
Professional/Technical/Service Contracts (SJU to Stearns SWCD):	\$13,000	Professional Services subcontract from to Stearns County SWCD for general outreach, personal landowner contacts, site evaluation and mapping, scoring using MMAPLE, assisting with the bidding process, and assisting with the bid ranking.
Equipment/Tools/Supplies (SJU):	\$14,000	Promotion of easements, conferences, & workshops (newspaper ads, etc.), printing conference brochures and materials, participant supplies (folders, printed info, etc.).
Professional/Technical/Service Contracts (SJU to MLT)	\$1,249,500	See details below.
		Easement Acquisition (MLT): \$1,113,000. Includes purchase price of conservation easements to protect about 500 acres of land through permanent conservation easements held by the Minnesota Land Trust. Includes title review and closing costs of \$30,000 @\$3,000 each, and mapping costs of \$10,000 @\$1,000 each for 3-10 easements. MMAPLE will be used to rank the proposed parcels.
		Personnel (MLT): \$ 90,000. Staff expenses including salaries plus eligible benefits and related costs for approximately 33% FTE for each of the 3 years as follows: Conservation directors or other land protection staff (approximately 23% FTE/yr.), legal staff and other support staff (approximately 10% FTE/yr.)
		Professional Services for Acquisition (MLT): \$44,000. Includes appraisal costs of \$40,000 @\$5,000 each, habitat

TOTAL ENRTF BUDGET:	\$1,300,000	
		miles at the current IRS rate (\$0.545 per mile).
		related travel expenses in Minnesota. Estimated at 4,800
		Travel Expenses in MN (MLT): \$2,500. Mileage and
		@\$4,000 each for 3-10 easements.
		management plans @ \$6,000 each, and \$4,000 for surveys

**Explanation of Use of Classified Staff:** Saint John's University is not a public employer and does not have "classified" staff whose salaries are being shifted from an existing public account to this ENRTF public funding. Saint John's University would not undertake this project without this additional funding and will hire additional staff or contract or modify/expand the duties of existing staff to complete this project.

#### Number of Full-time Equivalents (FTE) Directly Funded with this ENRTF Appropriation:

SJU - 0.33 FTE total (approx. 0.17/year).

# Number of Full-time Equivalents (FTE) Estimated to Be Funded through Contracts with this ENRTF Appropriation:

Natural Resource Plan Preparer – approx. 0.02 FTE/yr.

MLT staff 1.2 FTE total (approx. 0.40/year).

Appraiser – approx. 0.02 FTE/yr.

Surveyor – approx. 0.01 FTE/yr.

Stearns SWCD -- approx. 0.08 FTE/yr.

#### B. Other Funds:

Source of Funds	\$ Amount Proposed	\$ Amount Spent	Use of Other Funds
Non-state			
We anticipate a minimum landowner donation of 20% of the appraised easement values for the overall project. Actual amounts will depend upon the outcomes of the bidding process.	\$150,000	\$ 241,100	Landowners will essentially match LCCMR funds by reducing the total easement cost by donating part of the easement value.
State			
	\$0	\$	
TOTAL OTHER FUNDS:	\$150,000	\$241,100	

#### **VII. PROJECT STRATEGY:**

A. Project Partners: Minnesota Land Trust, Avon Hills Initiative, Stearns County

Saint John's Outdoor University: John Geissler, Kyle Rauch, Sarah Gainey, Jenny Kutter, Jeremy Scegura and staff

 Coordinating education and outreach, annual conference, workshops, grant management, budgeting, meeting with landowners, managing bidding process for easements

Minnesota Land Trust: Conservation staff, staff attorney, and other support staff

 Providing easement education, coordinating bidding process, meeting with landowners, developing easement documents, and monitoring and enforcing the easements.

Avon Hills Initiative: local landowners, citizens, volunteers

- Working with Outdoor U and MN Land Trust to achieve project goals

Stearns County: Environmental Services Department and Soil and Water Conservation District

As needed, assisting with info for easement documents.

- Provision of outreach service to promote the program, educate landowners about the program, and encourage qualifying landowners to submit a bid.
- Conduct site assessments of parcels to provide scoring using MMAPLE.
- Assist with the bid process and ranking of bids received.

Natural Resource Consultants and contractors:

- As needed to further the outcomes of the project.

### **B. Project Impact and Long-term Strategy:**

The past ENRTF supported phases (ML 2008-03d & ML 2013-04j) have opened up a new avenue of conservation easement prioritizing using MMAPLE and reverse-bidding. ENRTF funding of MMAPLE has allowed for innovation that is now being promoted statewide and even nationally. In addition to doing another 450-600 acres of great conservation work in the Avon Hills, we seek ENRTF funding for a final test for MMAPLE. A third successful use will firmly establish this cost-saving easement prioritization method as a potential tool for the common circumstances found in the Avon Hills and across the state. It will then be possible to seek funders from across the spectrum to continue the work in the Avon Hills. Our landscape goal is to permanently protect 70% of the remaining undeveloped landscape, or about 25,000 acres over the next 20 years.

#### C. Funding History:

Funding Source and Use of Funds	Funding Timeframe	\$ Amount
ENRTF to SJU for Avon Hills Conservation easements	2013-2016	\$772,000
ENRTF to SJU for Avon Hills Conservation easements	2008-2011	\$337,000
		\$1,109,000

#### VIII. FEE TITLE ACQUISITION/CONSERVATION EASEMENT/RESTORATION REQUIREMENTS:

**A. Parcel List:** Parcels will be identified using the MMAPLE process. Once identified and prioritized, these parcels will be brought to the LCCMR on this list for approval.

#### **B.** Acquisition/Restoration Information:

#### **Conservation Easement Acquisition**

1. Describe the selection process for identifying and including proposed parcels on the parcel list, including explanation of the criteria and decision-making process used to rank and prioritize parcels.

Using ENRTF grants, the Avon Hills team developed and twice tested a novel ranking system for acquiring easements dubbed the Minnesota Multi-faceted Approach for Prioritizing Land Easements (MMAPLE). Under this system, each property is given an Environmental Benefits Score based on available data about its ecological qualities (e.g., shoreline, biodiversity, adjacency to protected properties). For properties meeting the minimum environmental threshold, MMAPLE uses a market-based approach that asks landowners to submit a sealed bid for the lowest price they will accept for a conservation easement. Those properties with the best ratio of environmental benefits to easement cost become the priority for acquisition. In the 2013-2016 round of MMAPLE, the \$1,448 /acre average payment represents just 30% of the estimated market value of undeveloped land.

MMAPLE is a good approach for combining ecological and economic factors in a reasonably simple ranking system. MMAPLE emphasizes the best easement value for the ENRTF. Also, landowner payment of the easements' stewardship costs meets a goal of LCCMR and the State Auditor.

2. List all adopted state, regional, or local natural resource plans in which the lands included in the parcel list are identified. Include a link to the plan if one is available.

Minnesota Statewide Conservation and Preservation Plan, 2008. Parcels not identified, but priorities are identified. <a href="http://www.lccmr.leg.mn/documents/scpp/scpp">http://www.lccmr.leg.mn/documents/scpp/scpp</a> final plan v2.html#

Stearns County Comprehensive Plan – Avon Hills Overlay District. 2008 Chapter 3

<a href="http://www.co.stearns.mn.us/Environment/LandUseandSubdivision/ComprehensivePlanning">http://www.co.stearns.mn.us/Environment/LandUseandSubdivision/ComprehensivePlanning</a>

3. For any conservation easement acquired, a restoration and management must be prepared. Summarize the components and expected outcomes of restoration and management plans for parcels acquired by your organization, how these plans are kept on file by your organization, and overall strategies for long-term plan implementation, including how long-term maintenance and management needs of the parcel will be financed into the future.

A Forest Stewardship Plan (FSP) is created by a DNR-certified professional forester or other natural resource professional for each acquired easement. This stewardship plan is comprised of a general property description, ecological classification, landowner goals, landscape goals, native plant community summary, and stand inventories. Management objectives and recommendations by stand, as well as a suggested timeline for proposed management activities are also included in the plan. The FSP is subject to an approval process by Land Trust staff and then included with the easement document in the Land Trust's files as a guide for current and long-term management of the property. All management activities, if undertaken, are the responsibility of the individual landowners, who must follow the prescriptions of the FSP. Financing for long-term maintenance and management is the responsibility of the landowner, but other state-, federal- and other funding sources may be available.

4. For each parcel to be conveyed to a State of Minnesota entity (e.g., DNR) after purchase, provide a statement confirming that county board approval will be obtained.

N/A

5. If applicable (see M.S. 116P.17), provide a statement confirming that written approval from the DNR Commissioner will be obtained 10 business days prior to any final acquisition transaction. A copy of the written approval should be provided to LCCMR.

The Minnesota Land Trust will request, at least 10 days prior to closing, and obtain written approval by the DNR Commissioner for easement acquisitions under this grant.

Provide a statement addressing how conservation easements will address specific water quality
protection activities, such as keeping water on the landscape, reducing nutrient and contaminant loading,
protecting groundwater, and not permitting artificial hydrological modifications.

The Minnesota Land Trust takes great care in protecting the natural resources, inclusive of surface and ground waters, that underpin each of its conservation easements. Our standard conservation easement template contains fifteen (15) different provisions that specifically afford protection to surface and groundwater resources.

Beyond this, each easement is individually drafted to meet the unique features of the property and affords substantial protection to its water resources. Land uses that may impact water quality – including residential, agricultural, industrial or commercial uses – are significantly curtailed or eliminated. In turn this will help keep water in the landscape, eliminate adverse hydrological modifications, and reduce pollutant nutrient and

contamination loading. In order to enroll, all properties within the ENRTF-funded Avon Hills program must possess >80% natural habitat cover (e.g., forest, wetlands) that afford greatest protection for both biotic and water resources over time; these habitats are further protected in perpetuity through the crafting of easements. No irrigated lands will be allowed in the easements.

Moreover, the project partners (St. Johns University and Minnesota Land Trust) have strategically incorporated water quality issues in its MMAPLE project selection criteria. Conservation easements acquired through the Avon Hills program are targeted toward high-quality natural habitats; those projects that rank the highest include riparian and wetland in addition to forest habitat. Moreover, projects are assessed as to how they contribute to the goals of local comprehensive plans, water plans, State conservation strategies, or other documented public policies which have identified water quality objectives related to the property. Therefore, we are selecting projects which are contributing positively to the health of surface and ground waters and including these features as part of the project's stated public benefits.

Finally, Minnesota Land Trust believes that easement language is only a first step towards effective perpetual conservation. Our easement program includes annual monitoring of all properties, working with landowners to understand and comply with the terms of their easements, effective record keeping, and swift enforcement when necessary. These efforts have contributed to our accreditation by the Land Trust Accreditation Commission.

7. Describe the long-term monitoring and enforcement program for conservation easements acquired on parcels by your organization, including explanations of the process used for calculating conservation easement monitoring and enforcements costs, the process used for annual inspection and reporting on monitoring and enforcement activities, and the process used to ensure perpetual funding and implementation of monitoring and enforcement activities.

Land protected through conservation easements will be sustained through the Minnesota Land Trust's state-of-the-art standards and practices for conservation easement stewardship. The Minnesota Land Trust is a nationally-accredited land trust with a very successful stewardship program that includes annual property monitoring, effective records management, addressing inquiries and interpretations, tracking changes in ownership, investigating potential violations and defending the easement in case of a true violation.

It is the policy of the Minnesota Land Trust to monitor each property protected by a conservation easement once a year — and more frequently if necessary. It is our goal to prevent easement violations; frequent contact with the land and the landowner helps us achieve that goal. Monitoring is typically done in person by a Land Trust staff or certified volunteer monitor walking the protected property.

It is the policy of the Minnesota Land Trust to hold and enforce its conservation easements as written. The organization is prepared to correct violations of easement terms and to legally defend and enforce its easements when necessary. The MLT calculates the costs associated with each easement through an extensive costs analysis which is updated periodically and shared with LCCMR staff. Factors that lead to the overall cost include location of the property, size, and breadth or reserved rights.

Prior to completing any easements under this work plan, the Minnesota Land Trust will work with LCCMR staff to develop appropriate easement language incorporating the State of Minnesota's conservation easement enforcement rights as required by this appropriation.

IX. VISUAL COMPONENT or MAP(S): See attachment

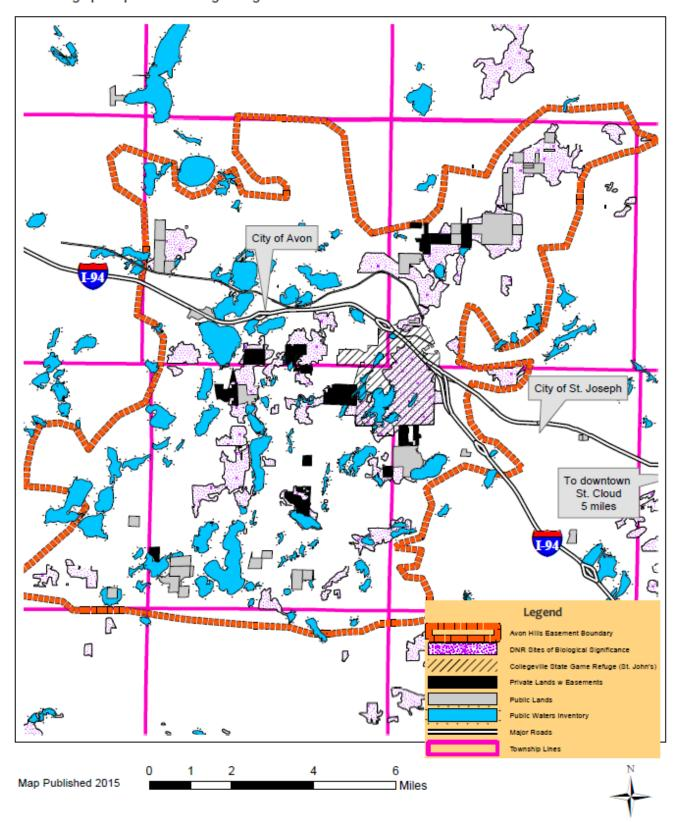
## X. RESEARCH ADDENDUM: N/A

#### **XI. REPORTING REQUIREMENTS:**

Periodic work plan status update reports will be submitted no later than January 31, 2017, July 30, 2017, January 31, 2018, July 30, 2018, and January 31, 2019. A final report and associated products will be submitted between June 30 and August 15, 2019.

# Avon Hills of Stearns County - 65,000 acres

Amazing open space and biological significance within 5 miles of St. Cloud and 60 miles of the Twin Cities



MMAPL											nd Eac		+-1			
	.E Metho	d (Minn	esota N	∕Iulti-fa	cete	d Ap	pro	ach for Pri	OFILIZI	ng Lar	iu Las	emer	itsj			
	Avon Hi	lls Area C	onserva	tion Fas	emer	nt Bid	We	orksheet		Formulas up	dated 2 Ano	net 2014 by	T Keell			
andowner Co		Example	-					to identify your propert	*1	r Omnass up	manu a ring	Lat 2014 09	I. PLIQUE			
ate prepared:		28-Jul-14		(make up a na		C GLOL WILL	oc useu	lo atenay you proper	,,							
ate prepareu.		20-301-14		ol data in the M	andre midd	the blue o	nd own	colors to determine Em	oimonmental E	and the Brief		L				
wironmental	Environmental							nined by the land feature				Purple are				
enefits Points	Weighting Factor	Units Affected						nts. Red = Conservation								
BP= weighting f	factor x units)															
		Size of Property	(based on tax s	tatement acres	)											
		80				us to this r	mnose	leasement. (For inform	retion only)							
815	10+	26						ruse site acres within the								
913	10 4	/3														
		80						he easement that would t			W. LOU					
		_						nclude only those acres	owned by app	plicant.)						
815	10+	75	Total contiguo	us easement acn	es or large	st block if	not all a	acres are contiguous								
		Special Natural &	& Cultural Reso	surces to be Pro	otected by	y the Ease	ment (e	count only those acres	covered by t	he easement)	)					
0	250	0	Acres of Outst	anding Quality I	ONR Site	of Biodiv	ersity Si	ignificance (SOBS) (Ros	inded up to n	earest 5 acres	)					
6,000	150	40	Acres of High	Quality DNR Si	tes of Bio	diversity S	ignifica	nce (SOBS) (Rounded u	p to nearest 5	acres)						
0	75		Acres of Mode	rate Quality DN	IR Sites o	f Biodivers	aity Sign	ificance (SOBS) (Roun	ded up to nea	arest 5 acres)						
538	1	538	Feet of Shorelin	ne on "public w	aters" (ste	cams, lake	st wetle	ands>10 ac) from the Pu	blic Water In	ventory Mon	(mund up to	nearest 100				
.0	1+							lic waters" for each lake					nearest 10)			
	100							water or aquifer recharge								
0	100									other declar	ated const-	Sections				
0		•						designated scenic road,		other design	ancu scenic	matter.				
0	50	•	# of documents	ed sites of histor	scal or cu	itural signi	ficance v	which will be protected.		_						
												_			$\vdash$	
								ent (count only those as								
756	10+	70	Acres to be use	ed for working f	orest, prai	ińe, preser	ved fore	st, savanna, or wetland.	(Not intende	d for agricult	ure, pasturin	g, or horticul	lture.)			
25	5	5	Acres to be alk	owed for use as	agricultu	e, pasturin	g, or ho	rticulture.								
0	5		Acres for which	h a current land	тападел	ent plan e	cists. (i.	e. Forest Stewardship P	an or NRCS	Farm Plan)						
		Location of the P	roperty to be P	rotected (com	nt only th	ose acres	covered	by the easement)								
0	100		Acres on which													
								ither public land or other								
815	10+							_					>			
815	10+	75	Acres which ar	e inside some k	and of spe	cially desi	granted c	onservation protection a	rea. (Towns	hip, county or	enservation o	vertay distri	et)			
		Building Allotmo	nts to be Exting	uished, or Reta	ained for	Future Us	se, or ar	e Already Used by the	Applicant (	within next fi	all "40")					
		(Include building ar	eas inside the eas	ement area plus	those cont	rolled by th	e applica	ent outside the easement t	ast would fall	within the nex	t largest full	40" or Gov.	Lot.)			
		A40	Current proper	ty zoning. Exar	nples A5,	T20, A40	- Check	with zoning board.								
		2	Total number of	of building allots	nents (use	d or unuse	d) that s	are assigned by zoning.	(Often 1 per	40 acres. Cl	eck with zo	ning board.)				
		1	Number of buil	ding allotments	already u	sed or to b	e retaine	ed from above. (Include	e any existing	homesites yo	uown)					
2,000	2000	1	Number of buil	ding allotments	to be exti	nguished v	vithin th	e proposed easement are	9.							
		1						ding sites? Clustered by		hat have adio	ining bounds	ries are cour	sted as 1 area			
		Feter Labour				huilding si			record lone							
		Enter I above		Boundaries of		building si	tes must	agom on the longest o	second long	est sauc to oc	COMMUNICAN IN					
			U	Boundaries of	indvidual											
		1		Boundaries of arste legal cases	indvidual ment docu	iment sets	need to l	be created? (Multiple b	idders or cur	rent/future las	nd splits requ	ire separate				
		1 50	\$ /acre Admin	Boundaries of anate legal easer fee for multiple	indvidual ment docu	iment sets	need to l		idders or cur	rent/future las	nd splits requ	ire separate				
11,765	SUB-TOTAL OF	1 50	\$ /acre Admin	Boundaries of anate legal easer fee for multiple	indvidual ment docu	iment sets	need to l	be created? (Multiple b	idders or cur	rent/future las	nd splits requ	ire separate				
11,765	SUB-TOTAL OF	90 ENVIRONMENTA	\$ /scre Admin AL BENEFITS I	Boundaries of a sarate legal easer fee for multiple POINTS	ment docu	ment sets : is. (\$15,0	need to l	be created? (Multiple b dditional legal easement	idders or cur sets needed	rent/future las	nd splits requ	ire separate				
		SO ENVIRONMENT.	\$ /acre Admin AL BENEFITS : y) for Not Extin	Boundaries of arate legal cases fee for multiple POINTS	ment docu	iment sets its. (\$15,0	need to l 00 per a (100%	be created? (Multiple be dditional legal easement protection = no deduct	idders or cur sets needed ions)	rent/future lar /acres protect	nd splits requed. \$0 fee f	ire separate or the first ca				
	SUB-TOTAL OF	SO ENVIRONMENT.	\$ /acre Admin AL BENEFITS : y) for Not Extin	Boundaries of arate legal cases fee for multiple POINTS	ment docu	iment sets its. (\$15,0	need to l 00 per a (100%	be created? (Multiple b dditional legal easement	idders or cur sets needed ions)	rent/future lar /acres protect	nd splits requed. \$0 fee f	ire separate or the first ca				
	= sub-total of Env	SO ENVIRONMENT.  Deductions (if any 94%	\$ /scre Admin AL BENEFITS   y) for Not Extin Percent of land	Boundaries of arate legal cases fee for multiple POINTS againshing all Be in the casemen	ment docu	iment sets its. (\$15,0	need to l 00 per a (100% ext highe	be created? (Multiple be dditional legal easement protection = no deduct	idders or cur sets needed ions)	rent/future lar /acres protect	nd splits requed. \$0 fee f	ire separate or the first ca				
11,765	= sub-total of Env	SO ENVIRONMENT.  Deductions (if any 94%	\$ /acre Admin AL BENEFITS:  y) for Not Extin Percent of land Percent of total	Boundaries of arste legal cases fee for multiple POINTS  againshing all But in the easement allotments to expense of the point of the p	ment docu easemen ailding Al t compare extinguishe	inent sets: is. (\$15,0 llotments id to the ne id. (Must)	need to l 00 per a (100% ext highe	be created? (Multiple be delitional legal easement protection = no deduct st "full 40" or government	idders or cur sets needed ions) at lot. (Prote	rent/future las /acres protect /acres protect /acres protect /acres protect	nd splits required. \$0 fee f	ire separate for the first or ciscos.)				
11,765 10,000	= sub-total of Env	SO ENVIRONMENT.  Deductions (if an 94% 50%	\$ /acre Admin AL BENEFITS:  y) for Not Extin Percent of land Percent of total	Boundaries of arste legal cases fee for multiple POINTS  againshing all But in the easement allotments to expense of the point of the p	ment docu easemen ailding Al t compare extinguishe	inent sets: is. (\$15,0 llotments id to the ne id. (Must)	need to l 00 per a (100% ext highe	be created? (Multiple be definional legal easement protection = no deduct at "full 40" or governme 6 for full credit.)	idders or cur sets needed ions) at lot. (Prote	rent/future las /acres protect /acres protect /acres protect /acres protect	nd splits required. \$0 fee f	ire separate for the first or ciscos.)				
11,765 10,000	= sub-total of Env	SO ENVIRONMENT.  Deductions (if an 94% 50%	\$ /acre Admin AL BENEFITS:  y) for Not Extin Percent of land Percent of total	Boundaries of arste legal cases fee for multiple POINTS  againshing all But in the easement allotments to expense of the point of the p	ment docu easemen ailding Al t compare extinguishe	inent sets: is. (\$15,0 llotments id to the ne id. (Must)	need to l 00 per a (100% ext highe	be created? (Multiple be definional legal easement protection = no deduct at "full 40" or governme 6 for full credit.)	idders or cur sets needed ions) at lot. (Prote	rent/future las /acres protect /acres protect /acres protect /acres protect	nd splits required. \$0 fee f	ire separate for the first or ciscos.)				
11,765 10,000	= sub-total of Env	SO ENVIRONMENT.  Deductions (if an 94% 50%	\$ /acre Admin AL BENEFITS:  y) for Not Extin Percent of land Percent of total	Boundaries of arste legal cases fee for multiple POINTS  againshing all But in the easement allotments to expense of the point of the p	ment docu easemen ailding Al t compare extinguishe	inent sets: is. (\$15,0 llotments id to the ne id. (Must)	need to l 00 per a (100% ext highe	be created? (Multiple be definional legal easement protection = no deduct at "full 40" or governme 6 for full credit.)	idders or cur sets needed ions) at lot. (Prote	rent/future las /acres protect /acres protect /acres protect /acres protect	nd splits required. \$0 fee f	ire separate for the first or ciscos.)				
11,765 10,000	= sub-total of Em =(.35+ %)x above 100%	50 ENVIRONMENT. Deductions (if any 94% 50% 75	\$ /scre Admin AL BENEFITS   y) for Not Extin Percent of Isad Percent of total Acres of protect	Boundaries of arste legal esser- fee for multiple POINTS againshing all Be in the essement allotments to e- cted land per hor	ment docu easemen ailding Al t compare extinguishe	inent sets: is. (\$15,0 llotments id to the ne id. (Must)	need to l 00 per a (100% ext highe	be created? (Multiple be definional legal easement protection = no deduct at "full 40" or governme 6 for full credit.)	iddess or custsets needed ions) at lot. (Prote for 100%. 16	sens/future las /acres protect /acres protect /acres protect //acres = 80% //acres = 80%	ad splits requed. \$0 fee f	ire separate for the first or ciscos.)				
11,765 10,000 10,000	= sub-total of Em =(.35+ %)x above 100%	Deductions (if any 94% 50% 75	\$ /scre Admin AL BENEFITS () (c) for Not Extin Percent of land Percent of total Acres of protect and Example	Boundaries of Bo	ment docu easemen ailding Al t compare extinguishe mesite or	ment sets its. (\$15,0 liotments d to the ne ed. (Must i developed	(100%) (100%) out higher be >65% cluster.	be created? (Multiple bedditional legal easement dditional legal easement protection — no deduct x 1/414 do' or government is for full credit.) Must exceed 75 acres	iddess or custsets needed ions) at lot. (Prote for 100%. 16	rens/future lar /acres protect  /acres protec	ad splits requed. \$0 fee fi	ire separate or the first ea	sement.)	Fig. no.		
11,765 10,000 10,000	= sub-total of Em =(.35+ %)x above 100%	Deductions (if any 94% 55% 75	\$ /scre Admin AL BENEFITS ( ) for Not Extin Percent of land Percent of total Acres of protect and Example TOTAL EN	Boundaries of large legal easers legal easers legal easers fee for multiple POINTS  eguishing all Be in the easement allotments to exted land per hot	ment docu ment docu easemen aliding Al compare extinguishe mesite or	inent sets is. (\$15,0 liotments d to the ne hd. (Must i developed	(100%) (1	be created? (Multiple tedditional legal easement protection = no deducts st "full 40" or governme for full credit.) Must exceed 75 acres	iddess or custsets needed ions) at lot. (Prote for 100%. 16	rens/future larens/future lare	ad splits requed. \$0 fee f	ire separate or the first ex- ctions.)	nmental Beneral			
11,765 10,000 10,000 10,000	= sub-total of Em =(.35+ %)x above 100% 10,000 \$1,000	10 S00 ENVIRONMENT. Deductions (if are 94% 50% 75 S0% 10,000 10,000 5500 5500 5500 5500 5500	\$ /acre Admin AL BENEFITS   y) for Not Extin Percent of Isad Percent of total Acres of protec  and Example TOTAL EN \$ per acre you	Boundaries of annate legal cases for for for multiple POINTS in the easement allocates to extend and per hot virronaments to extend lead per hot virronaments was to be paid	indvidual ment docu e easement ailding Al t compare extinguishe mesite or	Months and the result of the r	(100%) oct higher be >6.5% cluster.	be created? (Multiple technique) Additional legal easement protection = no deduct at "full 40" or governme for full credit.) Must exceed 75 acres your land. 2 3 bids.)	iddess or custsets needed ions) at lot. (Prote for 100%. 16	rens/future lar /acres protect  /acres protec	ad splits required. \$0 fee for the second splits reduced as the second spl	cions.)	nmental Bene	for the easen		
11,765 10,000 10,000 10,000 10,000 52,000	= sub-total of Em =(.35+ %)x above 100% 10,000 \$1,000	1 50 ENVIRONMENT, Deductions (if any 94% 50% 75  Final Calculation 10,090 5500 50	5 /acre Admin AL BENEFITS :  9) For Not Extin Percent of Isad Percent of Isad Acres of protect  and Example:  TOTAL EN  5 per acre you Extra 5/ac adm	Boundaries of sarate legal cases for for for for multiple POINTS againshing all Be in the easement allotments to e total land per hor  VIRONMENTATION want to be paid in fee for bids in	indvidual ment docu- cessement aliding Ali compare stringuishe mesite or	lotments d to the ne bd. (Must it developed	(100% oct higher NTS for chaster.	be created? (Multiple be additional legal essement shifting and sessement protection = no deduce st "full 40" or government, for full credit.) Must exceed 75 scress  your land. 3 3 bids.) essements.	iddess or custsets needed ions) at lot. (Prote for 100%. 16	rens/future larens/future lare	ad splits required. \$0 fee for the second splits no deduce the second se	ire separate or the first or the first or this cons.)  Fotal Environ acre you wan a dmin fee to	nmental Bene	for the easen tal price /scr		
11,765 10,000 10,000 10,000 52,000 50 5.0	= sub-total of Em =(.35+%)x show 100% 10,000 \$1,000 50	1 50 ENVIRONMENT. Deductions (if any 94% 50% 75 Final Calculation 10,000 5500 50 20.0	\$ /acre Admin Al. BENEFITS   y) for Not Estin Percent of Isad Percent of Isad Acres of protect  and Example  TOTAL By \$ per acre you Entre \$\frac{1}{2}\text{care}\$ and  Your CON	Boundaries of same legal cases for for for multiple POINTS  againshing all But in the essences of allotments to extend land per hor legal to the legal cases of the l	ment docu- easement  ailding Al e compare extinguishe mesite or  AL BENE for the es- seeding m  VALUE I	lotments d to the ne bd. (Must l developed	(100% (100%) (10	be created? (Multiple be delikional legal easement delikional legal easement series of the first series of	iddess or custsets needed ions) at lot. (Prote for 100%. 16	rens/future larens/future lare	clow.  (A) = Your  (B) = \$ per  (C) Add thi  (D) = Your	ire separate or the first or th	numental Benerial benerial benerial benerial benerial benerial to be paid for (B) your total or Value Ration	for the easen tal price /scr	e	
11,765 10,000 10,000 10,000 52,000 50 5.0	= sub-total of Em =(.35+ %)x above 100% 10,000 \$1,000	1 50 ENVIRONMENT. Deductions (if any 94% 50% 75 Final Calculation 10,000 5500 50 20.0	\$ /acre Admin Al. BENEFITS   y) for Not Estin Percent of Isad Percent of Isad Acres of protect  and Example  TOTAL By \$ per acre you Entre \$\frac{1}{2}\text{care}\$ and  Your CON	Boundaries of same legal cases for for for multiple POINTS  againshing all But in the essences of allotments to extend land per hor legal to the legal cases of the l	ment docu- easement  ailding Al e compare extinguishe mesite or  AL BENE for the es- seeding m  VALUE I	lotments d to the ne bd. (Must l developed	(100% (100%) (10	be created? (Multiple be delikional legal easement delikional legal easement series of the first series of	iddess or custsets needed ions) at lot. (Prote for 100%. 16	rens/future larens/future lare	clow.  (A) = Your  (B) = \$ per  (C) Add thi  (D) = Your	ire separate or the first or th	nmental Bene	for the easen tal price /scr	e	
11,765 10,000 10,000 10,000 52,000 52,000 5.00 Conservation	= sub-total of Em- =(.35+ %)x sbore 100%  10,000 \$1,000 \$1,000 \$1,000 a Value Ratings =	10 ENVIRONMENT. Deductions (if are 94% 50% 75 Final Calculations 10,000 \$500 20.0 Environmental Benerata	5 /acre Admin AL BENEFITS I y) for Not Extin Percent of land Percent of load Acres of protect  and Example TOTAL EN 5 per acre you put Sic adm YOUR COR files Points / YOU Total acres you Total acres you Total acres you	Boundaries of annate legal essential legal ess	ment document  aidding Al AL BENE  for the eaceding m  VALUE II  for the eaceding m  g with an	Botments d to the se d. (Must l developed  FITS POD sement. (() one than on RATING - sement + A n easement.	(100% of higher than 1000 per a control to the cont	be created? (Multiple be delikional legal easement delikional legal easement series of the first series of	iddess or custsets needed ions) at lot. (Prote for 100%. 16	rens/future larens/future lare	elow.  (A) = Your (C) Add this (D) = Your (D) Co	cions.)  Fotal Environ  acre you was a drain fee to Conservation was revealed to the conservation of the c	numental Benerial benerial benerial benerial benerial benerial to be paid for (B) your total or Value Ration	for the easen tal price /acr 6 = (A) + (B+	φ.	
11,765 10,000 10,000 10,000 52,000 50 Conservation	= sub-total of Em- =(.35+ %)x sbore 100%  10,000 \$1,000 \$1,000 \$1,000 a Value Ratings =	10 ENVIRONMENT. Deductions (if are 94% 50% 75 Final Calculations 10,000 \$500 20.0 Environmental Benerata	5 /acre Admin Al, BENEFITS I  2) for Not Extin Percent of Istal Percent of Istal Acres of protect  5 and Example TOTAL EN  5 per acre you Ents Size adm YOUR COR Class / (You Core Class / (You	Boundaries of annate legal essential legal ess	ment document  aidding Al AL BENE  for the eaceding m  VALUE II  for the eaceding m  g with an	Botments d to the se d. (Must l developed  FITS POD sement. (() one than on RATING - sement + A n easement.	(100% of higher than 1000 per a control to the cont	be created? (Multiple be delikional legal easement delikional legal easement series of series	iddess or custsets needed ions) at lot. (Prote for 100%. 16	rens/future larens/future lare	clow.  (A) = Your  (B) = S per  (D) = C (C) Add this  (E) = Total	tions.)  Fotal Envisors acre you was a dmin fee to Conservation V acres you as	numerital Benerital Benerital Benerital Benerital Benerital Benerital to be paid for (B) your to be will be a failings on Value Ratings	for the easen tal price /acr 8 = (A) + (B+ with an ease	re rec) ment.	
11,765 10,000 10,000 10,000 \$2,000 \$2,000 \$5.0 Conservation	= sub-total of Em- =(.35+ %)x sbore 100%  10,000 \$1,000 \$1,000 \$1,000 a Value Ratings =	10 ENVIRONMENT. Deductions (if are 94% 50% 75 Final Calculations 10,000 \$500 20.0 Environmental Benerata	5 /acre Admin AL BENEFITS I y) for Not Extin Percent of land Percent of load Acres of protect  and Example TOTAL EN 5 per acre you put Sic adm YOUR COR files Points / YOU Total acres you Total acres you Total acres you	Boundaries of annate legal essential legal ess	ment document  aidding Al AL BENE  for the eaceding m  VALUE II  for the eaceding m  g with an	Botments d to the se d. (Must l developed  FITS POD sement. (() one than on RATING - sement + A n easement.	(100% of higher than 1000 per a control to the cont	be created? (Multiple be delikional legal easement delikional legal easement series of series	iddess or custsets needed ions) at lot. (Prote for 100%. 16	rens/future larens/future lare	clow.  (A) = Your  (B) = S per  (D) = C (C) Add this  (E) = Total	tions.)  Fotal Envisors acre you was a dmin fee to Conservation V acres you as	namental Benerati to be paid if to (B) year to be paid if to (B) year to the paid and the control of the contro	for the easen tal price /acr 8 = (A) + (B+ with an ease	re rec) ment.	
11,765 10,000 10,000 10,000 \$2,000 \$2,000 \$5.0 Conservation	= sub-total of Em- =(.35+ %)x sbore 100%  10,000 \$1,000 \$1,000 \$1,000 a Value Ratings =	10 ENVIRONMENT. Deductions (if are 94% 50% 75 Final Calculations 10,000 \$500 20.0 Environmental Benerata	5 /acre Admin AL BENEFITS I y) for Not Extin Percent of land Percent of load Acres of protect  and Example TOTAL EN 5 per acre you put Sic adm YOUR COR files Points / YOU Total acres you Total acres you Total acres you	Boundaries of annate legal essential legal ess	ment document  aidding Al AL BENE  for the eaceding m  VALUE II  for the eaceding m  g with an	Botments d to the se d. (Must l developed  FITS POD sement. (() one than on RATING - sement + A n easement.	(100% of higher than 1000 per a control to the cont	be created? (Multiple be delikional legal easement delikional legal easement series of series	iddess or custsets needed ions) at lot. (Prote for 100%. 16	rens/future larens/future lare	clow.  (A) = Your  (B) = S per  (D) = C (C) Add this  (E) = Total	tions.)  Fotal Envisors acre you was a dmin fee to Conservation V acres you as	namental Benerati to be paid if to (B) year to be paid if to (B) year to the paid and the control of the contro	for the easen tal price /acr 8 = (A) + (B+ with an ease	re rec) ment.	
11,765 10,000 10,000 10,000 52,000 52,000 50 Conservation 75 \$150,000	= sub-total of Em=(.35+ %)x above 100% 10,000 \$1,000 \$1,000 \$0 10.0 a Value Ratings = 175 \$75,000	1 50 50 ENVIRONMENT. Deductions (if are 94% 50% 50% 75 Final Calculation 10,000 5500 20.0 Environmental Bene 75 \$37,500	5 /acre Admin Al, BENEFITS I  2) for Not Extin Percent of Isad	Boundaries of sante legal cases fee for multiple POINTS  regularities at III and a second and a second and a second and per house to the sante second and per house second and pe	indvidual ment document document document document document attention of compares attinguishe or a tringuishe for the ea executing in the ea execu	interest sets is (\$15,00 kg   100 kg	(100% (100%) (10	be created? (Multiple technical legal easement protection = no deducts is full 40° or government is full 40° or government Must exceed 75 actes  your land. 3 bids.) cassements. is benterf  be:	idders or cut sets needed ions) nt lot. (Prote for 100%. 14 Hand calculus S	secoyTuture las facres protect  cetion > 80%  60+ acres = n  10,000  per acre  50	clow.  (A) = Your  (B) = S per  (C) Add this  (D) = Your  (D) Cc  (E) = Total 1	tions.)  Fotal Envisors acre you was a dmin fee to Conservation V acres you as	namental Benerati to be paid if to (B) year to be paid if to (B) year to the paid and the control of the contro	for the easen tal price /acr 8 = (A) + (B+ with an ease	re rec) ment.	
11,765 10,000 10,000 10,000 52,000 52,000 5.0 Conservation 75 \$150,000	= sub-total of Em=(.35+ %)x above 100% 10,000 \$1,000 \$1,000 \$0 10.0 a Value Ratings = 175 \$75,000	1 50 50 ENVIRONMENT. Deductions (if are 94% 50% 50% 75 Final Calculation 10,000 5500 20.0 Environmental Bene 75 \$37,500	5 /acre Admin Al, BENEFITS I  2) for Not Extin Percent of Isad	Boundaries of sante legal cases fee for multiple POINTS  regularities at III and a second and a second and a second and per house to the sante second and per house second and pe	indvidual ment document document document document document attention of compares attinguishe or a tringuishe for the ea executing in the ea execu	interest sets is (\$15,00 kg   100 kg	(100% (100%) (10	be created? (Multiple be delikional legal easement delikional legal easement series of series	inidders or cust sets needed isons) at lot. (Prote for 100%. 1s	sees/future las /acres protect /acres protect /acres protect /acres = n /acre	elow.  (A) = Your  (B) = \$ per  (C) Add thi  (D) = Your  (E) = Total \$	Fotal Envisor as drain feet of the first or	numerial Beneral to be paid to be paid to be paid to be paid to me and the second of t	for the cases sal price /scs 8 = (A) + (B+ with an case pted. (F)=()	ment.	
11,765 10,000 10,000 10,000 \$2,000 \$0 5.00 Conservation 75 \$150,000	= sub-total of Em- =(.35+ %)x sbore 100%  10,000 \$1,000 \$1,000 \$0 10,00 a Value Ratings = 75 \$75,000 must not exceed	Deductions (if are 94% 50% 75 75 75 75 75 75 75 75 75 75 75 75 75	5 /acre Admin Al. BENEFITS 1  2) for Not Extin Percent of land Percent of land Percent of total Acres of protect  and Example TOTAL Ext Sper acre you Extra S/ac adm YOUR CON first Points / (Yo Total SS you  to appraised y	Boundaries of arrate legal cases for for multiple POINTS  POINTS  Ignishing all Be in the easement allotments to ested land per house to be a seen as to be paid in fee for bids in fee for bids in fee for bids in the seen are to be paid in fee for bids in the fee fee fee fee fee fee fee fee fee f	ment docu- casement dilding Al- accomparatinguished ment docu- casement dilding Al- accomparatinguished mentle or dilding Al- accomparatinguished mentle or dilding Al- accomparatinguished mentle or dilding Al- accomparatinguished dilding Al- accomparatin	inners sets is. (\$15,0 distributions of the control	need to 1000 per a 100	be created? (Multiple technique) dditional legal easement protection = no deduct at "full 40" or governme for full credit.) Must exceed 75 acres  your land. a 3 bids.) casements. is betterf ee)	iddless or can iddless or can iddless or can iddless or can iddless needed iddless idd	sensituure las Acres protect  cetion > 30%  50+ acres = s  10,000  per acre \$0  75  from below	ad splits requested. SO fee for seed. SO fee for seed. SO fee for seed. SO fee for seed. SO fee for seed to se	Farming	nmental Benemi to be paid to to be paid to to (B) your to n Value Ratings re protecting receive if acce	for the easen sal price /scr gg = (A) + (B+ with an ease pted. (F)=() St. Wendel	e (C)	
11,765 10,000 10,000 10,000 52,000 50 5.0 Conservation 7:5 \$150,000	= sub-total of Em  =(.35+ %)x sbow 100%  10,000 \$1,000 \$1,000 \$0 10,00  a Value Ratings = 25 \$75,000  must not exceed  Assessors Townsl	1 1 50 SENVIRONMENT. Deductions (if any 94% 50% 75 Senvironmental Beneral Calculation 10,000 20,0 Environmental Beneral Servironmental Beneral Calculation 50 537,500	5 /acre Admin AL BENEFITS 1  3) for Not Extin Percent of land Percent of land Percent of load Acres of protect and Example = TOTAL EN  5 per acre you Extra Sia adm = YOUR CON effin Poins / You = Total acres = Total scrss = Tot	Boundaries of anticlegal cases for for multiple POINTS  squishing all But in the easement of the cases and per horizontal salotments to extend land per horizontal salotments to extend land per horizontal salotments to be said in fee for bids as SERVATION sur bid per acce in per acce; and in the salotment is self-the salotment of the right in the right in the salotment of the right in the salot	ment docu- casement dilding Al- accomparatinguished ment docu- casement dilding Al- accomparatinguished mentle or dilding Al- accomparatinguished mentle or dilding Al- accomparatinguished mentle or dilding Al- accomparatinguished dilding Al- accomparatin	inners sets is. (\$15,0 distributions of the control	need to 1000 per a 100	be created? (Multiple technique) dditional legal easement protection = no deduct at "full 40" or governme for full credit.) Must exceed 75 acres  your land. a 3 bids.) casements. is betterf ee)	inidders or cust sets needed isons) at lot. (Prote for 100%. 1s	sensituure las Acres protect  cetion > 30%  50+ acres = s  10,000  per acre \$0  75  from below	elow.  (A) = Your  (B) = \$ per  (C) Add thi  (D) = Your  (E) = Total \$	Farming	nmental Benemi to be paid to to be paid to to (B) your to n Value Ratings re protecting receive if acce	for the cases sal price /scs 8 = (A) + (B+ with an case pted. (F)=()	ment.	
11,765 10,000 10,000 10,000 10,000 52,000 530 5.0 Conservation 75 \$150,000 aximum Bids 1 2013	= sub-total of Em=(.35+ %)x above 100% 10,000 \$1,000 \$1,000 \$1,000 \$0 Value Ratings = 175 \$75,000  must not exceed Assessor Townsl	Deductions (if are 94% 50% 50% 75 50% 75 50% 50% 50% 50% 50% 50% 50% 50% 50% 50	5 /acre Admin AL BENEFITS I  2) for Not Extin Percent of Isad	Boundaries of sarate legal cases fee for multiple POINTS  Legalishing all But against a legalishing all But a	indvidual ment docu- casement iliding Al-	sument sets to the control of the co	(100% to 000 per a compared to 000 per a compared to 100% to 1	be created? (Multiple technique) dditional legal easement protection = no deduct at "full 40" or governme for full credit.) Must exceed 75 acres  your land. a 3 bids.) casements. is betterf ee)	inidders or cust sets needed steel sets needed sites at let. (Prote for 100%. 14  Hand calculus 5  S  of ATAMV  Albany  \$3,699	sens/future las /acres protect /acres protect /acres protect /acres = n /acre	nd splits request seed. 30 fee for the seed of the seed of the seed of 130% closes of 130% closes. (A) = Your (B) = \$ per for the seed of 130% closes of 130	rotal Environment of the first or the first	namental Benerati ben	for the easensial price /acm 8 = (A) + (B+ with an ease pted. (F)=() St. Wendel \$3,769	mers. B x E)  Wakefield \$4,466	
11,765 10,000 10,000 10,000 52,000 50 50 Conservation 75 \$150,000 axximum Bids at 2013 500 Total En 1,000 Environa	= sub-total of Ens- =(.35+ %)x above 100%  10,000 \$1,000 \$1,000 \$1,000 \$75,000  was Value Ratings =   \$75,000  must not exceed Assessors Townsh was rounnered Benefit Point mental Benefit Point	Deductions (if any 94% 50% 75 75 75 75 75 75 75 75 75 75 75 75 75	5 /nore Admin Al. BENEFITS 1  2) for Not Estin Percent of Isnd	Boundaries of anate legal cases fee for multiple POINTS  guishing all Bu in the assemble and all the second all	indvidual ment docu- ment docu- casement iliding Al itorraparate induing Al it	unners sets sets sets sets sets sets sets s	(100%) (1	be created? (Multiple technique) dditional legal easement protection = no deduct at "full 40" or governme for full credit.) Must exceed 75 acres  your land. a 3 bids.) casements. is betterf ee)	inidders or cust sets needed isons) at lot. (Prote for 100%. 1st S S S S S S S S S S S S S S S S S S S	sees/future las /acres protect /acres protect /acres protect /acres protect /acres = n /	ad splits request	Farming \$3,409	numental Benerial Benerial Benerial Benerial Benerial to be paid 1 to (B) your total to Value Rating and Value Rating are protecting to ecceive if access \$4,026	for the easensal price /acm  8 = (A) + (B+ with an ease pted. (F)=()  St. Wendel \$3,769	mers. B x E)  Wakefield \$4,466	
11,765 10,000 10,000 10,000 52,000 50 Conservation 75 \$150,000 aximum Bids t	= sub-total of Em=(.35+ %)x above 100% 10,000 \$1,000 \$1,000 \$1,000 \$0 Value Ratings = 175 \$75,000  must not exceed Assessor Townsl	Deductions (if any 94% 50% 75 75 75 75 75 75 75 75 75 75 75 75 75	5 /nore Admin Al. BENEFITS 1  2) for Not Estin Percent of Isnd	Boundaries of anate legal cases fee for multiple POINTS  guishing all Bu in the assemble and all the second all	indvidual ment docu- ment docu- casement iliding Al itorraparate induing Al it	unners sets sets sets sets sets sets sets s	(100%) (1	be created? (Multiple technique) dditional legal easement protection = no deduct at "full 40" or governme for full credit.) Must exceed 75 acres  your land. a 3 bids.) casements. is betterf ee)	inidders or cust sets needed steel sets needed sites at let. (Prote for 100%. 14  Hand calculus 5  S  of ATAMV  Albany  \$3,699	sees/future las /acres protect /acres protect /acres protect /acres protect /acres = n /	nd splits request seed. 30 fee for the seed of the seed of the seed of 130% closes of 130% closes. (A) = Your (B) = \$ per for the seed of 130% closes of 130	rotal Environment of the first or the first	namental Benerati ben	for the easensial price /acm 8 = (A) + (B+ with an ease pted. (F)=() St. Wendel \$3,769	mers. B x E)  Wakefield \$4,466	
11,765 10,000 10,000 10,000 \$2,000 \$3,000 \$5,000 Conservation \$75 \$150,000 aximum Bids s 2013 500 Total En 1,000 Environm 3,000 Environm	= sub-total of Ens- =(.35+ %)x above 100%  10,000 \$1,000 \$1,000 \$1,000 \$75,000  was Value Ratings =   \$75,000  must not exceed Assessors Townsh was rounnered Benefit Point mental Benefit Point	Deductions (if any 94% 50% 75 75 75 75 75 75 75 75 75 75 75 75 75	5 /acre Admin AL BENEFITS 1  2) for Not Extin Percent of land Percent of land Percent of load Acres of protect  and Example  and Example  TOTAL EN  \$ per acre you Extra \$/ac adm  YOUR COD  for Points //yo  Total \$5 you  Value (ATAM')  to participate 20% of ATAM') 30% of ATAM' 30% of ATAM' 30% of ATAM' 30% of ATAM' 30% of ATAM') 30% of ATAM' 30% of ATAM' 30% of ATAM' 30% of ATAM') 30% of ATAM'	Boundaries of anticle legal cases for some legal cases for legal case	indvidual ment docu- cessement diding Al- library and plant of plant mesite or AL-BENE for the ca mag with an mag	uners sets sets (\$15,0)  Botments sets (\$15,0)  Botments sets (\$15,0)  Botments (\$15	(100% (100%) (10	be created? (Multiple technique) dditional legal easement protection = no deduct at "full 40" or governme for full credit.) Must exceed 75 acres  your land. a 3 bids.) casements. is betterf ee)	inidders or cust sets needed isons) at lot. (Prote for 100%. 1st S S S S S S S S S S S S S S S S S S S	10,000   1	ad splits request	Farming \$3,409	numental Benerial Benerial Benerial Benerial Benerial to be paid 1 to (B) your total to Value Rating and Value Rating are protecting to ecceive if access \$4,026	for the easensal price /acm  8 = (A) + (B+ with an ease pted. (F)=()  St. Wendel \$3,769	mers. B x E)  Wakefield \$4,466	
11,765 10,000 10,000 10,000 10,000 10,000 52,000 53,000 50 5,00 Conservation 75 \$150,000 axximum Bids in 2013 500 Total En 17 500 Total En 17 5,000 Environm 5,000 Environm	= sub-total of Em-  = (.35+ %)x above 100%  10,000 \$1,000 \$1,000 \$1,000 \$2 value Ratings =   \$575,000  must not exceed Assessors Towns Assessors Towns email Benefit Point mental Benefit Point	I 1 50 ENVERONMENT. Deductions (if are 94% 50% 75 5	5 /acre Admin Al. BENEFITS 1  3) for Not Extin Percent of land Percent of land Percent of load Acres of protect  and Example  - TOTAL EN  5 per acre you Extin S/ac adm  - YOUR CON- Effer Foires / Yo  - Total SS you  Value (ATAM)  in to participate 20% of ATAMV  40% of ATAMV	Boundaries of same legal cases for for multiple POINTS  againshing all But in the easement of the same labourents to ested land per house to be same labourents to ested land per house labourents labourent	indvidual ment docu- ment docu- cascineria aliding Al comparent stringsinle mesite or  AL BENE for the ea exceeding m what plus extin ghts extin ighted for	unent sets is. (\$15,0 to the control of the control	(100% of higher things	be created? (Multiple technique) dditional legal easement protection = no deduct at "full 40" or governme for full credit.) Must exceed 75 acres  your land. a 3 bids.) casements. is betterf ee)	is sets needed is sets needed is sets needed is sets needed is set lot. (Prote for 100%. It is of ATAMV Albany \$3,699 \$740 \$1,110		ad splits requested. 50 fee f  ed. 50 fee f  do 50 fee f  sec. 50 fee f  less no dedaces of 130%  (A) =Your  (B) = \$ per  (C) Add th  (D) = Your  (E) = Total 1  54,5366  \$907  \$1,561	Total Environment of the first or the first	nmental Beneral Denember to be paid to (B) year to to value Ratings re protecting ecolive if acces \$4,026 \$4,026 \$1,208	for the easenstal price /acr tal price /acr #E = (A) + (B+ with an ease- pted. (F)=() \$3,769 \$754 \$1,131	Wakefield \$4,466	
11,765 10,000 10,000 10,000 10,000 10,000 52,000 530 500 Conservation 75 \$150,000 axdmum Blds st 2013 500 Total Environm 1,000 Environm 5,000 Environm 10,000 Environm	= sub-total of Em =(.35+ %i)x above 10,0% 10,0% \$1,000 \$1,000 \$1,000 \$1,000 \$2,000 \$3,000 \$4,000 \$5,000  Wake Ratings = 1 75 \$75,000  must not exceed Assessor Townsh woronal Enefit Point woronal Enefit Point worsh Benefit Point	Deductions (if are 94% 50% 50% 75 50%	5 /acre Admin AL BENEFITS I  3) for Not Extin Percent of Isad	Boundaries of sarate legal cases fee for multiple POINTS  Legalishing all Be in the easement of the cases and allotments to ested land per hos to be said in the fee for his in fee for hi	indvidual ment doct ciscomen  aliding Al aliding Al aliding Al alidenessis or compare  compar	unent sets sets sets sets sets sets sets	(100% to 1000 per at 1000 per	be created? (Multiple tedditional legal easement dditional legal easement protection — no deduct s for full credit.) Must exceed 75 scres  your land.  2 bids.) casements. is better!  be)  easement or 2) the % omesites)	iddes or cut sets needed ions) at lot. (Prote for 100% 14  Fland calculu  Albany \$3,699 \$740 \$1,110 \$1,480	seasyTuture last	ad splits repet and spl	fortal Envisor acre you was a admin fee to Conservation Vancyou out of the first expension	numerical Beneral Beneral Beneral Beneral Beneral Roboto By your total Ratings re-protecting vectories if acceptable St. Joseph \$4,026 \$1,610 \$2,013	for the easenstal price /acr tal price /acr #E = (A) + (B+ with an ease- pted. (F)=() \$3,769 \$754 \$1,131 \$1,508	Wakefield \$4,466 \$1,786	
11,765 10,000 10,000 10,000 10,000 52,000 50 00 50 Conservation 75 \$150,000 aximum Bids i 2013 500 Total En 1,000 Environa 3,000 Environa 5,000 Environa 15,000 Environa 15,000 Environa	= sub-total of Em =(.35+ %)x above 100% 10,000 \$1,000 \$1,000 \$1,000 \$1,000 \$5,000 \$75,000  while Ratings = 25 \$75,000  must not exceed Assessors Townsl revironmental Benefit Point mental Benefit Point	Deductions (if any 94% 50% 75	5 /nore Admin AL BENEFITS 1  2) for Not Extin Percent of Isnd	Boundaries of anate legal cases fee for multiple POINTS  guishing all Bu in the essense allowers to exted land per house to tend land per house to tend land per house to tend land per house legal to the padd and the property of the proper	indvidual ment doct essement compare compare mesite or compare mes	unners sets sets sets sets sets sets sets s	(100% to 1000 per a continue to 1000 per a co	be created? (Multiple tedditional legal easement dditional legal easement protection — no deduct s for full credit.) Must exceed 75 scres  your land.  2 bids.) casements. is better!  be)  easement or 2) the % omesites)	sidders or cust sets needed stens needed ste	10,000   1	ad splits request seed. 30 fee for the seed of the see	Farming \$3,409 \$1,023 \$1,705 \$1,705	numerical Beneral Beneral Beneral Beneral Beneral Roboto By your total Ratings re-protecting vectories if acceptable St. Joseph \$4,026 \$1,610 \$2,013	for the easen sal price /acr 86 = (A) + (B+ (B+ (B+ (B+ (B+ (B+ (B+ (B+ (B+ (	Wakefield \$4,466 \$1,340 \$1,786 \$2,233	

# **Environment and Natural Resources Trust Fund** M.L. 2016 Project Budget

**Project Title:** Conservation Easements in Avon Hills – Phase III **Legal Citation:** M.L. 2016, Chp. 186, Sec. 2, Subd. 09c

Project Manager: John Geissler **Organization:** Saint John's University **M.L. 2016 ENRTF Appropriation:** \$ 1,300,000

Project Length and Completion Date: 3 Years, June 30, 2019

Date of Report: August 5, 2019



ENVIRONMENT AND NATURAL RESOURCES TRUST	Activity 1		Activity 1	Activity 2		Activity 2	TOTAL	TOTAL
FUND BUDGET	Budget	Amount Spent	Balance	Budget	Amount Spent	Balance	BUDGET	BALANCE
BUDGET ITEM	Buagot	Amount opone	Balanco		nmunity Ed and		505021	D/ (L/ (I TO L
BODOLI II LIII				Avon rims con		outi cacii		
Personnel (Wages and Benefits) - SJU	\$5,500	\$5,500	\$0	\$12,000	\$12,000	\$0	\$17,500	\$0
John Geissler- Project Manager & Forester,\$5,500 (71%	\$3,300	ψ3,300	ΨΟ	\$12,000	\$12,000	Ψ0	\$17,500	ΨΟ
salary, 29% benefits), 1.5% FTE.								
Jenny Kutter, Arboretum Office Coord.,\$4,000 (71% salary, 29% benefits)10% FTE:								
Kyle Rauch, Arboretum Educ. Staff, \$5,000 (71% salary, 29% benefits) 10% FTE								
Sarah Gainey, Arboretum Educ. Staff, \$1,000 (71% salary, 29% benefits), 2% FTE:								
TBD, Arboretum Educ Staff, \$2,000 (71% salary, 29% benefits) 6% FTE								
Jeremy Scegura, SJU Accountant, \$2,000 (71% salary, 29% benefits) 2% FTE								
Professional/Technical/Service Contracts - SJU	\$17,000	\$13,000	\$4,000	\$2,000	\$1,547	\$453	\$19,000	\$4,453
Conference speakers: speaker fees and honoraria for	,	, , , , , , , , , , , , , , , , , , , ,		\$2,000		\$453	•	,
landowner educational conferences and workshops.				. ,				
TBD-Nat. Resource Professionals: preparing Forest	\$4,000		\$4,000					
Stewardship Plans for lands acceptable for easements. Plan								
costs not to exceed \$9/acre.								
Professional Services subcontract from to Stearns County	\$13,000	\$13,000	\$0					
SWCD for general outreach, personal landowner contacts, site								
evaluation and mapping, scoring using MMAPLE, assisting with								
the bidding process, and assisting with the bid ranking.								
Equipment/Teele/Supplies S.III	<b>60</b>			\$44,000	\$7,905	\$6,095	\$14,000	¢c 005
Equipment/Tools/Supplies - SJU	\$0			\$14,000 \$14,000			\$14,000	\$6,095
Promotion of easements, conferences, & workshops				\$14,000	\$7,905	\$6,095		
(newspaper ads, etc.), printing conference brochures and materials, participant supplies (folders, printed info, etc.).								
Professional/Technical/Service Contracts-SJU to MLT	\$1,249,500		\$179,213	\$0			\$1,249,500	\$179,213
Easement Acquisition: Includes purchase price of conservation	\$1,243,300	\$998,810	Ψ173,213	ΨΟ			ψ1,243,300	ψ17 <i>3</i> ,213
easements to protect about 500 acres of land through	ψ1,113,000	ψ990,010						
permanent conservation easements held by the Minnesota								
Land Trust. Includes title review and closing costs of \$30,000								
@\$3,000 each, and mapping costs of \$10,000 @\$1,000 each								
for 3-10 easements. MMAPLE will be used to rank the								
proposed parcels.								
Personnel (Wages and Benefits) - MLT: Staff expenses	\$90,000	\$35,280						
including salaries plus eligible benefits and related costs for	, , , , , , , , ,	,						
approximately 33% FTE for each of the 3 years as follows:								
Conservation directors or other land protection staff								
(approximately 23% FTE/yr), legal staff and other support staff								
(approximately 10% FTE/yr)								
Professional Services for Acquisition: Includes appraisal costs	\$44,000	\$33,697						
of \$40,000 @\$5,000 each, habitat management plans @								
<u>\$6,000 each</u> , and \$4,000 for surveys @\$4,000 each for 3-10								
easements.	<b>.</b>							
Travel expenses in Minnesota - MLT: Mileage and related	\$2,500	\$2,500						
travel expenses in Minnesota. Estimated at 4,800 miles at the								
current IRS rate (\$0.545 per mile).	<b>A4 070 000</b>	A4 655 TC-	A400 010	455.55	464 455	<b>A.S. W.</b> (5)	A4 865 555	A400 T0:
COLUMN TOTAL	\$1,272,000	\$1,088,787	\$183,213	\$28,000	\$21,452	\$6,548	\$1,300,000	\$189,761

# Environment and Natural Resources Trust Fund M.L. 2016 Acquisition List

**FINAL** 

**Project Title:** Conservation Easements in Avon Hills – Phase III

**Legal Citation:** M.L. 2016, Chp. 186, Sec. 2, Subd. 09c

Project Manager: John Geissler

**Organization:** Saint John's Outdoor U, Saint John's University

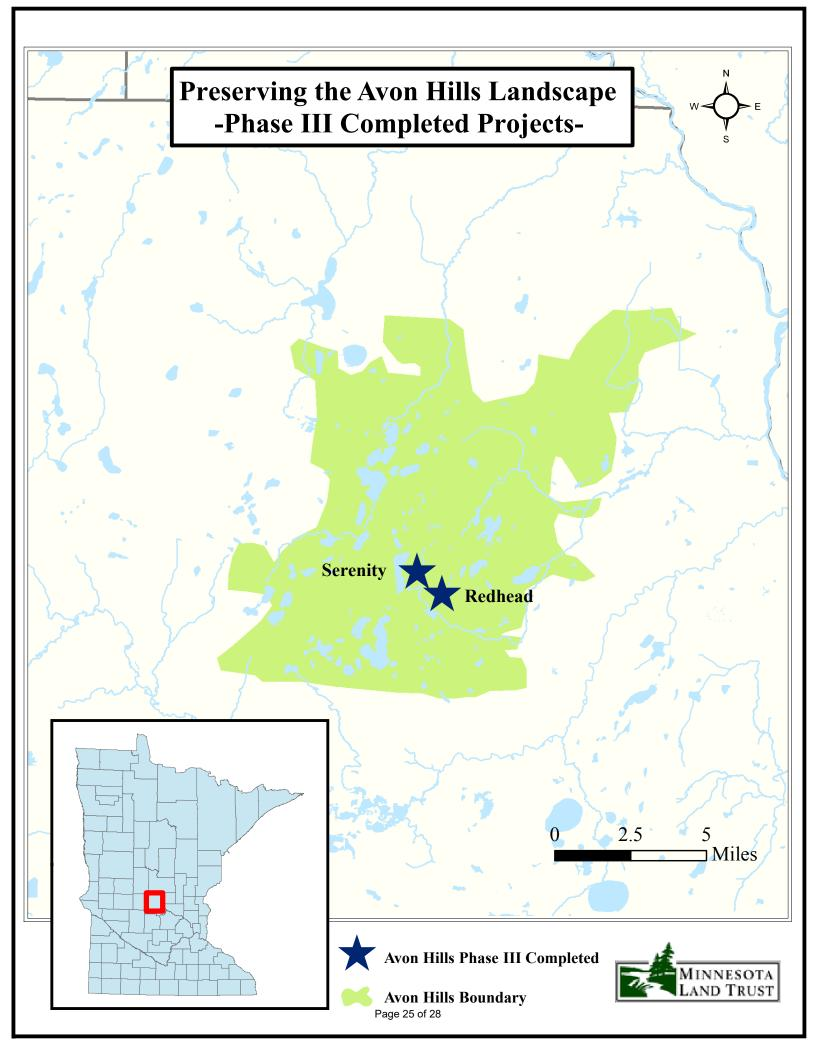
**M.L. 2016 ENRTF Appropriation:** \$ 1,300,000

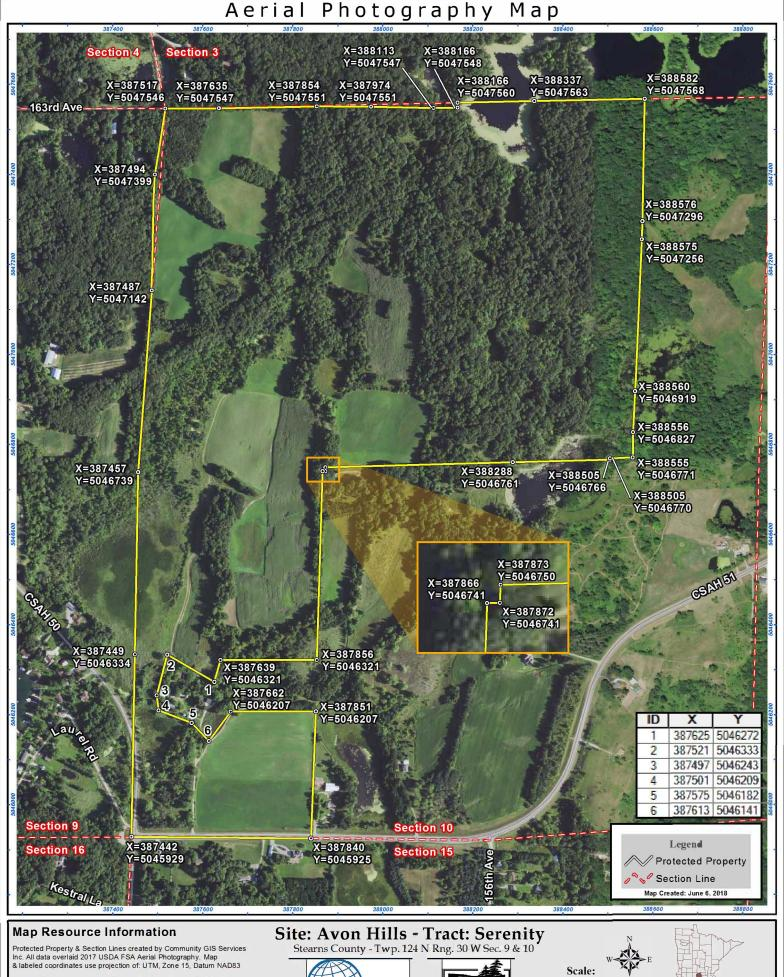
Project Length and Completion Date: 3 Years, June 30, 2019

Date of Report: July 30, 2019

#	Acquisition or Restoration Parcel Name	Geographic Coordinates Format: [Deg.]° [Min.]'         [Sec.]" [Hemis.]		Estimated	Estimated Annual PILT Liabilities	Site Significance	Activity Description	# of Acres	# of Shoreline Miles	Type of Landowner	Proposed Fee Title or Easement Holder (if applicable)	Status
1	Code = Serenity	94*26'14"	45*34'6"	\$369,600	\$ -	, , , , ,	Conservation Easement Acquisition	286				Bid ranked #1 in value and bid accepted. Easement acquired on 9/28/18.
2	Code = Redhead	94*25'14"	45*33'20"	\$624,352	\$ -	Adjacent to existing perpetual easement. 4 building	Conservation Easement Acquisition	191				Bid ranked #2 in value and bid accepted. Easement acquired on 3/7/19.

NOTES: Because of the inherent bidding nature of the MMAPLE process, it is not possible to list the potential sites until they have been bid. Once they are bid, this form will be updated and submitted to LCCMR before easements are implemented.





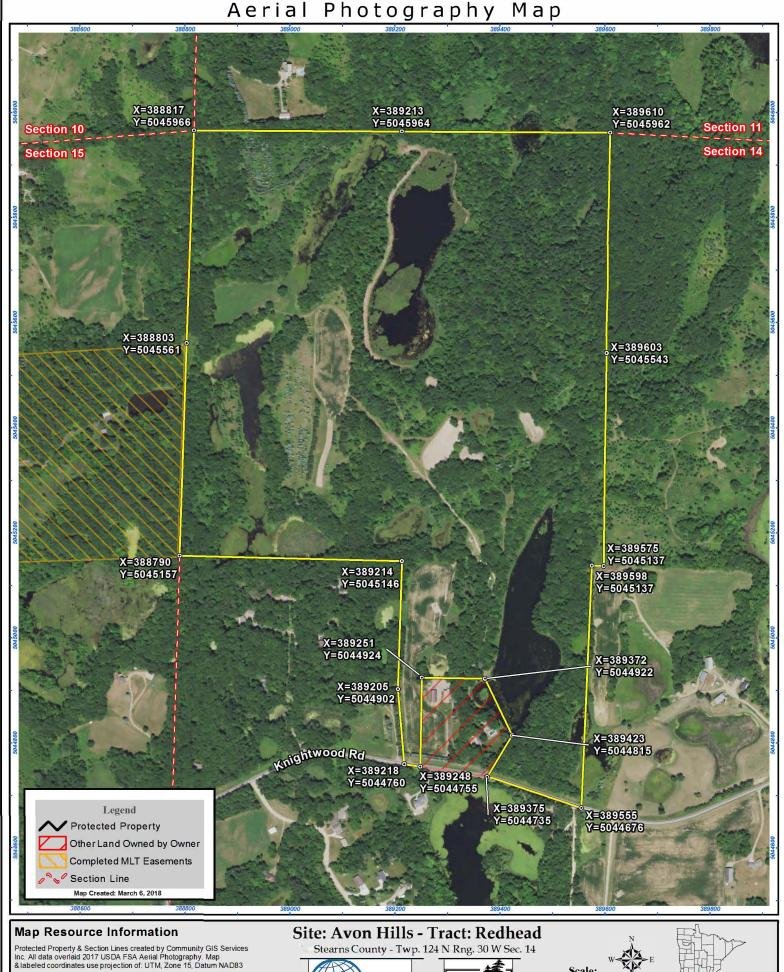
Users of this map agree and acknowledge that Community GIS Services Inc. and the Minnesota Land Trust cannot be held liable for accuracy of GIS material provided. GIS materials should not be relied upon to establish legal title, boundary lines, or locations of improvements.











Users of this map agree and acknowledge that Community GIS Services Inc. and the Minnesota Land Trust cannot be held liable for accuracy of GIS material provided. GIS materials should not be relied upon to establish leg







1,200

#### **Minnesota Land Trust Completed Projects**

Preserving the Avon Hills Landscape 2016 Phase III

#### **Serenity:**

This 286-acre property is located within Collegeville Township of Stearns County, approximately 2 miles south of Avon, Minnesota. The property consists of 156 acres of forest, 33 acres of wetlands, 12 acres of grasslands, 8 acres of open water, and 77 acres of cultivated land. The the Minnesota Biological Survey has characterized portions of the easement property as sites of outstanding biodiversity significance and moderate biodiversity significance. The property contains approximately 3,671 feet of undeveloped shoreline along several unnamed open wetlands and an unnamed lake (known locally as "Winkel Lake"), a MN DNR-classified Natural Environment Lake approximately 29 acres in size.

The wetlands, riparian, and forested areas on the property are key habitats for a variety of Species in Greatest Conservation Need, such as the short-eared owl, American Bittern, and Blanding's Turtle, as established by the Minnesota Department of Natural Resources ("DNR") in *Tomorrow's Habitat for the Wild and Rare; An Action Plan for Minnesota Wildlife, Minnesota's Comprehensive Wildlife Conservation Strategy*, 2006.

The easement is adjacent to the 2,900-acre Saint John's Abbey Arboretum, a property of significant importance for the Avon Hills area, which includes 1,800 acres of a MBS Site of Outstanding Biodiversity Significance and has served as a designated state wildlife refuge since 1933. Within 3 miles of the easement there are five (5) other private properties permanently protected with conservation easements held by the Minnesota Land Trust, two (2) federal Waterfowl Production Areas, two (2) Stearns County parks, and one (1) State of Minnesota Scientific and Natural Area.

#### Redhead:

This 191-acre property is located within Collegeville Township of Stearns County, approximately 2 miles south of Avon. The property consists of 120 acres of forest, 23 acres of open water, 17 acres of grasslands, and 16 acres of wetlands, 4 acres of woodlands, and 11 acres of cultivated land. The easement property includes approximately 10,019 feet of undeveloped shoreline along several unnamed open wetlands and an unnamed lake. This unnamed lake of approximately 6 acres in size is classified as a Protected Wetland under the Minnesota Department of Natural Resources ("MN DNR") Public Waters Inventory.

The wetlands, riparian, and forested areas on the property are key habitats for a variety of Species in Greatest Conservation Need, such as the short-eared owl, American Bittern, and Blanding's Turtle, as established by the Minnesota Department of Natural Resources ("DNR") in *Tomorrow's Habitat for the Wild and Rare; An Action Plan for Minnesota Wildlife, Minnesota's Comprehensive Wildlife Conservation Strategy, 2006.* 

This easement acquisition is adjacent to a 34-acre private property also permanently protected with a conservation easement held by the Minnesota Land Trust which was acquired during the first phase of the Avon Hills program in 2009. A half mile to the northwest of the easement is the 2,900-acre Saint John's Abbey Arboretum. Within 3 miles of the easement are six (6) other private properties permanently protected with conservation easements held by the Minnesota Land Trust, two (2) federal Waterfowl Production Areas, two (2) Stearns County parks, and one (1) State of Minnesota Scientific and Natural Area.