

Prepared by

Legislative Coordinating Commission
Subcommittee on Geographic Information Systems

March 2, 1993

I. 1994 Congressional Districts

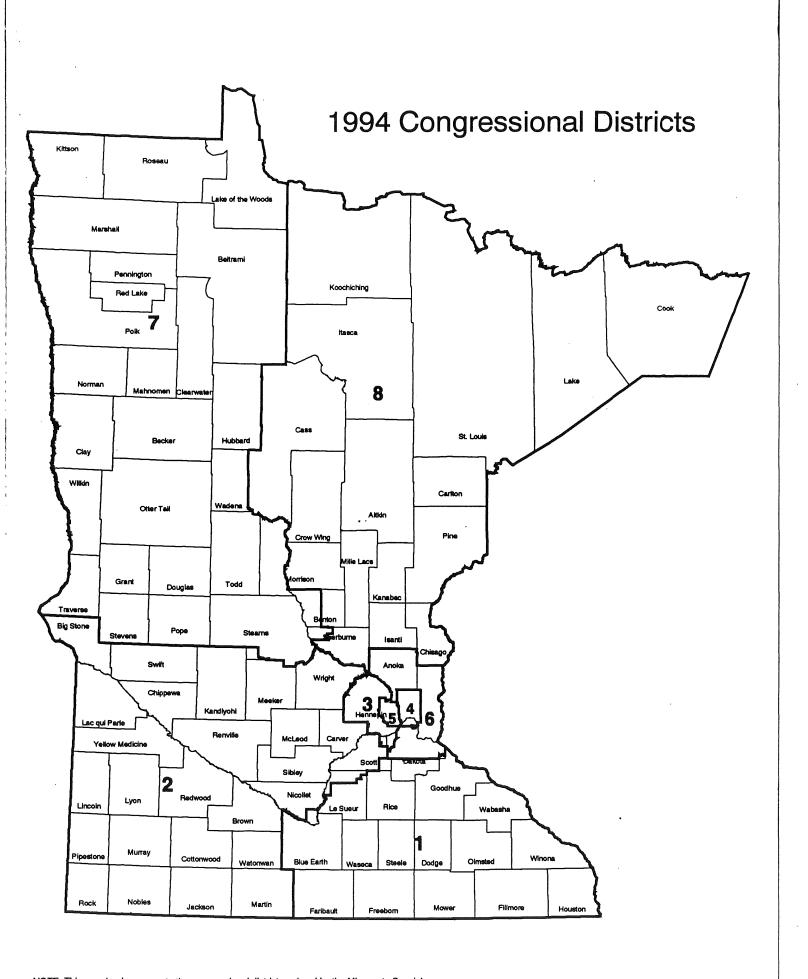
- A. State map
- B. Seven county metro area

II. Cities split by Congressional District

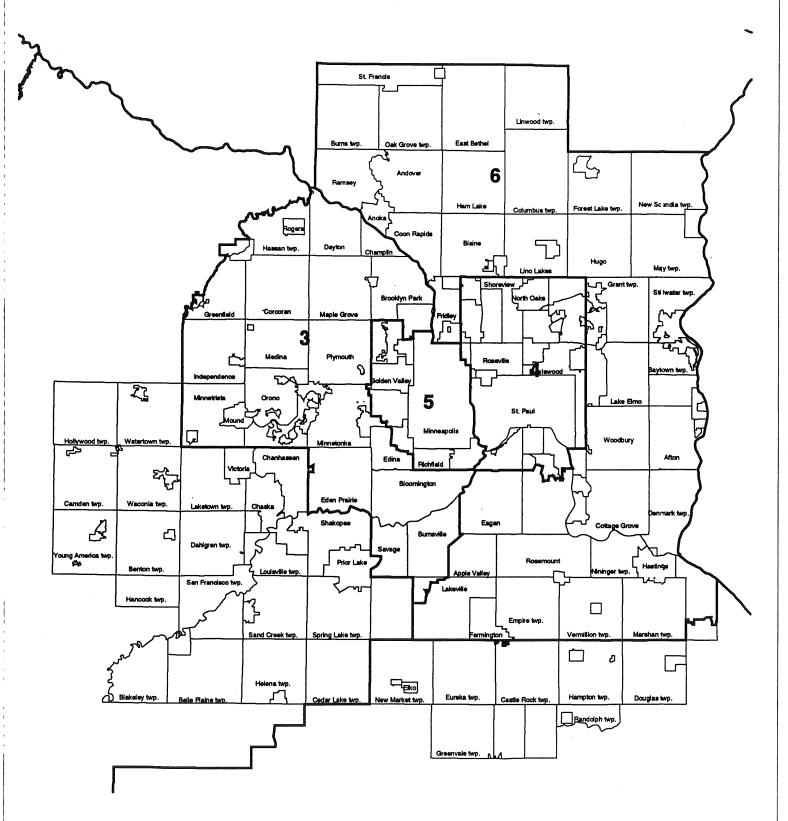
- A. Blaine
- B. Eden Lake twp.
- C. Edina
- D. Inver Grove Heights
- E. Lakeville
- F. Lanesburgh twp.
- G. Motley
- H. Palmer twp.
- I. Ravenna twp.
- J. Spring Lake Park
- K. White Bear Lake

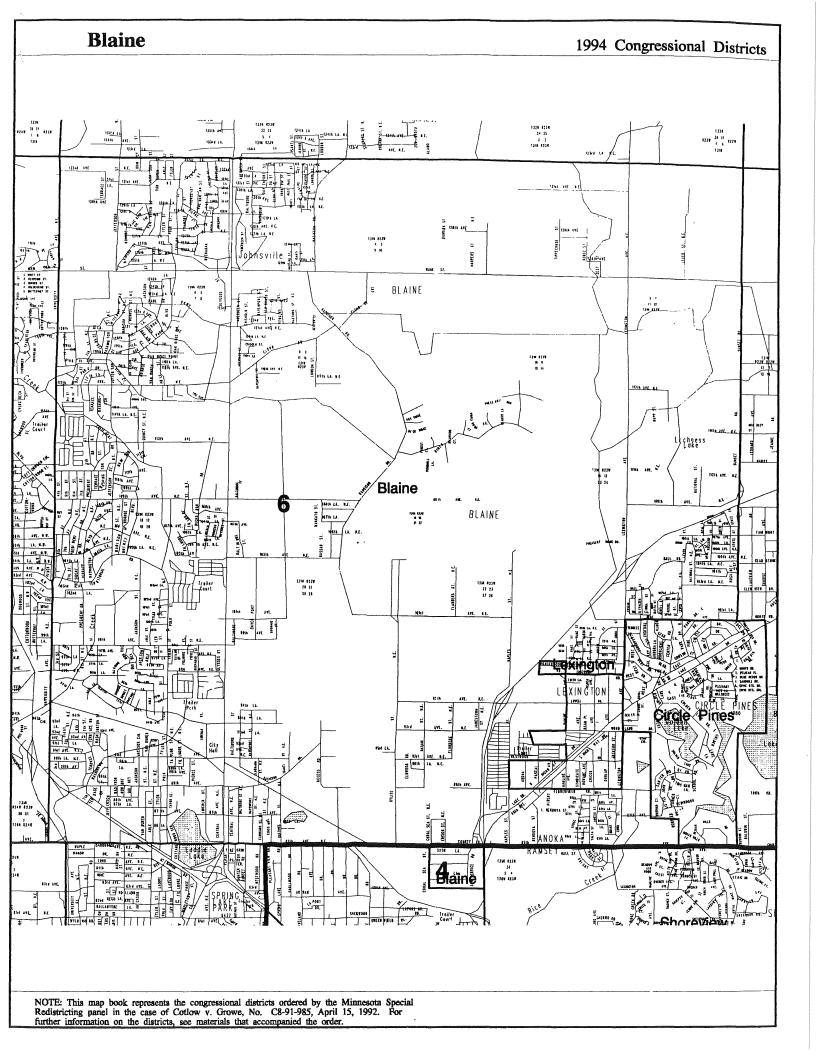
III. Comparison of 1992 and 1994 Congressional Districts

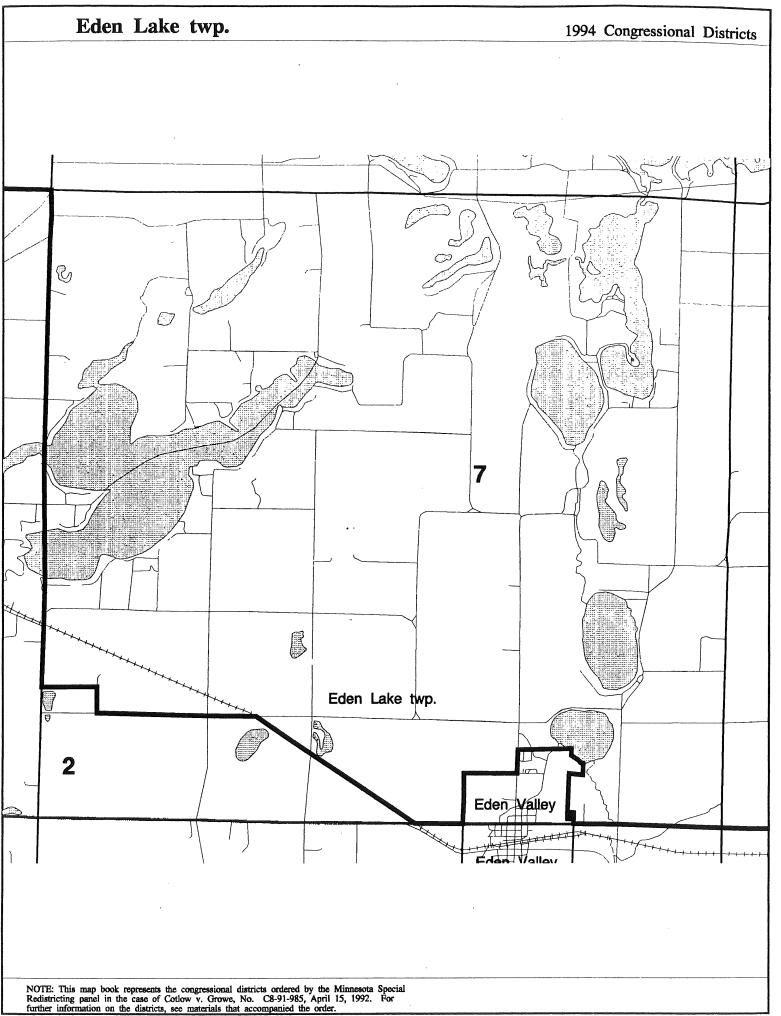
- A. State map
- B. Seven county metro area

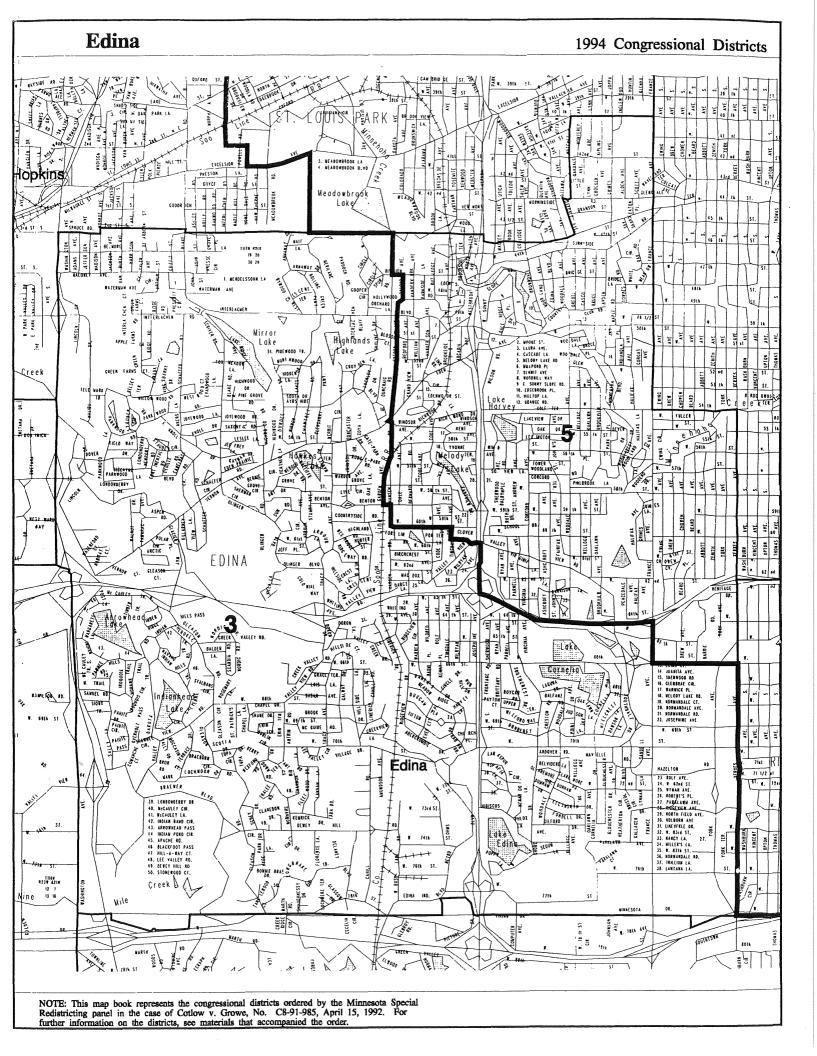


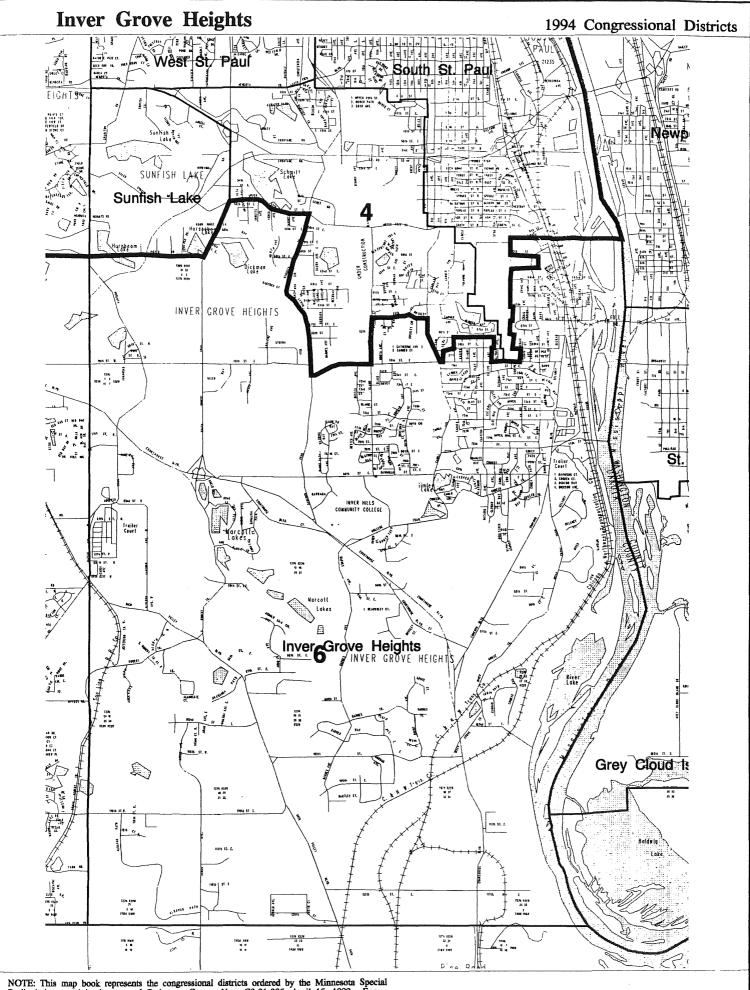
1994 Congressional Districts Twin Cities Metropolitan Area

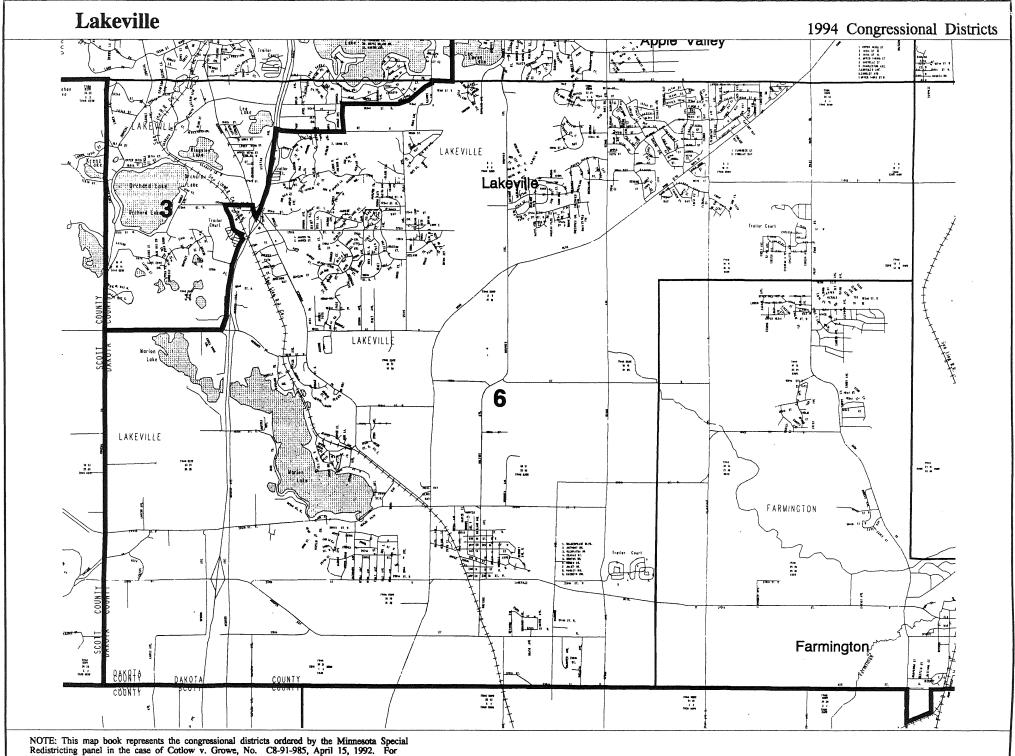


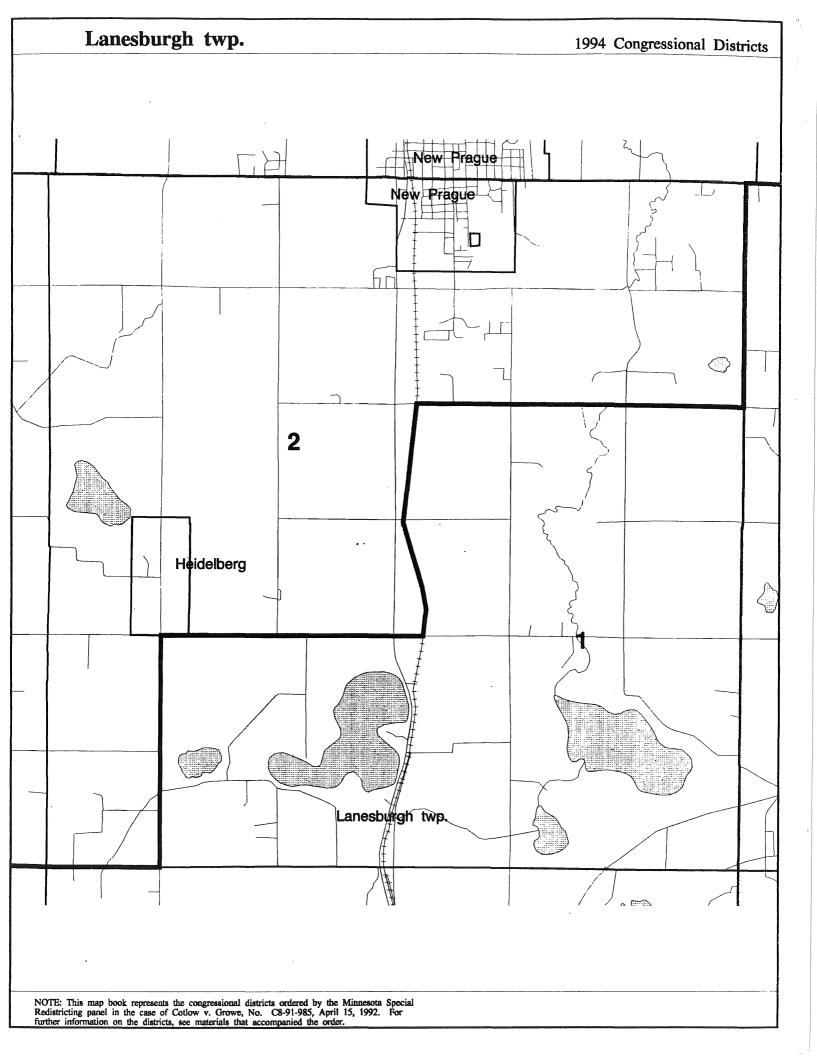




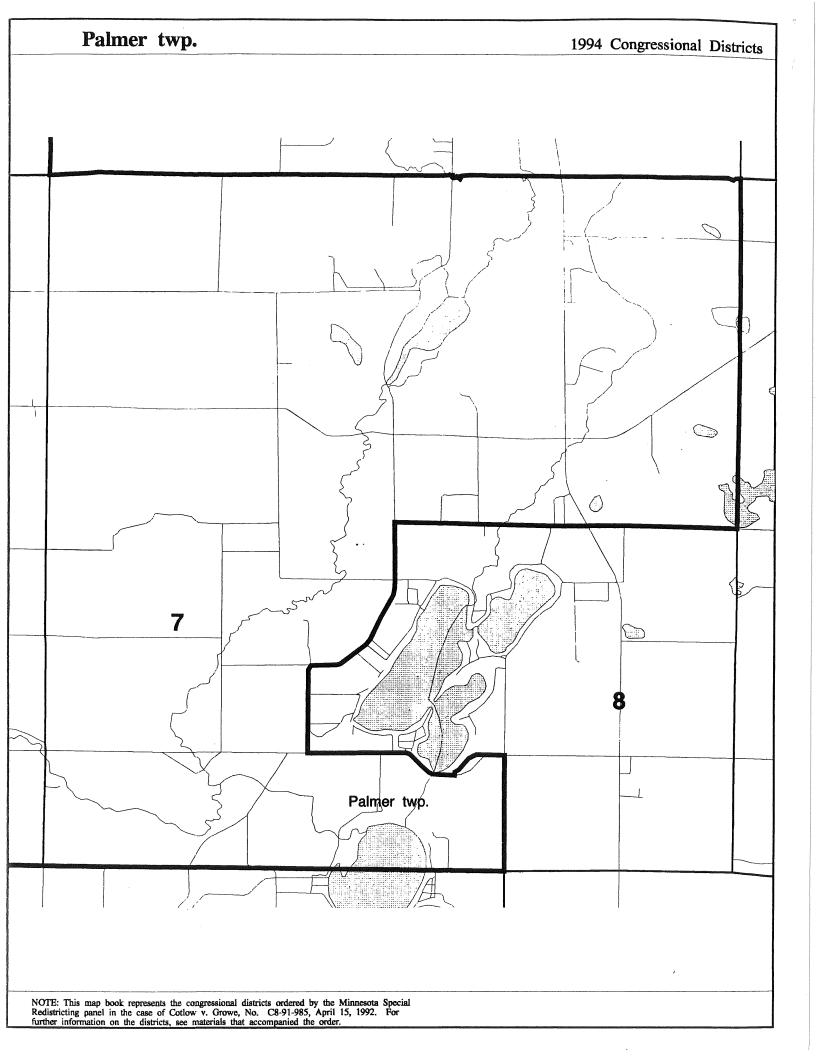


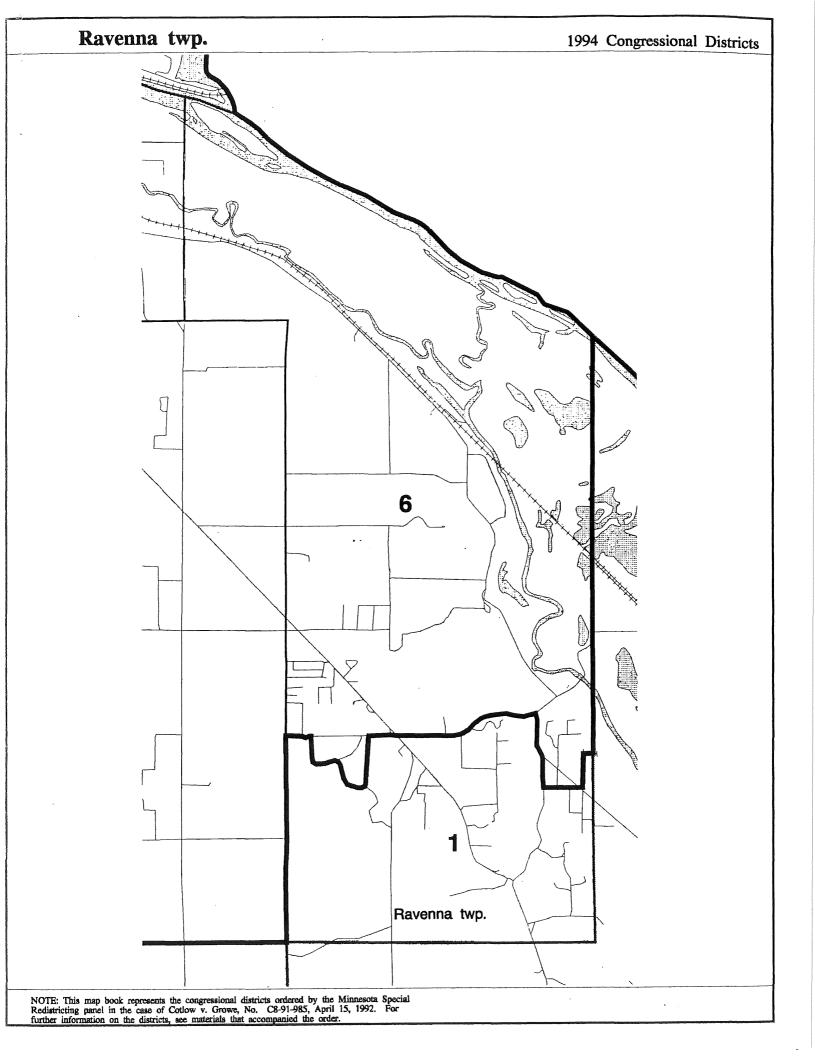


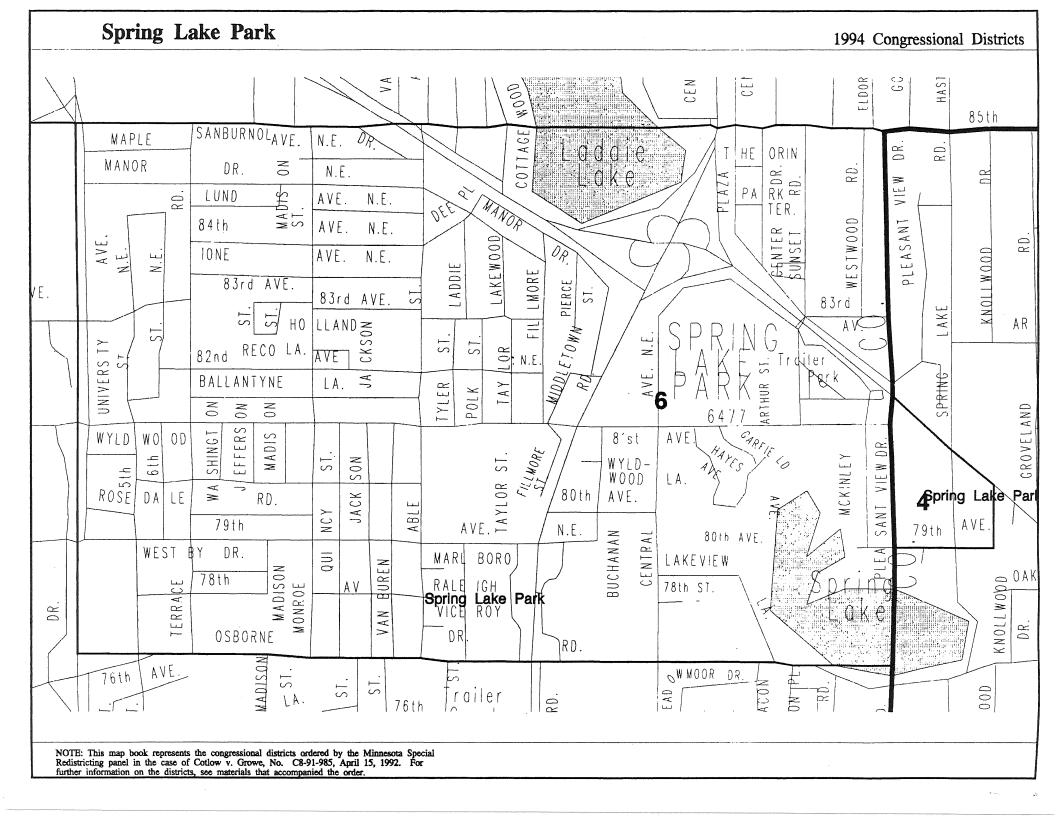


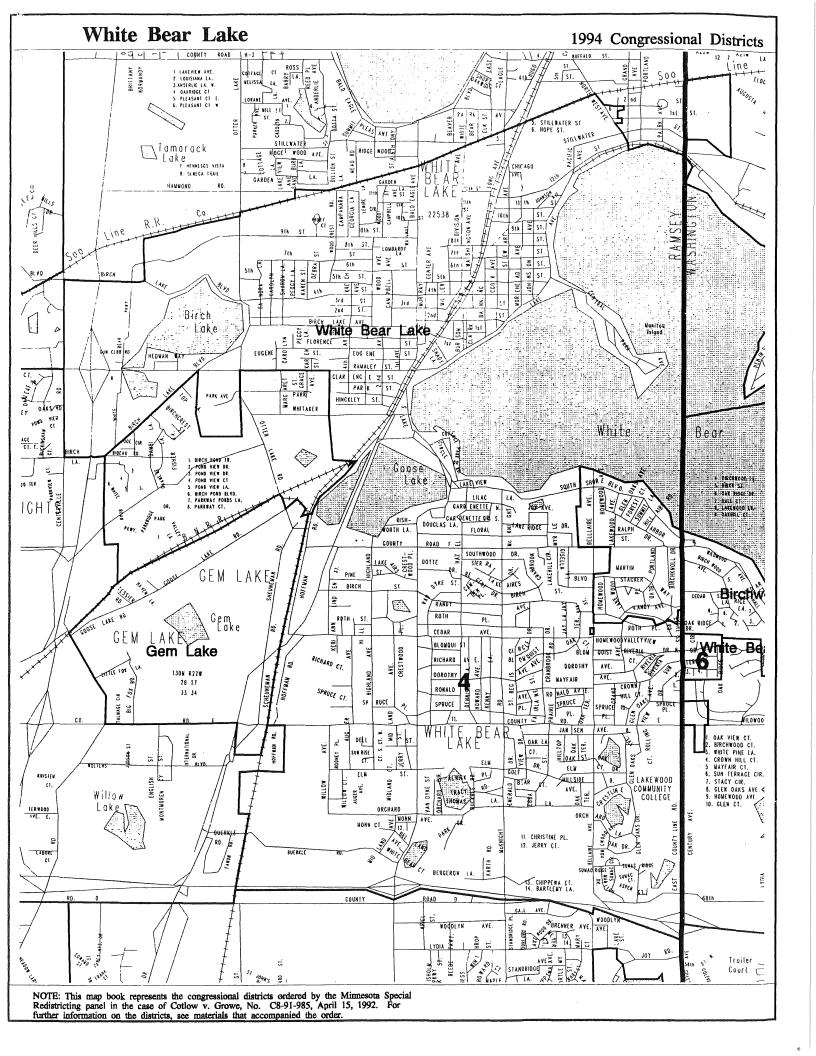


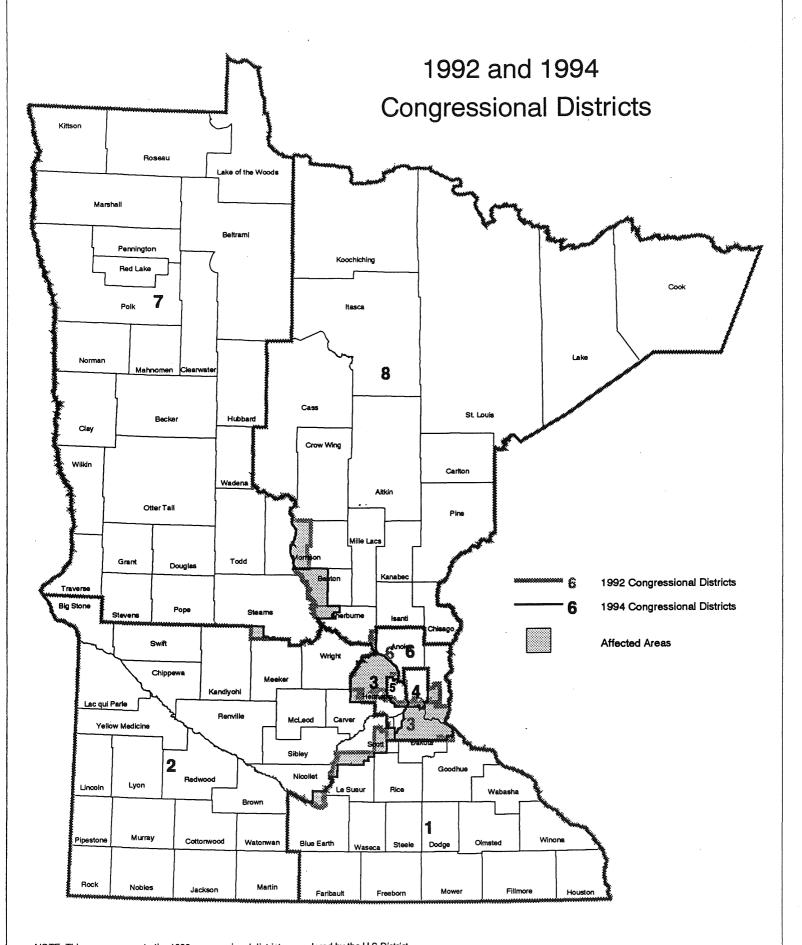






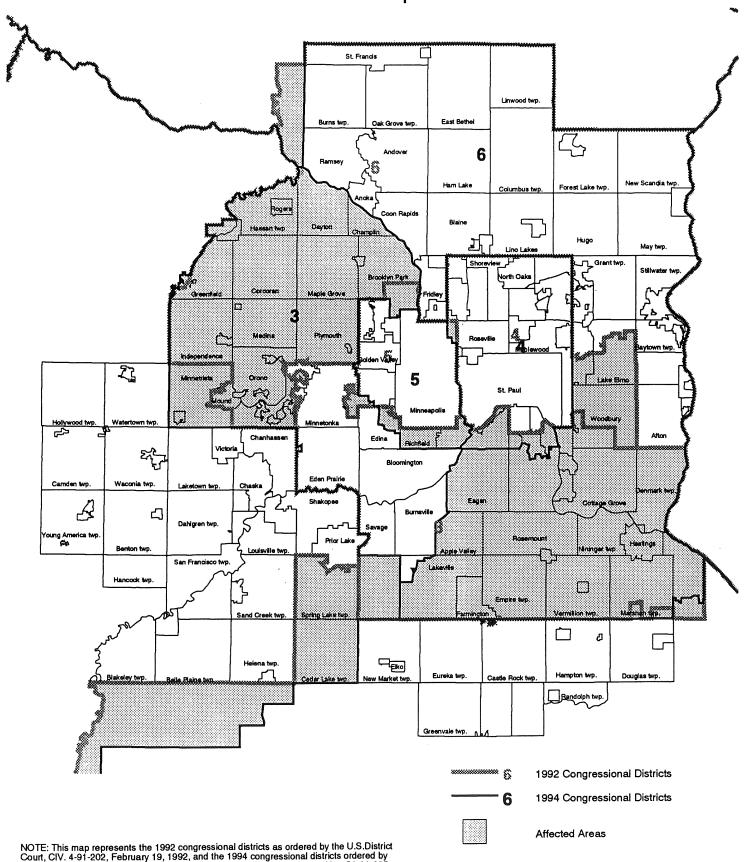






NOTE: This map represents the 1992 congressional districts as ordered by the U.S.District Court, CIV. 4-91-202, February 19, 1992, and the 1994 congressional districts ordered by the Minnesota Special Redistricting panel in the case of Cotlow v. Growe, No. C8-91-985, April 15, 1992. For further information on the districts, see materials that accompanied each order.

1992 and 1994 Congressional Districts Twin Cities Metropolitan Area



NOTE: This map represents the 1992 congressional districts as ordered by the U.S.District Court, CIV. 4-91-202, February 19, 1992, and the 1994 congressional districts ordered by the Minnesota Special Redistricting panel in the case of Cotlow v. Growe, No. C8-91-985, April 15, 1992. For further information on the districts, see materials that accompanied each order.