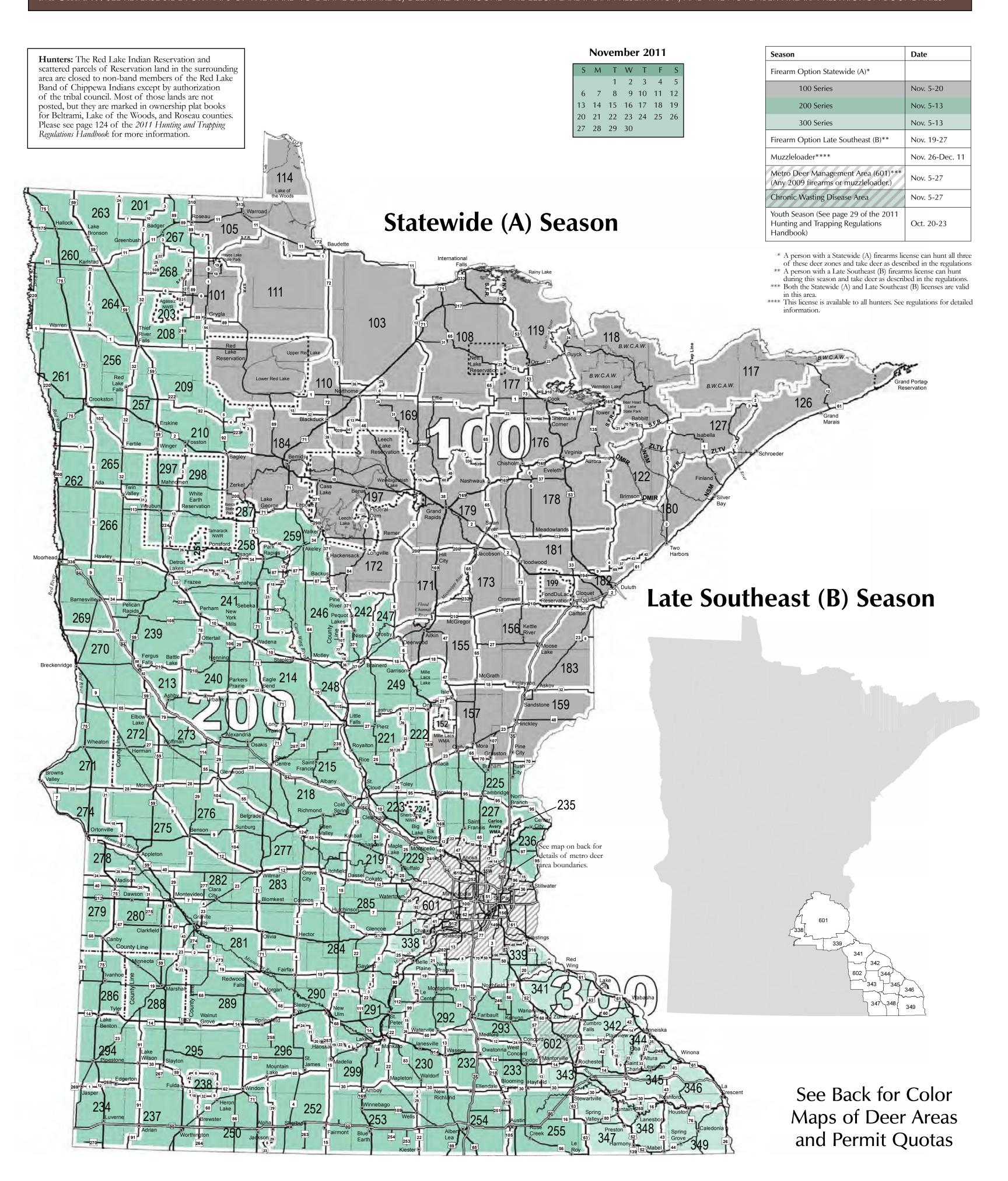
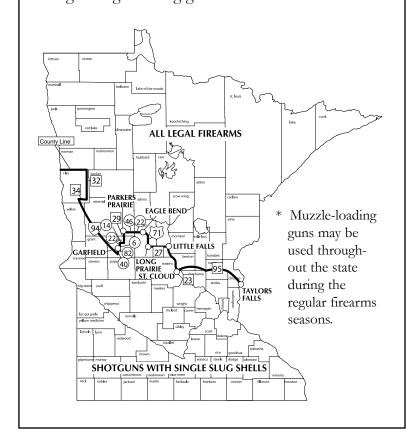
Minnesota 2011 Firearms Deer Season

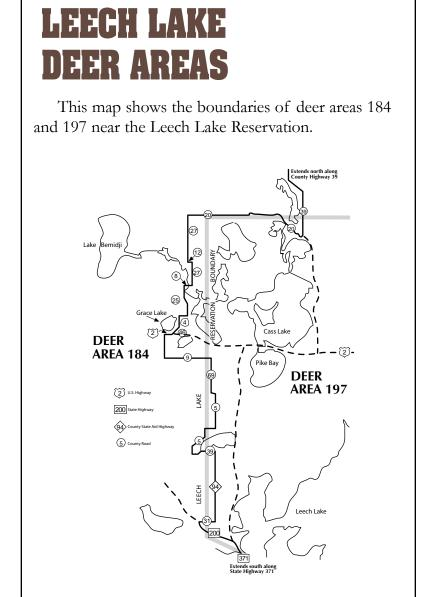
IMPORTANT! SEE REVERSE SIDE FOR MAPS OF THE HARD-TO-DEFINE DEER AREAS, DEER AREAS AROUND THE LEECH LAKE INDIAN RESERVATION, AND THE NOVEMBER FIREARM RESTRICTION BOUNDARIES.



NOVEMBER FIREARMS RESTRICTIONS

In the southern and western portion of the state shown in the map below, the only legal firearms for deer are shotguns using slugs, muzzleloaders*, and handguns legal for big game.





Hunter Choice Deer Areas - There is no drawing for permits. If you hunt in one of these areas, you can take one deer of either sex. Bonus permits are not

Area Number				
110	176	254	269	
117	183	255	270	
118	184	258	271	
127	197	260	272	
152	199	261	273	
155	230	262	292	
169	232	263	297	
171	233	264	298	
172	246	265	344*	
173	247	266	345*	

*Includes both A and B seasons

Lottery Deer Areas - You must apply for one of these permit areas by Sept. 8, 2011. All firearm and muzzleloader hunters must apply. If successful, the permit will be valid during either season, provided you have a valid license for that season.

STATEWIDE (A) FIREARM SEASON LICENSE					
Area Number	Number of Permits	Area Number	Number of Permits	Area Number	Number of Permits
103	1000	274	250	285	900
108	100	275	400	286	200
119	500	276	1200	288	200
234	400	277	2400	289	100
235	75	278	750	290	750
237	200	279	350	291	1,000
238	100	280	400	294	300
250	500	281	750	295	500
251	200	282	50	296	300
252	300	283	250	299	400
253	500	284	200		
Grand Total					15,525

Managed Deer Areas - There is no drawing for permits. If you hunt in one of these areas, you can take a deer of either sex with your intial license. You can use any combination of licenses or permits to take up to 2 deer.

Area Number					
105	201	219	242	268	
111	203	223	248	293	
114	208	224	249	338*	
122	213	229	256	339*	
126	214	239	257	347*	
177	215	240	259	348*	
179	218	241	267		

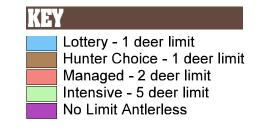
*Includes both A and B seasons

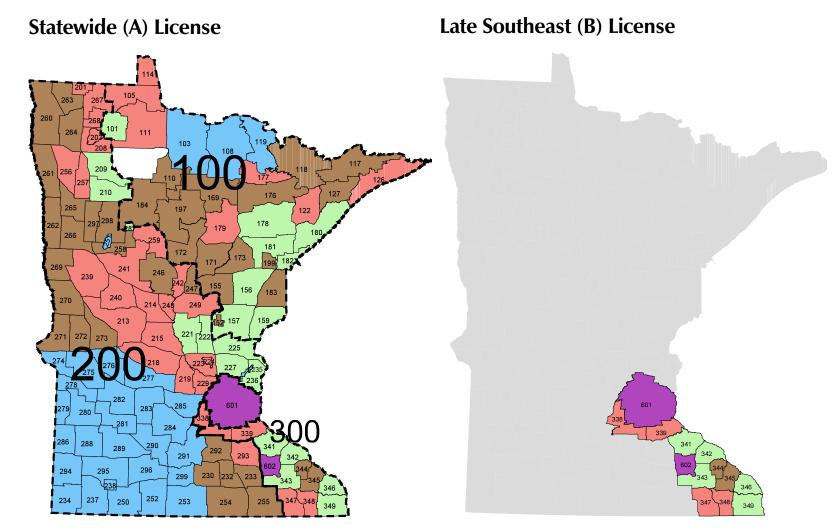
Intensive Deer Areas - There is no drawing for permits. If you hunt in one of these areas, you can take a deer of either sex with your initial license. You can use any combination of licenses or permits to take up to 5 deer.

Area Number			
101	182	236	
156	209	287	
157	210	341*	
159	221	342*	
178	222	343*	
180	225	346*	

181 227 349* *Includes both A and B seasons

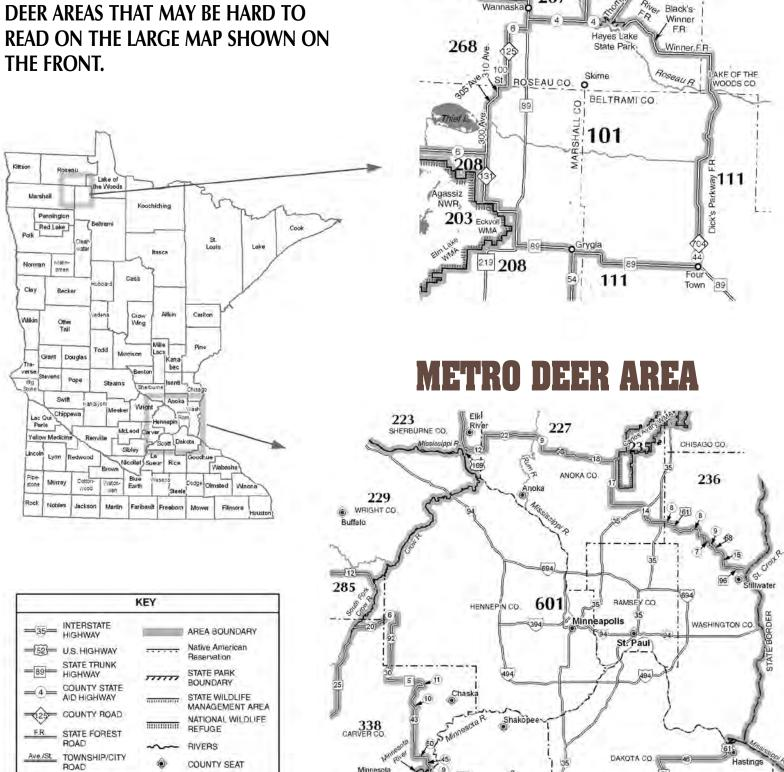
2011 DEER AREA MANAGEMENT DESIGNATIONS





HARD-TO-DEFINE **DEER AREAS**

THESE MAPS SHOW IN DETAIL SMALL



BOUNDARY DESCRIPTIONS FOR OTHER HARD-TO-DEFINE AREAS:

COUNTY SEAT

TOWN/CITY

DEER AREAS 184 AND 197

---- COUNTY BOUNDARY O

The portion of the state within the boundaries of the Leech Lake Indian Reservation, except where the reservation boundary intercepts the boundary separating deer areas 184 and 197. See the map above right for this boundary.

DEER AREA 203

The portion of the state within the boundaries of the Agassiz National Wildlife Refuge and the Elm Lake, Eckvoll, and Mud Lac wildlife management areas.

DEER AREA 224

The portion of the state known as the Sherburne National Wildlife Refuge.

DEER AREA 235

The portion of the state known as the Carlos Avery Wildlife Management Area in Anoka and Chisago counties. Carlos Avery is NOT part of the metro deer management area (shown as cross-hatched on front map).

DEER AREA 251

The portion of the state known as the Tamarac National Wildlife Refuge.

DEER AREAS 297 AND 298

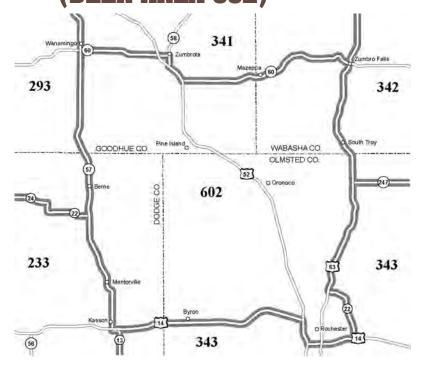
The portion of the state known as the White Earth Indian Reservation, except four northeastern townships (143N to 146N; Range 37W) and Area 251.

LEGAL BOUNDARY DESCRIPTIONS

Any person in doubt about a boundary should check the rules governing the 2011 Minnesota Deer Sea-

CWD MANAGEMENT ZONE

TB DEER AREA



2011 DEER SEASON/AREA MAP

Use this large fold-out map to find the boundaries of deer areas, the hunting dates, classifications of deer areas, and quotas for lottery deer areas.