This document is made available electronically by the Minnesota Legislative Reference Library as part of an ongoing digital archiving project. http://www.leg.state.mn.us/lrl/lrl.asp

REVENUES, EXPENDITURES, AND DEBT OF MINNESOTA TOWNS

FOR THE YEAR ENDING DECEMBER 31, 2001

Description of the Office of the State Auditor

The Office of the State Auditor (OSA) serves as a watchdog for Minnesota taxpayers by helping to ensure financial integrity, accountability, and cost-effectiveness in local governments throughout the state.

Through financial, compliance, and special audits, the OSA oversees and ensures that local government funds are used for the purposes intended by law and that local governments hold themselves to the highest standards of financial accountability.

The OSA performs approximately 250 financial and compliance audits per year and has oversight responsibilities for over 4,300 local units of government throughout the state. The office currently maintains five divisions:

Audit Practice - conducts financial and legal compliance audits for local governments;

Government Information - collects and analyzes financial information for cities, towns, counties, and special districts;

Legal/Special Investigations - provides legal analysis and counsel to the Office and responds to outside inquiries about Minnesota local government law; as well as investigates allegations of misfeasance, malfeasance, and nonfeasance in local government.

Pension Oversight - monitors investment, financial, and actuarial reporting for over 700 public pension funds;

Tax Increment Financing (TIF) - promotes compliance and accountability in local governments' use of TIF through financial and compliance audits;

The State Auditor serves on the State Executive Council, State Board of Investment, Land Exchange Board, Public Employee's Retirement Association Board, Minnesota Housing Finance Agency, and the Rural Finance Authority Board.

Office of the State Auditor 525 Park Street, Suite 400 Saint Paul, Minnesota 55103 (651) 296-2551 stateauditor@osa.state.mn.us www.auditor.state.mn.us

This document can be made available in alternative formats upon request. Call 651-296-2551 [voice] or 1-800-627-3529 [relay service] for assistance; or visit the OSA web site: www.auditor.state.mn.us.

Revenues, Expenditures, and Debt of Minnesota Towns

For the Year Ended December 31, 2001



July 14, 2003

Government Information Division Office of the State Auditor State of Minnesota

Deputy State Auditor

Tony Sutton

Staff

Karen Cook John Jernberg Andrea Johnson David Kazeck Wendy Murphy Billi Sanders Debbie Schultz This page left blank intentionally

TABLE OF CONTENTS

SCOPE OF REPORT	 1

OVERVIEW

2001 Finances of Towns	3
Total Revenues	3
Total Expenditures	5
Indebtedness	7

DATA TABLES

Revenues for the Years 1997 through 2001	10
Expenditures for the Years 1997 through 2001	11
Classification of Revenues	14
Classification of Expenditures	75
Outstanding Indebtedness of Towns 1	.32

GLOSSARY 1	143
------------	-----

This page left blank intentionally

Scope of Report

This report analyzes the financial operations of the 1,791 towns in Minnesota for the calendar year ended December 31, 2001.¹ The sources of the data used in preparing this report include the annual township financial reporting form, audits by public accountants, financial statements prepared by the town clerk or clerk-treasurer, county auditors' reports of indebtedness, and Minnesota Department of Revenue records. Data received from the Department of Revenue includes state shared tax distributions, grants, aids, taxable valuations, and tax levies.

Townships represent the most common and grassroots form of municipal government in Minnesota. In 2001, there were 1,791 townships compared to 855 cities and 87 counties. The 2001 population estimates from the State Demographer shows that 941,133 individuals or about 19 percent of the state's population reside in towns. Almost half of all towns have less than 300 residents while about 12 percent have more than 1,000 residents. Town populations range from 11,293 in Ramsey County's White Bear Township to 3 in Kittson County's North Red River Township.

The primary function of towns is the maintenance of roads and bridges. Township roads comprise about 43 percent of the total number of roads in the state. Taxes, which account for over half of all town revenues, are the primary source of revenues for towns. Taxes account for over 50 percent of town revenues compared to 38 percent for counties, 38 percent for large cities, and 27 percent for small cities. Taxes will most likely account for a larger share of township revenues in the future as 2001was the last year of Local Government Aid (LGA) for towns.

The data presented in this report reflect the activities of both governmental funds and proprietary funds. The governmental funds consist of the General, Special Revenue, Capital Projects, and Debt Service Funds. The proprietary funds are those that report the financial operations of municipal public service enterprises such as water or electric utilities owned by the town. Tables 1 and 2 summarize the financial condition of all Minnesota towns. Tables 3 and 4 present this data by individual town.

Table 5 lists by individual town the bonded and other long-term debt outstanding as of December 31, 2001. Other long-term debt refers to liabilities such as long-term lease agreements, installment purchase contracts, and notes.

An analysis of unreserved fund balances is not presented in this report. The majority of towns use a cash basis of accounting. The others use a modified accrual basis of accounting. Those towns using a cash basis of accounting report a single cash balance for all governmental funds at the end of the fiscal year. Towns using a modified accrual basis of accounting report separate fund balances for all of their governmental funds and denote the amounts that are reserved and unreserved. Because of these differences among towns, a comparative analysis of unreserved fund balances is not appropriate.

In addition to this publication, the underlying databases for State Auditor reports are available for downloading through the OSA web site. The OSA web site address is <u>www.auditor.state.mn.us</u>.

¹ The number of Minnesota towns increased by one between 2000 and 2001 due to the addition of Camp 5 township in St. Louis County.

This page left blank intentionally

Overview

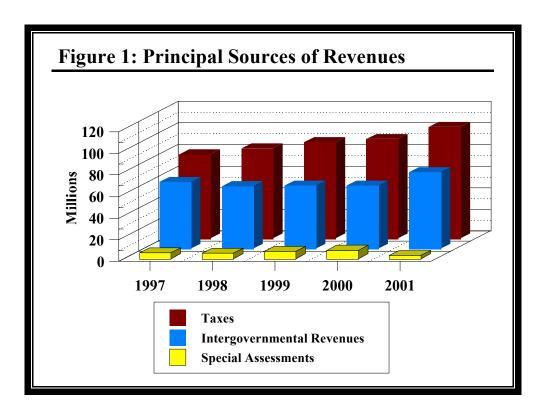
2001 Finances of Towns

In 2001, Minnesota's towns collected total revenues of \$202.3 million. This represents an increase of 11.9 percent over the total revenues collected in $2000.^2$ Minnesota towns spent \$208.7 million to provide public services. This represents an increase of 12.1 percent over 2000.

Total Revenues

Towns raised \$202.3 million to finance public services in 2001. The principal sources of revenues for towns were: taxes, intergovernmental revenues, and special assessments. These three sources of revenues accounted for almost ninety percent of town revenues in 2001. The shares of total governmental revenues generally vary only slightly from year to year. However, federal grants as a percent of total revenues jumped from 1.1 percent in 2000 to 5.4 percent in 2001. The large increase was the result of the town of Ida receiving a \$7.2 million grant for a wastewater treatment facility. The grant represented 67 percent of federal grant revenue for towns in 2001.

Figure 1 provides a comparison of the principal sources of revenues for the five year period of 1997 to 2001. The underlying data for Figure 1 is presented in Table 1.



² There are 1,791 towns in Minnesota. Twenty-two towns failed to submit a financial reporting form. Total revenues exclude borrowing and transfers from other funds.

Figure 2 provides a comparison of taxes, intergovernmental revenues, and special assessments as a percent of total revenues for the years 1997 through 2001.

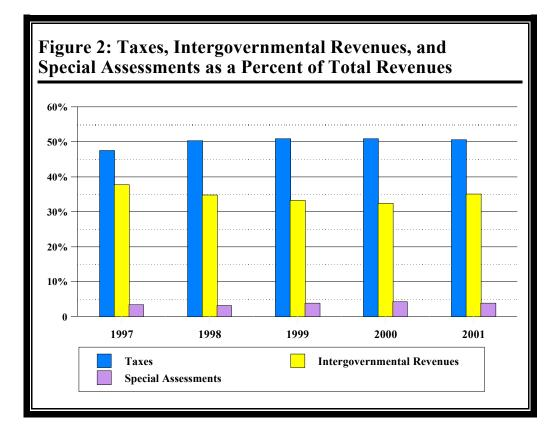
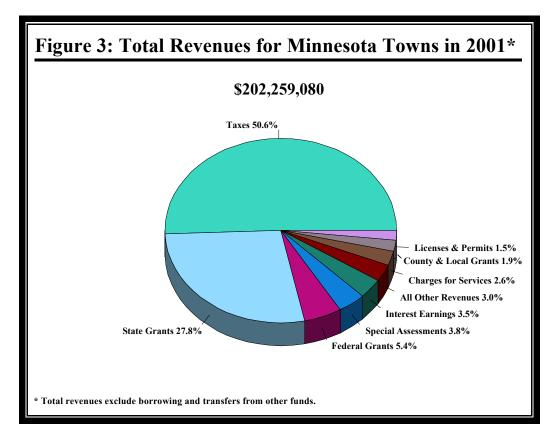


Figure 3 illustrates the portion of total revenues that each source provides.



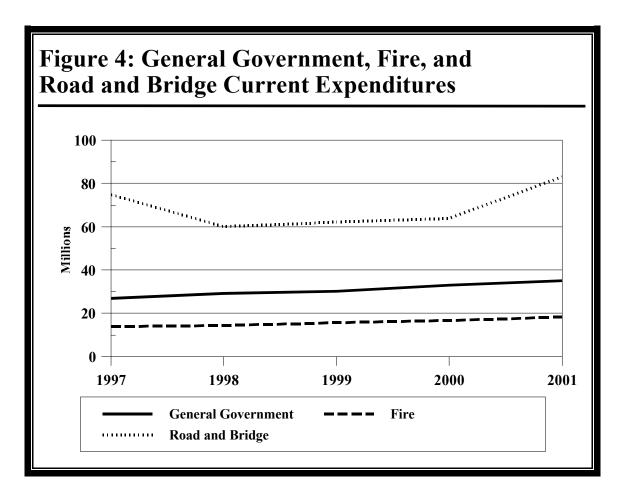
Total Expenditures

Minnesota towns spent a total of \$208.7 million in 2001. This was an increase of 12.1 percent over the amount spent in 2000. Of the \$208.7 million spent, \$151.5 million represented current expenditures; \$44.3 million represented capital outlays; and \$12.9 million represented debt service payments.

Current Expenditures

Minnesota towns had current expenditures of \$151.5 million in 2001. This represented an increase of 18.7 percent over 2000. Current expenditures exclude capital outlays, debt service, and transfers to other funds. The amount spent on road and bridge activities was double that of any other current expenditure, and was the fastest growing category of current expenditures between 2000 and 2001. Spending on roads and bridges grew 29.9 percent over the two-year period. Much of the increase was attributable to heavy snow falls that doubled the snow plowing budgets of towns statewide.

Figure 4 provides a comparison of general government, fire, and road and bridge current expenditures for the years 1997 through 2001. The underlying data for this chart is presented in Table 2.

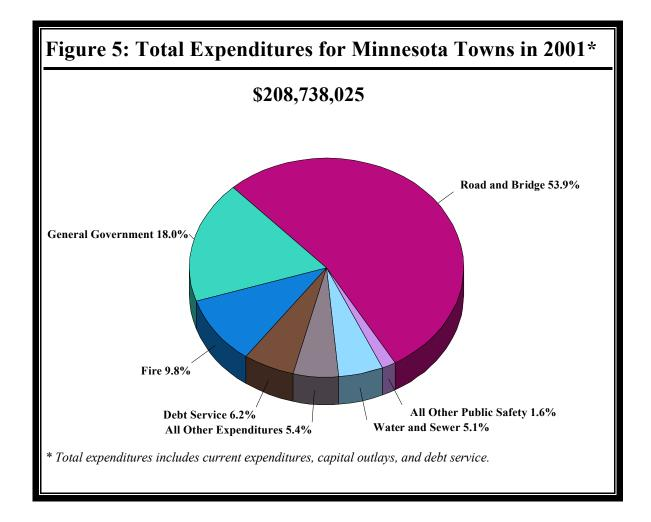


Capital Outlay and Debt Service

Capital spending totaled \$44.3 million in 2001. This represents an increase of 5.3 percent over 2000. The largest category of capital expenditures for towns was roads and bridges, accounting for two-thirds of all capital outlays. Capital spending relates to the acquisition or construction of major capital assets such as buildings and roads. Capital assets have initial lives extending beyond a single reporting period.

Towns had debt service expenditures of \$12.9 million in 2001. This represents a decrease of 21.3 percent from 2000. Debt service expenditures include the principal and interest payments on outstanding indebtedness. Expenditures in this category can vary widely. Such variations are caused either by the refinancing of existing debt or the issuance of new debt. The large decrease in debt service expenditures between 2000 and 2001 was largely attributable to the town of Oakport in Clay County. The town issued refunding bonds in 2000 that allowed it to make principal payments of over \$6.3 million. In 2001, Oakport Township had debt service payments of \$367,995.

Figure 5 provides a summary of total expenditures by category.

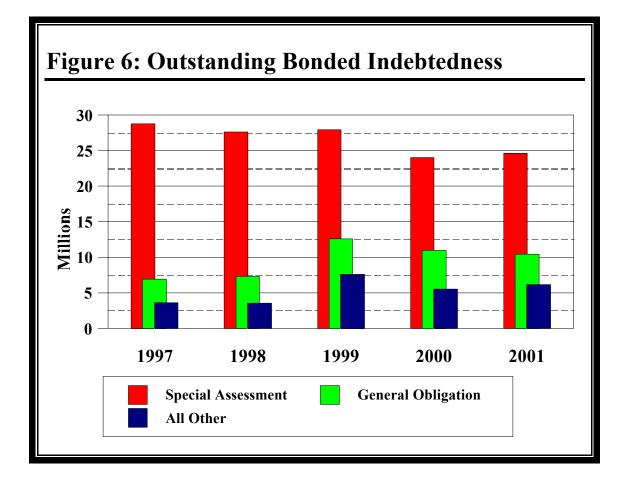


Indebtedness

Towns incur long-term debt through the issuance of bonds and notes, certificates of indebtedness, and tax anticipation certificates. Long-term lease agreements are also classified as long-term debt. Towns may only borrow to finance capital projects and purchases. They are restricted by law from borrowing for current expenses. The amount of outstanding debt affects a towns' current expenditures because they must have sufficient funds available to make principal and interest payments to service the debt.

During the year, bonds totaling \$7.4 million were issued and \$5.8 million were retired, leaving \$41.2 million outstanding at the end of 2001. Other long-term indebtedness outstanding at the end of 2001 totaled \$30.6 million. Towns reported \$129,953 in short-term indebtedness. Bonded debt grew 1.6 percent while other long-term debt rose 51.8 percent. Other long-term debt rose primarily because of borrowing for waste water treatment facilities in three towns. An analysis that excluded the three towns showed that other long-term debt rose 15.5 percent.

Figure 6 provides a summary of bonds outstanding, classified by type of bond for the years 1997 through 2001. The large drop in debt between 1999 and 2000 that is evident in figure 6 was, in part, due to the annexation of the town of Forest Lake which had over \$2 million in bonded debt.



This page left blank intentionally

DATA TABLES

TABLE 1REVENUES OF TOWNSFOR THE YEARS ENDED DECEMBER 31, 1997 THROUGH 2001

											1 Year Percent	5 Year Percent
	199	7	199	8	199	9	200	0	200	1	Change	Change
Population	939,255		946,475		956,205		941,092		941,133		0.0%	0.2%
Number of Towns	1,792		1,792		1,792		1,790		1,791		0.50/	10 -0 /
Taxable Tax Capacity	692,506,078		688,846,088		693,343,715		724,375,683		786,187,557		8.5%	13.5%
Tax Levy	78,511,776		84,355,028		89,737,632		92,417,687		99,163,844		7.3%	26.3%
<u>REVENUES</u>	Amount	%	Amount	%	Amount	%	Amount	%	Amount	%	_	
Taxes	77,838,397	47.5%	83,394,318	50.3%	89,213,787	50.9%	92,000,068	50.9%	102,316,860	50.6%	11.2%	31.4%
Special Assessments	5,588,073	3.4%	5,198,838	3.1%	6,836,361	3.9%	7,853,551	4.3%	7,759,514	3.8%	-1.2%	38.9%
Licenses and Permits	1,957,350	1.2%	2,424,380	1.5%	2,488,765	1.4%	2,319,735	1.3%	2,973,044	1.5%	28.2%	51.9%
Intergovernmental Revenues												
Federal Grants	8,062,475	4.9%	6,134,226	3.7%	1,402,872	0.8%	1,963,486	1.1%	10,880,889	5.4%	454.2%	35.0%
State	44,264,627	27.0%	44,542,325	26.9%	50,457,322	28.8%	47,986,657	26.5%	56,159,906	27.8%	17.0%	26.9%
County												
Highway Grants	4,237,780	2.6%	3,299,759	2.0%	1,523,998	0.9%	3,269,754	1.8%	590,355	0.3%	-81.9%	-86.1%
All Other	4,495,063	2.7%	3,035,313	1.8%	2,387,687	1.4%	4,151,754	2.3%	2,483,970	1.2%	-40.2%	-44.7%
Local Unit Grants	726,555	0.4%	678,925	0.4%	2,536,802	1.4%	1,143,698	0.6%	830,139	0.4%	-27.4%	14.3%
TOTAL INTERGOVERNMENTAL												
REVENUES	61,786,500	37.7%	57,690,548	34.8%	58,308,681	33.3%	58,515,349	32.4%	70,945,259	35.1%	21.2%	14.8%
	01,700,000	0.11.70	01,020,010	0 110 / 0	00,000,001	001070	00,010,019	020070	10,5 10,205	001170		1 110 / 0
Charges for Services	6,015,840	3.7%	5,983,354	3.6%	6,734,335	3.8%	6,226,108	3.4%	5,295,671	2.6%	-14.9%	-12.0%
Interest Earnings	5,367,195	3.3%	5,377,186	3.2%	5,628,543	3.2%	6,649,276	3.7%	6,988,699	3.5%	5.1%	30.2%
All Other Revenues	5,200,360	3.2%	5,707,243	3.4%	6,083,772	3.5%	7,251,662	4.0%	5,980,033	3.0%	-17.5%	15.0%
TOTAL REVENUES	163,753,715	100.0%	165,775,867	100.0%	175,294,244	100.0%	180,815,749	100.0%	202,259,080	100.0%	11.9%	23.5%
OTHER FINANCING SOURCES												
OTHER FINANCING SOURCES	12.051.620		0.070.524		17 721 022		10 440 949		12 456 644		10.20/	2.00/
Borrowing	12,951,630		9,970,524		17,731,022		10,440,840		12,456,644		19.3%	-3.8%
Transfers In	6,760,570		7,809,385		7,970,576		7,961,114		11,377,448		42.9%	68.3%
TOTAL REVENUES AND												
OTHER SOURCES	183,465,915		183,555,776		200,995,842		199,217,703		226,093,172		13.5%	23.2%
OTHER SOURCES	100,100,010				200,775,042							

TABLE 2EXPENDITURES OF TOWNSFOR THE YEARS ENDED DECEMBER 31, 1997 THROUGH 2001

											1 Year Percent	5 Year Percent
	199	7	199	8	199	9	200	0	200	1	Change	Change
	Amount	%										
<u>EXPENDITURES</u>												
General Government												
Current Expenditures	27,026,787	15.3%	29,262,693	17.8%	30,257,124	16.9%	33,149,906	17.8%	35,357,928	16.9%	6.7%	30.8%
Capital Outlay Total	1,186,042 28,212,829	0.7% 16.0%	2,330,606 31,593,299	1.4% 19.3%	2,268,481 32,525,605	1.3% 18.2%	2,092,076 35,241,982	1.1% 18.9%	2,211,378 37,569,306	1.1% 18.0%	5.7% 6.6%	86.5% 33.2%
Total	28,212,829	10.070	51,595,299	19.570	52,525,005	10.270	55,241,982	10.970	37,309,300	16.070	0.0%	33.270
Fire		0.00/		0.00/		0.00/		0.407		0.00/	o e o (
Current Expenditures	14,052,161	8.0%	14,529,432	8.9%	15,740,290	8.8%	16,911,543	9.1%	18,355,064	8.8%	8.5%	30.6%
Capital Outlay Total	1,141,583	0.6%	1,273,920	0.8%	1,837,195	1.0%	3,677,545	2.0%	2,155,301	1.0%	-41.4% -0.4%	88.8% 35.0%
10141	15,193,744	8.6%	15,803,352	9.6%	17,577,485	9.8%	20,589,088	11.1%	20,510,365	9.8%	-0.4%	33.0%
All Other Public Safety												
Current Expenditures	2,456,546	1.4%	2,436,303	1.5%	2,638,338	1.5%	2,752,447	1.5%	3,303,697	1.6%	20.0%	34.5%
Capital Outlay	94,640	0.1%	90,981	0.1%	74,307	0.0%	122,562	0.1%	121,931	0.1%	-0.5%	28.8%
Total	2,551,186	1.4%	2,527,284	1.5%	2,712,645	1.5%	2,875,009	1.5%	3,425,628	1.6%	19.2%	34.3%
Road and Bridge												
Current Expenditures	75,033,282	42.6%	60,137,648	36.7%	62,328,948	34.9%	64,052,832	34.4%	83,177,160	39.8%	29.9%	10.9%
Capital Outlay	24,701,027	14.0%	25,360,146	15.5%	26,842,407	15.0%	27,963,726	15.0%	29,291,229	14.0%	4.7%	18.6%
Total	99,734,309	56.6%	85,497,794	52.1%	89,171,355	49.9%	92,016,558	49.4%	112,468,389	53.9%	22.2%	12.8%
Water and Sewer												
Current Expenditures	2,534,688	1.4%	3,002,536	1.8%	2,788,316	1.6%	1,935,375	1.0%	1,840,575	0.9%	-4.9%	-27.4%
Capital Outlay	5,135,242	2.9%	5,978,946	3.6%	8,936,462	5.0%	5,120,949	2.8%	8,713,668	4.2%	70.2%	69.7%
Total	7,669,930	4.3%	8,981,482	5.5%	11,724,778	6.6%	7,056,324	3.8%	10,554,243	5.1%	49.6%	37.6%
All Other												
Current Expenditures	7,952,302	4.5%	7,721,878	4.7%	8,354,869	4.7%	8,809,051	4.7%	9,416,454	4.5%	6.9%	18.4%
Capital Outlay	2,407,633	1.4%	1,894,004	1.2%	3,923,124	2.2%	3,124,732	1.7%	1,855,484	0.9%	-40.6%	-22.9%
Total	10,359,935	5.9%	9,615,882	5.9%	12,277,993	6.9%	11,933,783	6.4%	11,271,938	5.4%	-5.5%	8.8%
TOTAL CURRENT EXPENDITURES	129,055,766	73.2%	117,090,490	71.4%	122,107,885	68.4%	127,611,154	68.6%	151,450,878	72.6%	18.7%	17.4%
TOTAL CORRECT EXTENDITORES	34,666,167	19.7%	36,928,603	22.5%	43,881,976	24.6%	42,101,590	22.6%	44,348,991	21.2%	5.3%	27.9%
	,,				,,	, .	,		,,			,
DEBT SERVICE												
Principal Payments	10,193,858	5.8%	8,179,152	5.0%	10,313,843	5.8%	14,375,535	7.7%	10,820,905	5.2%	-24.7%	6.2%
Interest and Fiscal Charges	2,419,813	1.4%	1,774,152	1.1%	2,294,458	1.3%	2,066,323	1.1%	2,117,251	1.0%	2.5%	-12.5%
Total	12,613,671	7.2%	9,953,304	6.1%	12,608,301	7.1%	16,441,858	8.8%	12,938,156	6.2%	-21.3%	2.6%
TOTAL EXPENDITURES	176,335,604	100.0%	163,972,397	100.0%	178,598,162	100.0%	186,154,602	100.0%	208,738,025	100.0%	12.1%	18.4%
OTHER FINANCING USES												
Transfers Out	6,760,570		7,809,385		7,970,576		7,961,114		11,377,448		42.9%	68.3%
TOTAL EXPENDITURES AND												
OTHER USES	183,096,174		171,781,782		186,568,738		194,115,716		220,115,473		13.4%	20.2%

This page left blank intentionally

CLASSIFICATION OF REVENUES AND EXPENDITURES

GOVERNMENTAL FUNDS

						INTERGOVERNMENTAL REVENUES											Total	
	Name of Town	Taxable Tax Capacity	Tax Levy Payable 2001	Taxes	Special Assess- ments	Licenses and Permits	Federal Grants	State Grants	County Grants	Local Units Grants	Total	Charges for Services	Interest Earnings	All Other Revenues	Total Revenues	Borrowing	Transfers In	Revenues & Other Sources
A	ITKIN																	
	AITKIN	541,009	69,822	71,721	55	20		44,680			44,680	1,440	4,731		122,647	7,104	17,450	147,201
	BALL BLUFF	108,383	17,062	18,602				33,778			33,778		676	2,304	55,360			55,360
	BALSAM	21,563	2,198	2,198				2,255	2,804		5,059				7,257			7,257
	BEAVER	49,745	9,354	11,029				12,606			12,606		590	150	24,375			24,375
	CLARK	63,610	11,128	13,605				17,478			17,478	3	496		31,582			31,582
	CORNISH	48,751	8,069	11,845				5,442			5,442		3,941	701	21,929			21,929
	FARM ISLAND	1,188,447	112,927	111,247				51,020			51,020		7,248	266	169,781		78,320	248,101
	FLEMING	429,376	60,887	60,815				16,755			16,755	1,009	283	408	79,270			79,270
	GLEN	502,207	41,468	41,053	6,430			30,908			30,908		572	739	79,702		17,833	97,535
	HAUGEN	122,373	16,697	19,558				15,425			15,425		1,759	15	36,757			36,757
	HAZELTON	861,844	126,839	125,571				43,065			43,065	2,180	3,402	6,791	181,009			181,009
	HILL LAKE	191,062	30,415	35,524				18,796			18,796		1,696	1,552	57,568			57,568
	IDUN	107,284	26,469	29,219				20,469			20,469	4	2,257		51,949			51,949
14	JEVNE	223,481	38,633	36,764				14,383			14,383	158	672	5,234	57,211			57,211
	KIMBERLY	150,346	29,420	30,606				22,107			22,107	612	1,091	128	54,544			54,544
	LAKESIDE	489,829	66,793	64,860		120		44,015			44,015	210	4,511	1,408	115,124			115,124
	LEE	29,491	4,460	4,415				5,198	4,458		9,656		652		14,723			14,723
	LIBBY	67,049	7,511	8,478				3,978			3,978		1,200		13,656			13,656
	LOGAN	93,045	20,086	22,538				34,603			34,603		3,184	1,217	61,542			61,542
	MACVILLE	73,194	16,288	21,623				10,378			10,378	6,749	252		39,002			39,002
	MALMO	299,132	33,311	34,223				21,741			21,741		1,459	2,616	60,039			60,039
	MCGREGOR	50,287	3,759	3,721				4,400	3,199		7,599		524	489	12,333		2,309	14,642
	MILLWARD	37,130	7,777	8,898				21,250			21,250		1,489	6	31,643			31,643
	MORRISON	70,280	24,427	25,219				16,238			16,238		749	33	42,239			42,239
	NORDLAND	781,815	88,585	92,600				47,594			47,594	3,935	4,897	185	149,211			149,211
	PLINY	46,026	5,715	5,658				8,109	2,824		10,933	2	2,618	280	19,491			19,491
	RICE RIVER	74,165	12,259	13,209				7,393			7,393		341	1,150	22,093			22,093
	SALO	45,551	11,975	13,072				10,256	349		10,605		987	54	24,718			24,718
	SEAVEY	40,958	9,287	8,395				11,323			11,323	4	1,955	1,726	23,403			23,403
	SHAMROCK	1,830,727	211,833	211,201				90,261			90,261		3,096	14,046	318,707			318,707
	SPALDING	89,986	14,784	15,203				7,881			7,881	596	211	134	24,025			24,025
	SPENCER	252,744	59,143	50,533				27,688			27,688	75	8,062		86,358			86,358
	TURNER	212,458	52,583	55,837				3,127			3,127		962	701	60,627			60,627
	VERDON	42,035	2,592	2,566				6,858	2,115		8,973		382	453	12,374			12,374

IN I ERGOVERNMEN I AL REVENUES														Total			
Name of Town	Taxable Tax Capacity	Tax Levy Payable 2001	Taxes	Special Assess- ments	Licenses and Permits	Federal Grants	State Grants	County Grants	Local Units Grants	Total	Charges for Services	Interest Earnings	All Other Revenues	Total Revenues	Borrowing	Transfers In	Revenues & Other Sources
WAGNER	247,516	23,307	23,074	·			13,148	4,146		17,294	861	4,679	40	45,948			45,948
WAUKENABO	331,400	49,407	51,200)			21,557			21,557		451	11,303	84,511			84,511
WEALTHWOOD	255,872	33,925	36,738	3	200		8,877			8,877		1,805	4	47,624			47,624
WHITE PINE	14,119	620	614	۰ ا			2,901	9,287		12,188		139		12,941			12,941
WILLIAMS	69,987	10,575	10,469)	49		6,794	4,796		11,590		620	100	22,828			22,828
WORKMAN	188,338	15,306	15,223	·			16,999			16,999		5,387	6,020	43,629			43,629
County Total	10,342,615	1,387,696	1,418,924	6,588	389		801,734	33,978		835,712	17838	80,026	60,253	2,419,730	7,104	115,912	2,542,746
ANOKA																	
BURNS	3,009,444	269,529	312,297	81,609	114,413	3,518	34,310	16,314	3,160	57,302	115,587	30,966	19,942	732,116		145,885	878,001
COLUMBUS	3,521,176	765,238	957,671	16,695	99,996	13,765	183,456			197,221	45,156	43,674	45,074	1,405,487		13,361	1,418,848
LINWOOD	3,399,483	500,079	666,817	8,246	97,316	33,453	137,191	18,576		189,220		42,460	41,276	1,045,335		610,000	1,655,335
County Total	9,930,103	1,534,846	1,936,785	106,550	311,725	50,736	354,957	34,890	3,160	443,743	160743	117,100	106,292	3,182,938		769,246	3,952,184
BECKER																	
ATLANTA	177,089	31,437	31,531				19,017	30		19,047		3,032	271	53,881			53,881
AUDUBON	401,953	32,372	32,638	3 1,713	188		20,348	2,075		22,423	429	1,203		58,594			58,594
BURLINGTON	513,638	123,945	122,705	5			37,981			37,981		1,721	3,528	165,935		82,278	248,213
CALLAWAY	119,772	15,765	16,914	۰ ۱		13,448	27,100	643		41,191		125	423	58,653			58,653
CARSONVILLE	101,839	5,364	6,133	3		3,978	45,815	536	681	51,010	19,219	2,199	13,180	91,741		7,000	98,741
CORMORANT	1,192,241	154,015	153,603	17,915	2,135	3,750	92,358	6,210	6,741	109,059	7,195	760	423	291,090			291,090
CUBA	185,505	20,545	21,728	3		13,849	35,502			49,351		2,647	754	74,480			74,480
DETROIT	1,522,938	124,638	129,548	4,044	458		75,148			75,148	4	4,370	3,539	217,111		3,000	220,111
EAGLE VIEW	149,449	16,245	19,695	5	188	4,632	10,711	974		16,317		1,142	338	37,680			37,680
ERIE	760,661	141,513	212,720)	188		40,034	405		40,439		5,749	12,884	271,980		120,000	391,980
EVERGREEN	96,805	17,377	18,289)			25,223			25,223		1,194		44,706			44,706
FOREST	274,062	20,864	18,287		4		6,688	458		7,146				25,437			25,437
GREEN VALLEY	120,138	11,144	12,592	2			35,118	929		36,047		323		48,962			48,962
HAMDEN	166,483	42,662	43,242	2		23,265	30,334			53,599	4	1,693	2,055	100,593			100,593
HEIGHT OF LAND	307,388	78,055	77,274	۰ ۱			42,662			42,662	100	227	5,722	125,985			125,985
HOLMESVILLE	258,543	26,123	26,537				26,884	500		27,384		2,413	1,607	57,941	15,000		72,941
LAKE EUNICE	1,243,344	186,203	184,341	58,340	1,012		36,428	914	720	38,062		3,705	1,312	286,772			286,772
LAKE PARK	241,433	18,998	20,432	2		49,620	30,482			80,102		2,104	8,186	110,824			110,824

INTERGOVERNMENTAL REVENUES																	Total	
	Name of Town	Taxable Tax Capacity	Tax Levy Payable 2001	Taxes	Special Assess- ments	Licenses and Permits	Federal Grants	State Grants	County Grants	Local Units Grants	Total	Charges for Services	Interest Earnings	All Other Revenues	Total Revenues	Borrowing	Transfers In	Revenues & Other Sources
	LAKE VIEW	1,644,734	178,026	177,084		1,293		81,724	5,719		87,443	13,106	6,701	8,920	294,547			294,547
	MAPLE GROVE	204,632	15,750	15,592				11,814			11,814		1,101		28,507			28,507
	OSAGE	397,822	89,168	78,957		4		45,379	1,617		46,996	4,722	1,850	4,517	137,046		6,500	143,546
	PINE POINT	76,096	13,218	16,487				18,682	565		19,247		1,762	48	37,544			37,544
	RICEVILLE	139,465	11,562	11,974		10	26,629	23,815			50,444		1,258	1,293	64,979			64,979
	RICHWOOD	265,930	24,210	24,858		90		25,113			25,113	825	470	112	51,468			51,468
	ROUND LAKE	221,352	16,657	20,071			8,603	12,257			20,860	3,637	3,040	2	47,610			47,610
	RUNEBERG	116,249	35,113	35,952				24,641	850		25,491		784	142	62,369			62,369
	SAVANNAH	132,150	19,638	21,859				11,940	862		12,802		278	54	34,993			34,993
	SHELL LAKE	226,343	35,803	36,725		704		18,340	1,147		19,487		2,039	76	59,031			59,031
	SILVER LEAF	122,651	19,116	19,750				27,270	305		27,575		3,554	42	50,921			50,921
	SPRING CREEK	133,020	23,191	23,219				68,977			68,977		323	171	92,690			92,690
	SPRUCE GROVE	122,551	33,140	34,588				32,818	251		33,069	1,556		555	69,768			69,768
	SUGAR BUSH	210,553	20,674	22,233		342	1,748	13,442	314		15,504		126	3,609	41,814			41,814
16	TOAD LAKE	212,159	40,045	44,483				20,568			20,568		753		65,804			65,804
•	TWO INLETS	200,290	35,231	34,878	5,569			17,305	157		17,462	735	1,403		60,047		20,000	80,047
	WALWORTH	162,422	26,116	25,566				17,985	575		18,560		255	48	44,429			44,429
	WHITE EARTH	94,061	10,081	11,182				25,119	200		25,319		100	4	36,605			36,605
	WOLF LAKE	72,232	22,797	23,268		187		16,146			16,146	2	372	1,261	41,236	6,000		47,236
	County Total	12,587,993	1,736,801	1,826,935	87,581	6,803	149,522	1,151,168	26,236	8,142	1,335,068	51534	60,776	75,076	3,443,773	21,000	238,778	3,703,551
B	ELTRAMI																	
	ALASKA	98,862	13,368	13,234				10,728	12,821		23,549		256		37,039			37,039
	BATTLE	15,125	1,526	2,073			13,805	4,796			18,601		76		20,750			20,750
	BEMIDJI	1,347,439	137,574	140,491	17,062	5,050		39,091	21		39,112	620	821	2,106	205,262			205,262
	BENVILLE	34,380	3,489	3,454				13,850			13,850		3,923		21,227			21,227
	BIRCH	43,425	4,957	4,907				2,760			2,760		5,765		13,432			13,432
	BUZZLE	94,926	15,212	17,283				11,203	707		11,910		39	40	29,272	1,700	387	31,359
	CORMANT	57,716	2,646	3,795		13		7,929			7,929		2,235		13,972		3,000	16,972
	DURAND	76,796	24,810	27,669				4,701			4,701		120	529	33,019			33,019
	ECKLES	449,852	61,360	71,598	9,428	13		15,426			15,426		295		96,760			96,760
	FROHN	567,714	99,889	100,284		633		39,614	25		39,639		1,169	14,314	156,039			156,039
	GRANT VALLEY	738,901	150,056	148,555				25,165			25,165	19	9,049	1,204	183,992			183,992
	HAGALI	136,347	20,501	25,959				5,281			5,281		276	4	31,520		5,000	36,520
	HAMRE	15,963	1,467	1,377				3,139		14,811	17,950		38		19,365			19,365

Name of Toon Tarabe Capacity Tarabe Paratis Special memb Bernetis Permits Fearnet Fearnet Fearnet Fearnet Fearnet Fearnet Fearnet Fearnet Revenue Fearnet Total Revenue Fearnet Revenue Fearnet Revenue Fearnet Total Revenue Fearnet Revenue Fearnet Revenue Fearne Revenue Fearne Revenu	INTERGOVERNMENTAL REVENUES Tota													Total					
DENET 51,50 16,13 15,91 - - - 18,82 - - 18,82 - 1 100 2,23 38,30 NOSS 72,94 13,39 13,71 - - 8,89 6,84 - 4,00 - 100 4 27,71 LANGR 62,23 62,24 65,26 - - 12,64 4,41 - 16,66 - - 16,66 - 4,00 100 100 100 100,66 - 10,76 100 0.00 100 0.00 100 0.00 100 0.00 100 0.00 100 0.00 100 0.00 100 0.00 100 0.00 100 0.00 100 0.00 100 0.00 100 0.00 100 0.00 100 100 100 0.00 100 100 100 100 100 100 100 100 100 100 100 <th>0</th> <th>of Town</th> <th>Tax</th> <th>Payable</th> <th>Taxes</th> <th>Assess-</th> <th>and</th> <th></th> <th></th> <th>- •</th> <th>Units</th> <th>Total</th> <th>for</th> <th></th> <th></th> <th></th> <th>Borrowing</th> <th>Transfers In</th> <th>Revenues & Other Sources</th>	0	of Town	Tax	Payable	Taxes	Assess-	and			- •	Units	Total	for				Borrowing	Transfers In	Revenues & Other Sources
NNES 72,94 13,89 13,71 8,99 6,846 14,995 159 4 2,779 KELLIURE 9,044 1,044 1,049 1,024 1,024 1,024 1,016 7,021 1,016 7,021 1,016 7,021 1,016 7,021 1,016 7,021 1,016 1,242 4,411 1,638 1,00 3,33 6.64 2,719 4,035 1,017 7,017 1,630 1,0 7,017 4,049 3,01 4,017 1,018 1,018 1,018 1,018 1,018 1,015 1,018 1,018 1,018 1,019 1,018 1,018 1,014 1,018 1,014 1,018 1,014 1,018 1,014 1,018 1,014 1,018 1,014 1,016 1,018 1,014 1,014			202,513	52,643	53,767			2,830	13,242			16,072	1,571	833	25	72,268			72,268
KELLIHER 30,34 1,44 1,628 1,740 6,470 1,313 1,313 1,313 1,313 1,313 1,313 1,313		Т	51,560	16,153	15,991				18,682			18,682		1,709	2,238	38,620		24,000	62,620
LANMERS 656234 66624 65296 16.68 16.48 16.48 16.48 16.48 16.48 16.48 16.48 16.48 16.48 16.48 16.48 16.48 16.48 27.18 27.18 27.18 17.20 1.00 1.01 1.01 1.018 1.151 LIBRTY 188.07 2.010 2.010 1.018 1.018 1.020 1.020 1.020 1.020 1.020 1.020 0.020			72,904	13,849	13,711				8,059	6,846		14,905		159	4	28,779			28,779
LANCOR 17,298 10,272 10,109 12,422 4,441 16,903 80 333 666 23,161 LEE 18,449 2,755 2,511 73,191 5,511 27,189 27,189 27,189 4,09 4,01 4,019 10,01 5,101 4,010 3,01 7,191 4,010 3,01 10,01 10,01 10,01 10,01 10,01 10,01 10,01 10,01 10,01 10,01 10,01 10	I	IER	30,344	1,644	1,628				3,764	1,026		4,790		984		7,402			7,402
LEE 18.49 2.57 2.11 6.76 2.17 8.51 2.79 3.50 14.84 LBERTY 188.69 28.00 31.33 5.191 27.89 4.809 4.805 4.835 MAPLERIDGE 36.55 5.146 8.467 5.191 5.191 4.809 4.8 43.235 MINNE 15.77 5.40 5.101 1.133 1.1333 1.1333 1.1495 7.92 2.45 6.907 NORTEEN 2.0931 195.28 197.16 37.69 16.07 19.45 1.1485 7.92 2.45 6.907 ORT HOPE 2.2934 43.93 45.143 2.088 1.040 1.324 4.049 1.051 1.040 1.324 1.010 1.01	-	ERS	626,234	66,224	65,296				16,468			16,468		83	27,930	109,777	5,000		114,777
LIBERTY 18.679 28.80 31.23 27.189 27.189 4.09 4 63.231 MAPLE RIDGE 36.85 5.146 8.847 5.191 5.191 5.191 5.191 5.191 5.191 5.191 5.191 5.191 5.191 5.191 5.191 5.191 5.191 13.09 10.9 10.9 10.1 13.33 13.49 13.49 4.01 4.01 4.014 4	l	R	47,298	10,272	10,169				12,462	4,441		16,903	80	353	656	28,161			28,161
MAPLE RIDGE 36,355 5,146 8,647 5,191 5,191 5,191 1,100 1,138 1,153 MENNE 15,777 5,200 5,310 100 13,133 13,135 4 401 401 500 7920 20 13,251 NORTHERN 2,093,34 195,828 199,716 37,869 16,074 13,03 13,465 7982 200 4,974 NORTHERN 2,093,34 195,828 199,716 37,869 16,074 16,073 11,083 37,244 14,155 4,974 VORTHORE 22,268 43,131 16,719 11,08 1.0 1,158 1.0 1,158 1.0 1,158 1.0 1.0 1,158 1.0 1.0 1.0 1.0 1.0 1.0 1.0<			18,449	2,575	2,511				6,376	2,175		8,551		279	3,500	14,841			14,841
MINNE 15.77 4.20 5.30 4.00 3.001 7.920 20 13.23 MOOSE LAKE 117,543 26,116 25,03 100 13.33 13,133 13,133 14,145 14,145 14,145 14,145 14,151 14,171 .		Ϋ́Υ	188,679	28,800	31,283				27,189			27,189		4,809	4	63,285			63,285
MOOSE LAKE 117,543 26,16 25,103 100 13,133 13,133 13,133 13,133 13,133 13,133 13,133 13,135 14,15 13,135 14,15 14,14,14,14,14,14,14,14,14,14,14,14,14,1		RIDGE	36,585	5,146	8,647				5,191			5,191		130	1,188	15,156			15,156
NEBISH 94,299 14,696 15,255 13,495 13,495 7,982 2,45 36,971 NORTHERN 2,099,354 195,282 199,716 37,869 16,074 93,748 93,748 37,244 18,084 10,011 413,666 ORRTHOR 0.099,354 195,228 139,03 647 93,748 37,244 18,084 10,011 413,666 ORRTHORE 252,068 43,963 45,143 12,003 18,003 18,003 2625 307 14,36 42,37 QUIRING 31,212 12,225 14,213 15,719 15,719 16,18 19,49 14,40 31,789 SHOCKS 61,475 32,02 9,10 7,701 22,166	Ξ	3	15,757	5,420	5,310				4,019	3,901		7,920	20			13,250			13,250
NORTHERN 2,099,354 195,82 197,16 37,869 16.074 97,48 97,48 72,44 18,044 10,911 41,456 OBRIEN 40,399 647 2 649 41,45 4,94 PORTHOPE 252,988 43,963 45,143 2008 18,003 18,003 18,003 18,003 18,003 19,003 6.25 307 145 6423 QUIRING 31,122 3225 31,03 15,719 10.51 11.96 21.47 25,810 SHOCKS 61,475 9202 9110 7,801 22,16 10.51 10.76 11.626 11.626 11.768 11.768		LAKE	117,543	26,116	25,103		100		13,133			13,133	4	491	596	39,427			39,427
OBREN 40,399 647 2 649 4,145 4,794 PORT HOPE 252,968 43,963 45,143 18,003 18,003 625 307 145 64223 QUIRING 31,122 3,225 3,193 15,719 16,138 169 1,840 31,798 SHORLY 85,022 14,213 14,070 15,719 16,138 29 4 25,81 SHORLY 53,360 6,895 6,915 7,756 11,96 37,909 SPRUCE GROVE 15,203 1,449 2,816 3,724 4,022 7,756 11,96 11,768 SUGAR BUSH 64,066 11,861 11,742 9,479 9,479	I	I	94,299	14,696	15,235				13,495			13,495	7,982	245		36,957			36,957
PORT HOPE 25.968 43.963 45.143 18.003 18.003 18.003 18.003 18.003 625 3.07 145 64.223 QUIRING 31.122 3.225 3.193 15.719 15.719 16.018 2.048 2.84 59 2.47 5.791 ROOSEVELT 85.022 14.213 14.00 6.989 9.149 16.138 2.29 4 25.411 SHOCKS 61.475 9.202 9.110 7.801 22.166 29.967 1.06 1.076 1.076 1.08 1.076 1.078 1.08 1.076 1.08 1.08 1.076 <th< td=""><td>1</td><td>ERN</td><td>2,099,354</td><td>195,828</td><td>199,716</td><td>37,869</td><td>16,074</td><td></td><td>93,748</td><td></td><td></td><td>93,748</td><td>37,244</td><td>18,084</td><td>10,911</td><td>413,646</td><td></td><td></td><td>413,646</td></th<>	1	ERN	2,099,354	195,828	199,716	37,869	16,074		93,748			93,748	37,244	18,084	10,911	413,646			413,646
QUIRING 31,122 3.22 3.193 2.008 2.008 2.84 5.9 2.47 5.719 ROOSEVELT 85,022 14,213 14,070 15,719 15,719 16,138 229 4 25,813 SHOOKS 61,475 9,202 9,110 7,801 22,166 29,967 208 37,090 SHOTLEY 53,360 6,985 6,915 7,801 22,166 29,967 208 37,090 SPROLE GROVE 15,203 1,449 2,816 13,324 40,32 11,96 11,816 SUGAR BUSH 64,666 11,816 11/42 6,590 5,272 19,479 4 481 14,601 29,019 TAYLOR 63,385 6	1	1	40,399						647		2	649		4,145		4,794			4,794
QUIRING31,1223,2253,1932,0082,008284592475,791ROOSEVELT85,02214,21314,07015,71915,71916,1381691,84031,788SHOOKS61,4759,2029,1106,9899,14916,138229425,481SHOOKS61,4759,2029,1107,80122,16629,96720837,900SPRUCE GROVE15,2031,4492,8167,80122,1667,7561,1611,768STEENERSON16,1202,7103,0956,5905,27211,86231,68424,004SUGAR BUSH64,66611,86111,7429,47911,8614,0129,704TAYLOR63,3856,9826,0552936,5905,27211,86231,6022,629,014TAYLOR63,3856,9826,0552935,4054,1429,5472528616,206TEN LAKE399,49982,82882,8281,07529,019	[IOPE	252,968	43,963	45,143				18,003			18,003	625	307	145	64,223	8,000		72,223
SHOOKS 61.475 9.202 9.110 6.989 9.149 16.138 229 4 25,481 SHOTLEY 53,360 6.985 6.915 7,801 22,166 29,967 208 37,090 SPRUCE GROVE 15,203 1,449 2,816 3,724 4,032 7,756 1,196 11,768 STEENERSON 16,120 2,710 3,095 6,590 5,272 11,862 316 844 24,004 SUGAR BUSH 44.666 11,861 11,742 9,479 9,479 4 481 14,601 29,704 TAYLOR 63,385 6,982 6,055 293 5,405 4,142 9,471 25 286 16,206 TAYLOR 63,385 6,982 82,828 82,828 1,075 29,	1	G	31,122	3,225	3,193				2,008			2,008	284	59	247	5,791			5,791
SHOTLEY 53,360 6.985 6.915 7,801 22,166 29,967 208 37,090 SPRUCE GROVE 15,203 1,449 2,816 3,724 4,032 7,756 1,196 11,768 STEENERSON 16,120 2,710 3,095 13,834 196 970 15,000 21 18,116 SUGAR BUSH 64,606 11,861 11,742 6,590 5,272 11,862 316 84 24,004 SUMMIT 78,427 5,326 5,139 29,019 9,479 4 481 14,601 29,014 TAYLOR 63,385 6,982 6,055 29,019 9,479 25 286 16,206 TURILE LAKE 399,499 82,828 82,828 1,075 14,943	١	VELT	85,022	14,213	14,070				15,719			15,719		169	1,840	31,798			31,798
SPRUCE GROVE 15,203 1,449 2,816 3,724 4,032 7,756 1,196 11,768 STEENERSON 16,120 2,710 3,095 13,834 196 970 15,000 21 18,161 SUGAR BUSH 64,606 11,861 11,742 9,479 5,272 11,862 316 84 24,004 SUMMIT 78,427 5,326 5,139 9,479 4.142 9,479 4 481 14,601 29,704 TAYLOR 63,385 6,982 6,055 293 29,019 9,547 255 286 16,206 TEN LAKE 399,499 82,828 82,828 1,075 14,943 31,514 9,310 3724 21,00 38,29 10,759 TURTLE LAKE 828,833 75,980 67,021 504		S	61,475	9,202	9,110				6,989	9,149		16,138		229	4	25,481			25,481
STEENERSON 16,120 2,710 3,095 13,834 196 970 15,000 21 18,116 SUGAR BUSH 64,666 11,861 11,742 6,590 5,272 11,862 316 84 24,004 SUMMIT 78,427 5,326 5,139 9,479 9,479 4 481 14,601 29,704 TAYLOR 63,385 6,982 6,055 293 5,405 4,142 9,547 255 286 16,206 TEN LAKE 399,499 82,828 82,828 10,075 29,019 14,943 44,843 734 2,140 13,829 117,024 TURTLE LAKE 828,383 75,980 76,269 14,943 14,943 44,843 734 2,140 13,829 TURTLE LAKE 828,383 75,980 67,021 50	E	EY	53,360	6,985	6,915				7,801	22,166		29,967		208		37,090			37,090
SUGAR BUSH 64,606 11,861 11,742 6,590 5,272 11,862 316 84 24,004 SUMMIT 78,427 5,326 5,139 9,479 9,479 9,479 4 481 14,601 29,704 TAYLOR 63,385 6,982 6,055 293 5,405 4,142 9,479 4 481 14,601 29,704 TAYLOR 63,385 6,982 6,055 293 5,405 4,142 9,547 25 286 16,206 TEN LAKE 399,499 82,828 82,828 1,075 29,019 14,943 44,843 734 2,140 138,929 TURTLE LAKE 828,383 75,980 67,021 504 225 28,031 6,975 31,514 9,310 859 26,952 92,877 WOODROW 36,004 3,969	E	E GROVE	15,203	1,449	2,816				3,724	4,032		7,756		1,196		11,768			11,768
SUMMIT 78,427 5,326 5,139 9,479 9,479 4 481 14,601 29,704 TAYLOR 63,385 6,982 6,055 293 5,405 4,142 9,547 25 286 16,206 TEN LAKE 399,499 82,828 82,828 1,075 29,019 29,019 3,720 382 117,024 TURTLE LAKE 828,383 75,980 76,269 14,943 14,943 44,843 734 2,140 138,929 TURTLE RIVER 572,591 67,698 67,021 504 225 28,031 6,975 35,006 2,226 2,907 70 107,959 WASKISH 91,344 24,485 24,240 2 17,760 13,754 10,724 1,186 719 16,848 County Total 9,968,873 1,37,097 1,370,901 64,863 23,47		ERSON	16,120	2,710	3,095				13,834	196	970	15,000		21		18,116			18,116
TAYLOR 63,385 6,982 6,055 293 5,405 4,142 9,547 25 286 16,206 TEN LAKE 399,499 82,828 82,828 1,075 29,019 29,019 3,720 382 117,024 TURTLE LAKE 828,383 75,980 76,269 14,943 14,943 44,843 734 2,140 138,929 TURTLE RIVER 572,591 67,698 67,021 504 225 28,031 6,975 31,514 9,310 859 26,952 92,877 WOODROW 36,004 3,969 4,219 4,067 6,657 10,724 1,186 719 16,848 County Total 9,968,873 1,37,097 1,370,901 64,863 23,478 16,635 603,530 104,306 15,783 740,254 106043 68,577 111,714 2,485,830 BENTON		BUSH	64,606	11,861	11,742				6,590	5,272		11,862		316	84	24,004			24,004
TEN LAKE399,49982,82882,82882,8281,07529,01929,0193,720382117,024TURTLE LAKE828,38375,98076,26914,94314,94344,8437342,140138,929TURTLE RIVER572,59167,69867,02150422528,0316,97535,0062,2262,90770107,959WASKISH91,34424,48524,240217,76013,75431,5149,31085926,95292,877WOODROW36,0043,9694,2194,0676,65710,7241,18671916,848BENTON		Т	78,427	5,326	5,139				9,479			9,479	4	481	14,601	29,704			29,704
TURTLE LAKE 828,383 75,980 76,269 14,943 14,943 44,843 734 2,140 138,929 TURTLE RIVER 572,591 67,698 67,021 504 225 28,031 6,975 35,006 2,226 2,907 70 107,959 WASKISH 91,344 24,485 24,240 2 17,760 13,754 31,514 9,310 859 26,952 92,877 WOODROW 36,004 3,969 4,219 4,067 6,657 10,724 1,186 719 16,848 County Total 9,968,873 1,37,097 1,370,901 64,863 23,478 16,635 603,530 104,306 15,783 740,254 106043 68,577 111,714 2,485,830 BENTON	I	R	63,385	6,982	6,055		293		5,405	4,142		9,547	25	286		16,206			16,206
TURTLE RIVER 572,591 67,698 67,021 504 225 28,031 6,975 35,006 2,226 2,907 70 107,959 WASKISH 91,344 24,485 24,240 2 17,760 13,754 31,514 9,310 859 26,952 92,877 WOODROW 36,004 3,969 4,219 4,067 6,657 10,724 1,186 719 16,848 County Total 9,968,873 1,337,097 1,370,901 64,863 23,478 16,635 603,530 104,306 15,783 740,254 106043 68,577 111,714 2,485,830 BENTON		KE	399,499	82,828	82,828		1,075		29,019			29,019		3,720	382	117,024		10,953	127,977
WASKISH 91,344 24,485 24,240 2 17,760 13,754 31,514 9,310 859 26,952 92,877 WOODROW 36,004 3,969 4,219 4,067 6,657 10,724 1,186 719 16,848 County Total 9,968,873 1,337,097 1,370,901 64,863 23,478 16,635 603,530 104,306 15,783 740,254 106043 68,577 111,714 2,485,830 BENTON	E	E LAKE	828,383	75,980	76,269				14,943			14,943	44,843	734	2,140	138,929		20,446	159,375
WOODROW 36,004 3,969 4,219 4,067 6,657 10,724 1,186 719 16,848 County Total 9,968,873 1,337,097 1,370,901 64,863 23,478 16,635 603,530 104,306 15,783 740,254 106043 68,577 111,714 2,485,830 BENTON 10,724 1,186 719 16,848	E	E RIVER	572,591	67,698	67,021	504	225		28,031	6,975		35,006	2,226	2,907	70	107,959		8,270	116,229
County Total 9,968,873 1,337,097 1,370,901 64,863 23,478 16,635 603,530 104,306 15,783 740,254 106043 68,577 111,714 2,485,830 BENTON	5	SH	91,344	24,485	24,240		2		17,760	13,754		31,514	9,310	859	26,952	92,877			92,877
BENTON	2	ROW	36,004	3,969	4,219				4,067	6,657		10,724	1,186	719		16,848			16,848
	1	nty Total	9,968,873	1,337,097	1,370,901	64,863	23,478	16,635	603,530	104,306	15,783	740,254	106043	68,577	111,714	2,485,830	14,700	72,056	2,572,586
ALBERTA 2/9,2/1 54,126 57,100 50,397 50,397 2,509 1,044 97,110	1	ТА	279,271	54,128	57,166				36,597			36,597		2,309	1,044	97,116			97,116
GILMANTON 397,301 75,682 76,040 25 18,655 18,655 1,900 2,430 4 99,054	ľ	NTON	397,301	75,682	76,040		25		18,655			18,655	1,900	2,430	4	99,054			99,054
GLENDORADO 357,961 46,149 46,604 21,863 21,863 4 2,037 10,437 80,945	(ORADO	357,961	46,149	46,604				21,863			21,863	4	2,037	10,437	80,945			80,945

	INTERGOVERNMENTAL REVENUES																	Total
	Name of Town	Taxable Tax Capacity	Tax Levy Payable 2001	Taxes	Special Assess- ments	Licenses and Permits	Federal Grants	State Grants	County Grants	Local Units Grants	Total	Charges for Services	Interest Earnings	All Other Revenues	Total Revenues	Borrowing	Transfers In	Revenues & Other Sources
	GRAHAM	275,713	29,912	36,025		47		10,875			10,875		1,972	1,401	50,320		6,000	56,320
	GRANITE LEDGE	250,349	16,883	16,827	46	10		34,835			34,835		2,618	1,948	56,284			56,284
	LANGOLA	599,596	97,572	95,097	2,217	334		35,687	355		36,042		1,155	35	134,880			134,880
	MAYHEW LAKE	408,319	28,905	29,729		4		36,313			36,313		1,612	2,906	70,564			70,564
	MAYWOOD	357,623	34,768	35,324				48,813			48,813		430	11	84,578			84,578
	MINDEN	1,607,180	94,213	93,271	8,350	25		16,699			16,699	2,299	23,395		144,039			144,039
	SAUK RAPIDS	439,339	38,904	38,396	;			7,848			7,848		1,251	200	47,695			47,695
	ST. GEORGE	475,964	67,187	63,645		20		18,204			18,204	120	5,100		87,089		15,626	102,715
	WATAB	1,603,422	165,777	176,859		20,535	38,194	47,146	2,000		87,340	720	6,423	5,563	297,440			297,440
	County Total	7,052,038	750,080	764,983	10,613	21,000	38,194	333,535	2,355		374,084	5043	50,732	23,549	1,250,004		21,626	1,271,630
BI	G STONE																	
	AKRON	169,265	21,502	22,823			57,635	35,252	728		93,615				116,438			116,438
18	ALMOND	126,735	16,248	25,000)			12,879			12,879		1,020		38,899			38,899
	ARTICHOKE	108,628	10,533	6,009			48,123	6,719	237		55,079		544	610	62,242			62,242
	BIG STONE	192,424	17,631	18,157		5	3,599	15,045			18,644	4	5,583	2,081	44,474		15,000	59,474
	BROWNS VALLEY	190,254	29,506	30,150)	2	21,368	24,600	98		46,066		1,418		77,636			77,636
	FOSTER	164,916	29,703	28,146	;		11,346	22,994	938		35,278		1,223	343	64,990			64,990
	GRACEVILLE	180,825	34,198	35,219		20	13,871	15,690			29,561		3,675	384	68,859			68,859
	MALTA	140,742	11,773	11,716	;			10,316	1,120		11,436		971	474	24,597	5,000		29,597
	MOONSHINE	184,851	15,043	15,939			11,707	10,702	153		22,562		1,898	334	40,733			40,733
	ODESSA	102,898	9,524	10,732		4	1,745	12,597	311		14,653		1,239		26,628			26,628
	ORTONVILLE	90,401	6,823	6,869			1,473	10,400			11,873	54	858		19,654			19,654
	OTREY	98,616	7,103	6,958			16,291	14,253	2,368		32,912		624	382	40,876			40,876
	PRIOR	276,146	31,043	32,739				22,254			22,254		3,219	1,093	59,305			59,305
	TOQUA	140,118	18,402	19,088			712	15,557	486		16,755		4,242		40,085			40,085
	County Total	2,166,819	259,032	269,545		31	187,870	229,258	6,439		423,567	58	26,514	5,701	725,416	5,000	15,000	745,416
BI	LUE EARTH																	
	BEAUFORD	461,875	57,423	57,407				19,816			19,816	2	1,963		79,188			79,188
	BUTTERNUT VALLEY	469,366	25,231	25,359				8,760			8,760		1,566	167	35,852			35,852
	CAMBRIA	218,770	30,291	31,311		60		13,341			13,341		1,114	2,015	47,841			47,841
	CERESCO	418,822	29,446	29,413				11,680			11,680		1,623	56	42,772			42,772

	INTERGOVERNMENTAL REVEN																	Total
	Name of Town	Taxable Tax Capacity	Tax Levy Payable 2001	Taxes	Special Assess- ments	Licenses and Permits	Federal Grants	State Grants	County Grants	Local Units Grants	Total	Charges for Services	Interest Earnings	All Other Revenues	Total Revenues	Borrowing	Transfers In	Revenues & Other Sources
	DANVILLE	415,725	33,238	33,145		125		14,359			14,359	4	4,400	87	52,120			52,120
	DECORIA	781,826	66,827	66,895				59,113			59,113		6,264	5,186	137,458			137,458
	GARDEN CITY	594,575	56,278	57,600	4,528	100		24,464			24,464		590	13	87,295		35,000	122,295
	JAMESTOWN	612,817	47,478	47,003	14,976			11,437			11,437		1,205	56	74,677			74,677
	JUDSON	627,940	51,933	52,397				13,279			13,279		2,773	5,092	73,541			73,541
	LE RAY	686,578	88,359	87,475	8,329			57,349			57,349	465	2,479	552	156,649			156,649
	LIME	1,104,076	95,075	94,125	2,086			37,920			37,920		2,681	2,865	139,677			139,677
	LINCOLN	386,523	28,712	28,427				10,237			10,237	2	671	247	39,584			39,584
	LYRA	453,823	79,760	76,066				48,539			48,539	90	3,020		127,715			127,715
	MANKATO	1,984,879	217,725	221,478				47,346			47,346	7,306	9,098	6,686	291,914			291,914
	MAPLETON	405,732	53,129	52,250				14,618			14,618			19	66,887	30,840		97,727
	MCPHERSON	550,840	55,927	56,714				32,654			32,654		4,579	489	94,436			94,436
	MEDO	433,512	59,819	60,532				33,181			33,181	433	293	25	94,464			94,464
	PLEASANT MOUND	438,533	46,282	45,449				12,211			12,211		1,496	1,187	60,343	46,000		106,343
19	RAPIDAN	715,862	121,623	121,923				68,141			68,141	554	896	3,044	194,558	10,700		205,258
Ū	SHELBY	478,482	39,981	39,673				18,533			18,533		8,017	6	66,229			66,229
	SOUTH BEND	1,032,833	77,878	84,940	41,349			54,121			54,121	78,243	39,075	38,666	336,394			336,394
	STERLING	434,765	50,342	50,460				19,392			19,392	8	195	4,995	75,050			75,050
	VERNON CENTER	538,665	58,985	57,964				13,396			13,396	4	4,062		75,426			75,426
	County Total	14,246,819	1,471,742	1,478,006	71,268	285		643,887			643,887	87111	98,060	71,453	2,450,070	87,540	35,000	2,572,610
B	ROWN																	
	ALBIN	336,302	18,792	18,604				33,046			33,046		2,600	8,376	62,626			62,626
	BASHAW	269,441	25,287	22,282	3,551		3,508	27,443	907		31,858		2,594	7,803	68,088			68,088
	BURNSTOWN	440,220	37,119	37,600				14,340			14,340	6	777		52,723			52,723
	COTTONWOOD	579,727	37,555	36,779	77,105	10		43,989			43,989	22,986	4,895	388	186,152		23,408	209,560
	EDEN	418,960	45,696	47,451				29,374			29,374		9,756	238	86,819	109,000		195,819
	HOME	859,156	62,684	63,619			9,084	32,816			41,900		7,116	4,196	116,831			116,831
	LAKE HANSKA	435,047	30,101	13,722				32,621	16,628		49,249		1,333	149	64,453			64,453
	LEAVENWORTH	347,345	19,166	19,256		20	6,612	24,464			31,076		5,054	18	55,424		28,000	83,424
	LINDEN	417,232	38,202	38,110			1,625	33,034	143		34,802		2,182	2,168	77,262			77,262
	MILFORD	711,672	63,631	62,995		20		43,088			43,088	4	3,526	1,960	111,593			111,593
	MULLIGAN	289,576	11,177	12,230	6,697		2,621	26,902	249		29,772		2,868	16	51,583			51,583
	NORTH STAR	368,728	25,748	25,972			1,898	23,174	146		25,218	4	3,412	581	55,187		16,000	71,187
	PRAIRIEVILLE	436,445	33,632	33,196				20,281			20,281		6,503	14	59,994			59,994

							INTE	RGOVEI	RNMENTA	AL REVEN	NUES							Total
	Name of Town	Taxable Tax Capacity	Tax Levy Payable 2001	Taxes	Special Assess- ments	Licenses and Permits	Federal Grants	State Grants	County Grants	Local Units Grants	Total	Charges for Services	Interest Earnings	All Other Revenues	Total Revenues	Borrowing	Transfers In	Revenues & Other Sources
	SIGEL	358,201	32,345	32,022		10		32,060			32,060	124	1,095	347	65,658			65,658
	STARK	329,671	14,519	14,777				28,062	24		28,086		7,444		50,307			50,307
	STATELY	293,346	41,057	41,343				15,031			15,031	4	5,752	135	62,265			62,265
	County Total	6,891,069	536,711	519,958	87,353	60	25,348	459,725	18,097		503,170	23128	66,907	26,389	1,226,965	109,000	67,408	1,403,373
CA	ARLTON																	
	ATKINSON	130,957	18,403	18,404	·			8,847	98		8,945		246	365	27,960		5,000	32,960
	AUTOMBA	85,825	14,444	15,153				8,177			8,177		145	243	23,718			23,718
	BARNUM	476,816	60,617	59,671				31,740			31,740		2,997	1,575	95,983		11,400	107,383
	BESEMAN	77,590	28,538	32,784				7,722			7,722	139	1,174		41,819			41,819
	BLACKHOOF	264,818	25,416	25,506	5,000			55,295			55,295	2,205	7,234	54	95,294		1,963	97,257
	EAGLE	263,141	17,625	17,703		6		29,286			29,286		2,203	2	49,200			49,200
	HOLYOKE	93,134	21,112	22,685	1,220	50		23,087			23,087	6,566	2,768	5,425	61,801			61,801
20	KALEVALA	124,431	16,747	19,838	:			8,116			8,116		1,304	5,123	34,381			34,381
	LAKEVIEW	126,703	32,279	33,161				8,314	932		9,246		2,334		44,741			44,741
	MAHTOWA	181,075	54,853	57,533	301	175		17,700			17,700		4,293	4,504	84,506			84,506
	MOOSE LAKE	420,143	63,304	62,853				55,638			55,638	1,641	3,920	795	124,847			124,847
	PERCH LAKE	573,248	142,825	142,760)			26,102	3,997		30,099		11,606	3,224	187,689			187,689
	SILVER	143,726	23,798	23,301				14,642			14,642	544	683		39,170			39,170
	SILVER BROOK	1,028,667	96,139	95,601				11,338			11,338	955	5,447	28	113,369	103,000		216,369
	SKELTON	126,631	19,145	20,075	·			30,715			30,715	2,146	2,577	1,070	56,583			56,583
	SPLIT ROCK	91,675	23,500	23,265	·	88		14,430			14,430		1,429	1,290	40,502			40,502
	THOMSON	2,270,889	425,360	419,700	116,680	36,991		317,825	6,899		324,724	140,172	31,352	6,496	1,076,115	74,201	435,701	1,586,017
	TWIN LAKES	1,424,776	294,028	295,142	30,000		193,516	37,531			231,047	116,063	37,005	38,795	748,052	144,100	10,500	902,652
	WRENSHALL	124,440	30,666	17,507				12,803			12,803		53	343	30,706			30,706
	County Total	8,028,685	1,408,799	1,402,642	153,201	37,310	193,516	719,308	11,926		924,750	270431	118,770	69,332	2,976,436	321,301	464,564	3,762,301
CA	ARVER																	
	BENTON	846,299	58,761	72,508		115		39,034			39,034	4	7,258	9,794	128,713			128,713
	CAMDEN	777,418	70,277	113,995			16,581	83,694	383	7,394	108,052	8,517	2,138	1,719	241,550			241,550
	CHASKA	171,544	7,383	8,609				791			791		2,196	111	11,707			11,707
	DAHLGREN	1,360,510	134,302	166,488		485		45,001	1,779		46,780	6,272	8,144	8,259	240,696			240,696
	HANCOCK	289,375	46,983	52,042		254		19,874	162		20,036	8,266	4,500	1,300	87,604			87,604
				-	-			-			-							

							INTE	RGOVEF	KNMENTA	AL REVEN	NUES							Total
	Name of Town	Taxable Tax Capacity	Tax Levy Payable 2001	Taxes	Assess-	Licenses and Permits	Federal Grants	State Grants	County Grants	Local Units Grants	Total	Charges for Services	Interest Earnings	All Other Revenues	Total Revenues	Borrowing	Transfers In	Revenues & Other Sources
	HOLLYWOOD	869,718	110,392	120,435	51,650	250	12,381	69,761			82,142		8,017	45,838	308,332			308,332
	LAKETOWN	2,030,188	225,238	278,432	188,388	3,861		96,177	2,852		99,029	164,195	56,579	19,493	809,977		55,000	864,977
	SAN FRANCISCO	858,449	78,209	78,273		364	1,266	36,299			37,565	90	5,588		121,880			121,880
	WACONIA	1,321,861	119,058	134,287		195		62,431	1,806		64,237	2,765	20,676	16,418	238,578		77,961	316,539
	WATERTOWN	1,562,725	125,808	189,364	54,461	340		43,437			43,437	17,093	4,900	1,237	310,832		100,000	410,832
	YOUNG AMERICA	663,885	53,212	66,751		890		64,099	1,522		65,621	1,752	11,068	3,395	149,477			149,477
	County Total	10,751,972	1,029,623	1,281,184	307,102	6,754	30,228	560,598	8,504	7,394	606,724	208954	131,064	107,564	2,649,346		232,961	2,882,307
C	CASS																	
	ANSEL	37,602	542	537				16,866	5,554		22,420		850	11	23,818			23,818
	BARCLAY	220,898	22,353	28,774		34		14,773			14,773		6,427	20,167	70,175			70,175
	BECKER	166,500	28,566	28,736	;			22,464	2,089		24,553		4,871	503	58,663	22,996		81,659
	BEULAH	75,918	4,022	4,018				12,587			12,587		251		16,856			16,856
21	BIRCH LAKE	843,760	100,737	105,497		4		18,690			18,690		2,400		126,591			126,591
	BLIND LAKE	103,168	8,808	8,561				2,707	18,297		21,004		1,597	712	31,874		8,000	39,874
	BOY LAKE	219,893	29,157	28,865		167	869	14,148	4,211		19,228		5,313	32	53,605		2,782	56,387
	BOY RIVER	28,810	3,580	3,544			2,073	2,293	1,531		5,897		187		9,628			9,628
	BULL MOOSE	48,034	4,641	4,595	·			3,779	3,537	1,221	8,537		442	325	13,899			13,899
	BUNGO	41,353	19,806	20,322		50		10,935			10,935	16			31,323			31,323
	BYRON	44,651	4,211	4,169				28,635	5,240		33,875		2,561	1,929	42,534			42,534
	CROOKED LAKE	1,149,036	118,626	118,430	758	201		24,672			24,672	15,369	300	28,858	188,588		20,000	208,588
	DEERFIELD	83,471	4,910	4,861				5,289	12,902		18,191		11,166	281	34,499			34,499
	FAIRVIEW	1,398,014	90,787	91,116	;			23,494	1,505		24,999		2,266	520	118,901	161,500		280,401
	GOULD	113,244	7,487	8,230		38		4,970			4,970		444	213	13,895			13,895
	HIRAM	1,012,920	68,423	70,672		4		23,057			23,057		2,328	101	96,162			96,162
	HOME BROOK	83,801	23,133	22,902				9,754	2,846		12,600		351	124	35,977			35,977
	INGUADONA	236,163	18,636	18,450)			7,512	4,138		11,650	382	1,598		32,080			32,080
	KEGO	812,497	31,086	32,272			1,177	10,225			11,402		12,320	3,057	59,051			59,051
	LEECH LAKE	435,260	42,246	41,823			651	11,511	5,078		17,240		2,688	280	62,031			62,031
	LIMA	29,486	3,428	3,678				1,237	2,938		4,175		266		8,119			8,119
	LOON LAKE	193,475	52,190	51,668	10,111			18,344			18,344	6	3,020	1,331	84,480			84,480
	MAPLE	100,127	48,899	48,431		1,615		25,178			25,178	5,459	516		81,199			81,199
	MAY	248,406	77,304	78,368				36,102			36,102		8,144	2,937	125,551			125,551
	MCKINLEY	51,273	8,409	8,325	·			20,159	6,889		27,048		665	437	36,475			36,475
	MEADOW BROOK	71,220	30,227	29,925	i			20,468	33,420		53,888		1,651	4	85,468			85,468

INTERGOVERNMENTAL REVENUES

							INTE	RGOVEI	KNMENT A	AL REVEN	UES							Total
	Name of Town	Taxable Tax Capacity	Tax Levy Payable 2001	Taxes	Special Assess- ments	Licenses and Permits	Federal Grants	State Grants	County Grants	Local Units Grants	Total	Charges for Services	Interest Earnings	All Other Revenues	Total Revenues	Borrowing	Transfers In	Revenues & Other Sources
	MOOSE LAKE	42,290	7,933	7,384				15,579			15,579	8	464	50	23,485			23,485
	OTTER TAIL PENINSULA	298,775	45,324	44,871				12,879	6,067		18,946	3,172	4,711	1,745	73,445		24,058	97,503
	PIKE BAY	746,043	85,273	88,613				11,989			11,989	546	1,005	13,422	115,575			115,575
	PINE LAKE	456,649	29,527	31,395			1,574	10,062			11,636	6	2,045	69	45,151			45,151
	PINE RIVER	430,335	125,352	123,194				24,793			24,793		454	1,261	149,702	30,000	11,522	191,224
	PONTO LAKE	821,356	74,916	76,268				20,990			20,990	4	3,110	5,420	105,792		122	105,914
	POPLAR	49,820	7,648	7,572				19,308	8,596		27,904		520	8,738	44,734			44,734
	POWERS	739,186	68,641	71,320				39,266			39,266	254	3,401	1,055	115,296		21,655	136,951
	REMER	82,966	10,956	10,996		50		5,497			5,497		43		16,586			16,586
	ROGERS	184,213	14,258	16,785				8,420			8,420	227	964	722	27,118		10,080	37,198
	SALEM	34,370	2,956	2,834			2,051	2,512			4,563	470	556	53	8,476			8,476
	SHINGOBEE	2,138,721	265,971	263,966	36,650	382	3,221	64,542	10,395		78,158	14,609	10,230	1,355	405,350		49,122	454,472
	SLATER	136,581	10,693	10,631				4,306	7,514		11,820		395		22,846			22,846
	SMOKEY HOLLOW	59,577	7,256	7,361				3,714	6,627		10,341		773	2,846	21,321			21,321
22	SYLVAN	1,215,010	395,984	399,387	5,165	22		56,256	200		56,456	2,254	9,236	25,041	497,561		72,574	570,135
	THUNDER LAKE	774,365	37,928	37,549				21,884	9,360		31,244	1,095	317		70,205			70,205
	TORREY	126,026	7,291	7,418				10,987			10,987		907		19,312			19,312
	TRELIPE	267,673	13,445	13,311				5,915	34,196		40,111	4	5,627	7,603	66,656		13,069	79,725
	TURTLE LAKE	871,698	79,542	80,989			1,204	15,690	6,933		23,827	4	426	1,358	106,604			106,604
	WABEDO	1,044,748	69,382	68,688	586			17,133	8,486		25,619	3,965	753	2,301	101,912		19,162	121,074
	WALDEN	155,476	18,845	17,223				20,589			20,589	3,754	319		41,885			41,885
	WILKINSON	153,798	22,172	24,970				7,680	638		8,318		7,065	2,210	42,563			42,563
	WILSON	259,177	59,999	53,005				6,853			6,853	5,726		1,808	67,392		5,000	72,392
	WOODROW	1,695,491	122,042	126,563		4		37,321			37,321	300	13,666	157	178,011			178,011
	County Total	20,633,324	2,435,548	2,459,062	53,270	2,571	12,820	834,014	209,187	1,221	1,057,242	57630	139,609	139,036	3,908,420	214,496	257,146	4,380,062
CH	IIPPEWA																	
	BIG BEND	204,779	16,925	16,756				25,351	12,813		38,164		271		55,191			55,191
	CRATE	352,576	48,627	44,748		4		33,194			33,194		775		78,721			78,721
	GRACE	261,145	26,041	25,951		10		34,526			34,526		2,110		62,597			62,597
	GRANITE FALLS	288,088	27,437	27,163				20,733	918		21,651		562		49,376			49,376
	HAVELOCK	300,507	29,642	29,839				56,938			56,938		2,886	5	89,668			89,668
	KRAGERO	140,912	19,914	14,281		52	49,274	42,269			91,543		213		106,089			106,089
	LEENTHROP	329,199	25,753	25,568				31,232	25		31,257		2,994		59,819			59,819
	LONE TREE	373,350	29,241	28,842			9,662	46,102			55,764		7,458	112	92,176			92,176
			,				,						<i>, , , , , , , , , ,</i>					

[2] Incomplete report submitted.

							INTE	RGOVEF	RNMENTA	AL REVEN	IUES							Total
	Name of Town	Taxable Tax Capacity	Tax Levy Payable 2001	Taxes	Special Assess- ments	Licenses and Permits	Federal Grants	State Grants	County Grants	Local Units Grants	Total	Charges for Services	Interest Earnings	All Other Revenues	Total Revenues	Borrowing	Transfers In	Revenues & Other Sources
	LOURISTON	322,552	28,201	28,147				31,671			31,671		409	114	60,341			60,341
	MANDT	234,841	48,655	47,643				61,342			61,342		4,198	1,560	114,743			114,743
	RHEIDERLAND	380,834	39,637	38,930				46,918			46,918		602	150	86,600			86,600
	ROSEWOOD	302,702	21,466	21,565				35,363			35,363	4	2,694	744	60,370			60,370
	SPARTA	547,568	78,296	78,147	3,738	443		45,210			45,210	50	2,858	17,807	148,253		151,889	300,142
	STONEHAM	379,043	32,685	32,328				24,148			24,148		1,330	10	57,816			57,816
	TUNSBERG	192,732	28,150	27,868				22,857	9,825		32,682		1,699		62,249			62,249
	WOODS	428,927	63,690	63,509				34,655			34,655		5,011	2,564	105,739			105,739
	County Total	5,039,755	564,360	551,285	3,738	509	58,936	592,509	23,581		675,026	54	36,070	23,066	1,289,748		151,889	1,441,637
CI	HISAGO																	
	AMADOR	454,289	86,265	89,571	9,141			48,091			48,091		854	35,444	183,101			183,101
	CHISAGO LAKE	3,176,769	278,254	280,542		3,067	6,020	70,638			76,658	5,048	12,287	13,383	457,050	100,000	15,325	572,375
23	FISH LAKE	922,578	143,877	143,169				24,573			24,573	48,735	3,882		220,359			220,359
	FRANCONIA	1,038,639	177,015	177,030		904		47,117			47,117	160	2,793	5,962	233,966			233,966
	LENT	2,394,094	604,174	597,509		39,900		82,204			82,204	75,601	2,588	246,276	1,044,078			1,044,078
	NESSEL	1,167,697	180,245	178,443				71,330			71,330	19,357	1,245	7,199	277,574			277,574
	RUSHSEBA	453,491	85,578	84,723				29,900	14,982		44,882		8,225		137,830			137,830
	SHAFER	536,077	116,286	116,006				36,078			36,078	3,103	6,794	3,000	164,981	127,171		292,152
	SUNRISE	883,288	270,790	261,576		4,650		69,747			69,747	704	859	22,144	359,680			359,680
	WYOMING	3,781,913	463,738	483,993	105,649	147,218		132,144			132,144	56,974	27,680	2,427	956,085	420,000		1,376,085
	County Total	14,808,835	2,406,222	2,412,562	180,855	195,739	6,020	611,822	14,982		632,824	209682	67,207	335,835	4,034,704	647,171	15,325	4,697,200
CI	LAY																	
	ALLIANCE	286,510	23,540	23,305			988	14,236	897		16,121		1,129		40,555			40,555
	BARNESVILLE	224,582	30,680	30,683				17,473	897		18,370		1,686	154	50,893		164,345	215,238
	CROMWELL	216,690	35,837	38,878				42,361			42,361		1,276	6	82,521			82,521
	EGLON	211,452	30,072	30,714			26,150	23,873			50,023		1,169	10	81,916			81,916
	ELKTON	162,414	18,895	22,550		129	19,834	33,842			53,676	2	118	37	76,512			76,512
	ELMWOOD	360,268	19,988	11,187			20,397	12,518			32,915		21,414	62	65,578			65,578
	FELTON	220,145	21,700	23,109			11,889	15,693			27,582		694		51,385			51,385
	FLOWING	210,369	13,722	13,659				11,637	897		12,534		3,424	2	29,619			29,619
	GEORGETOWN	281,804	25,898	26,571				25,720	897		26,617		1,036		54,224			54,224

							INTE	RGOVEF	RNMENTA	AL REVEN	NUES							Total
	Name of Town	Taxable Tax Capacity	Tax Levy Payable 2001	Taxes	Special Assess- ments	Licenses and Permits	Federal Grants	State Grants	County Grants	Local Units Grants	Total	Charges for Services	Interest Earnings	All Other Revenues	Total Revenues	Borrowing	Transfers In	Revenues & Other Sources
	GLYNDON	419,516	19,251	19,900			2,185	10,772			12,957		8,110	4	40,971			40,971
	GOOSE PRAIRIE	130,093	20,503	21,285			6,187	17,455			23,642	4	469	3,742	49,142			49,142
	HAGEN	73,107	9,121	9,111				18,899	6,418		25,317	4	4,411	1,064	39,907			39,907
	HAWLEY	229,256	22,291	25,520			27,083	22,683			49,766	200	533		76,019			76,019
	HIGHLAND GROVE	254,941	29,405	28,202	187			25,008	412		25,420		159	64	54,032			54,032
	HOLY CROSS [1]	256,553	22,117															
	HUMBOLDT	153,217	23,769	24,120		19	17,656	19,462	897		38,015	4	1,341	186	63,685		590	64,275
	KEENE	104,815	12,757	12,629				14,212	3,220		17,432		539	466	31,066			31,066
	KRAGNES	356,156	26,726	26,162		56		17,188			17,188		1,584	5	44,995			44,995
	KURTZ	338,862	39,569	22,357		100		15,122			15,122		4,115	733	42,427			42,427
	MOLAND	342,802	15,978	16,558				9,691			9,691		1,347		27,596			27,596
	MOORHEAD	359,615	18,085	17,978				14,078			14,078		5,662	1,407	39,125			39,125
	MORKEN	284,011	19,889	21,023				31,732	750		32,482		3,372	656	57,533			57,533
	OAKPORT	901,126	109,288	108,068	497,363		17,215	41,618	897		59,730	6,028	37,375	3,829	712,393			712,393
24	PARKE	219,329	41,034	40,624		6	5,916	14,466	9,175		29,557		517	903	71,607			71,607
-	RIVERTON	285,412	26,184	28,819	1,595	14	27,376	20,536	3,359		51,271		4,444	52	86,195			86,195
	SKREE	95,484	30,335	30,031			20,923	19,802	6,190		46,915		2,847	7	79,800			79,800
	SPRING PRAIRIE	185,330	16,148	15,986			2,386	17,280			19,666		1,487	1,780	38,919			38,919
	TANSEM	111,713	20,115	19,914				15,004	10,265		25,269		1,166	315	46,664			46,664
	ULEN	135,757	28,250	27,475			54,067	19,747	897		74,711		113	751	103,050			103,050
	VIDING	299,151	41,755	41,331				18,102	7,604		25,706		214		67,251			67,251
	County Total	7,710,480	812,902	777,749	499,145	324	260,252	580,210	53,672		894,134	6242	111,751	16,235	2,305,580		164,935	2,470,515
С	CLEARWATER																	
	BEAR CREEK	87,779	17,968	20,268			22,437	8,584	714		31,735			144	52,147			52,147
	CLOVER	37,503	2,442	2,418				4,888	1,818		6,706		938	770	10,832			10,832
	COPLEY	283,452	38,963	39,963				17,795			17,795	12,063	470		70,291			70,291
	DUDLEY	267,199	14,622	14,476				10,646	5,024		15,670		136	56	30,338			30,338
	EDDY	83,722	20,407	20,651			2,610	20,725	942		24,277		374		45,302			45,302
	FALK	67,060	9,602	9,506				20,499	2,760		23,259		137	76	32,978			32,978
	GREENWOOD	42,128	8,485	8,343	6,539			9,267			9,267		1,311	4	25,464			25,464
	HANGAARD	33,514	4,941	3,113				6,799			6,799	1,743	552		12,207			12,207
	HOLST	259,769	33,530	33,162				19,092	561		19,653	60	1,695	3,051	57,621			57,621
	ITASCA	141,403	14,267	16,422		31		8,079	10,261		18,340		339	7	35,139			35,139
	LA PRAIRIE	59,960		19,573		37							8,782	261	28,653			28,653

							INTE	RGOVEF	RNMENTA	L REVEN	UES							Total
Name of	of Town	Taxable Tax Capacity	Tax Levy Payable 2001	Taxes	Special Assess- ments	Licenses and Permits	Federal Grants	State Grants	County Grants	Local Units Grants	Total	Charges for Services	Interest Earnings	All Other Revenues	Total Revenues	Borrowing	Transfers In	Revenues & Other Sources
LEON		2,129,685	71,430	71,389				4,643			4,643	19,744	7,074	2,867	105,717			105,717
MINERV	VA	70,973	5,931	4,884				12,477			12,477	3,000	159	20	20,540			20,540
MOOSE (E CREEK	98,296	12,389	14,087				5,768			5,768				19,855			19,855
NORA		158,099	16,927	18,157				19,143	5,233		24,376		1,064	554	44,151			44,151
PINE LA	AKE	409,609	36,435	36,414		25		13,861			13,861	1,191	3,133		54,624			54,624
POPPLE	Ξ	155,211	35,130	34,007		24	952	13,712	5,934		20,598	2	1,353	1,660	57,644			57,644
RICE		52,608	6,808	7,541		12		7,781			7,781		588		15,922			15,922
SHEVLIN	IN	781,704	49,995	49,904				9,000			9,000		3,108		62,012			62,012
SINCLAI	AIR	96,835	21,970	23,458				13,235	3,014		16,249		993	69	40,769			40,769
WINSOR	R	160,614	27,380	25,895				13,319			13,319		413	4	39,631			39,631
Count	nty Total	5,477,123	449,622	473,631	6,539	129	25,999	239,313	36,261		301,573	37803	32,619	9,543	861,837			861,837
соок																		
ה LUTSEN	N	1,557,119	47,640	59,212				20,239			20,239		5,382	5,915	90,748			90,748
SCHROE	EDER	530,629	779	771				72,628	4,473	80,000	157,101	31	3,425	2,349	163,677		74,617	238,294
TOFTE		566,122	68,841	69,470				14,007	50,000		64,007	401		750	134,628			134,628
Count	nty Total	2,653,870	117,260	129,453				106,874	54,473	80,000	241,347	432	8,807	9,014	389,053		74,617	463,670
COTTONW	WOOD																	
AMBOY	Ŷ	341,673	27,389	27,467				30,838			30,838		1,049	2,767	62,121			62,121
AMO		511,298	40,081	40,290				20,019			20,019	4	534	4,281	65,128			65,128
ANN [1]]	300,491	27,706															
CARSON	N	336,248	33,941	34,157				29,781			29,781		2,219		66,157			66,157
DALE [1]	1]	430,871	29,148															
DELTON	N	344,674	14,445	14,448				23,235			23,235		1,954	158	39,795			39,795
GERMAN	ANTOWN	248,534	30,833	30,175				25,453			25,453	2	1,207	6	56,843			56,843
GREAT E	BEND	306,552	33,822	34,373		25	108	31,140			31,248	246	1,041	344	67,277		20,000	87,277
	ATER	309,593	21,501	21,286				26,885			26,885		2,822	1,857	52,850			52,850
HIGHWA		505,555	21,001	,														
HIGHWA LAKESIE		573,653	26,101	29,149				16,972			16,972		1,409	3,206	50,736			50,736
	IDE							16,972 23,496			16,972 23,496		1,409 2,175	3,206 87	50,736 63,695			50,736 63,695
LAKESIE MIDWAY	IDE	573,653	26,101	29,149														
LAKESIE MIDWAY	IDE AY FAIN LAKE	573,653 440,462	26,101 38,593	29,149 37,937				23,496			23,496		2,175	87	63,695			63,695

INTERGOVERNMENTAL REVENUES

Name of Southbe	f Town	Taxable Tax	Tax Levy		Special	Licenses				т I								Total
		Capacity	Payable 2001	Taxes	Assess- ments	and Permits	Federal Grants	State Grants	County Grants	Local Units Grants	Total	Charges for Services	Interest Earnings	All Other Revenues	Total Revenues	Borrowing	Transfers In	Revenues & Other Sources
SPRINGFI	ROOK	216,006	21,189	21,617				18,866			18,866		3,119	10,908	54,510			54,510
	TELD	314,665	28,434	31,858			22	34,178			34,200	150	2,362		68,570			68,570
STORDEN	N	301,230	32,111	33,494	610			32,080			32,080		1,050		67,234			67,234
WESTBRO	OOK	523,685	38,553	38,284				21,955	42,196		64,151	90	1,593	1,555	105,673			105,673
Count	ty Total	6,617,433	537,216	491,956	610	25	130	419,668	42,196		461,994	40414	30,890	25,303	1,051,192		20,000	1,071,192
CROW WIN	NG																	
BAY LAK	KE	2,492,175	162,044	154,995		1,705		66,697	1,500		68,197	1,906	3,405	2,929	233,137			233,137
CENTER		564,818	56,805	53,727		213		27,906			27,906	4	4,630	2,269	88,749		18,000	106,749
CROW W	/ING	496,561	98,278	97,295		10		113,689			113,689	154	3,614	3,242	218,004		111,615	329,619
DAGGET	T BROOK	191,543	40,579	39,822				27,992			27,992		2,309	35	70,158			70,158
DEERWO	DOD	1,186,991	165,452	141,261				82,085			82,085	621	3,727	465	228,159			228,159
FAIRFIEL	LD	290,963	62,844	62,133	9,332	125		23,351			23,351	853	8,549	46	104,389			104,389
26 FORT RIP	PLEY	394,232	61,557	61,522				24,804	4,456		29,260	23	746	141	91,692			91,692
GAIL LAK	KE	77,672	7,456	8,105				5,965			5,965		3,083	12	17,165			17,165
GARRISO	ON	766,758	99,532	98,537	6,097			38,432			38,432		3,381	4,404	150,851			150,851
IDEAL		4,334,489	369,809	410,270				90,823		6,000	96,823	45,117	13,828	21,101	587,139		170,814	757,953
IRONDAL	LE	767,955	259,252	218,847	3,980			112,326	548		112,874	4,672	641	4,817	345,831			345,831
JENKINS	5	756,926	70,388	68,968				9,130			9,130	284	3,178		81,560			81,560
LAKE ED	OWARD	2,217,726	321,803	323,011				28,596			28,596		10,938	48,669	411,214			411,214
LITTLE P	PINE	88,384	14,659	17,822				21,016			21,016	4	3,401	11	42,254			42,254
LONG LA	AKE	614,619	85,322	84,469	3,750	13	31,049	40,849	17,735		89,633	236	2,692	124	180,917			180,917
MAPLE G	GROVE	533,639	75,030	77,253				29,191			29,191		412	1,546	108,402			108,402
MISSION	1	1,363,414	184,002	157,584				71,275	2,500		73,775	71,496	4,195	27,898	334,948		52,746	387,694
NOKAY L	LAKE	361,748	58,866	59,394		106		41,945			41,945	256	5,991		107,692			107,692
OAK LAW	WN	993,522	188,266	186,350	3,338	31		43,524			43,524	670	3,811	1,054	238,778			238,778
PELICAN	1	1,104,228	176,328	176,510				26,770			26,770	1,790	2,302	18	207,390		92,601	299,991
PERRY LA	AKE	151,970	16,959	8,831		46		3,906			3,906		2,732		15,515		4,571	20,086
PLATTE I	LAKE	139,192	30,039	25,948				17,993			17,993		191		44,132			44,132
RABBIT I	LAKE	221,602	39,105	32,132				26,858			26,858		292	3,623	62,905			62,905
ROOSEVE	ELT	540,378	78,922	78,577		156		35,966	2,000		37,966	6,778	252	1,727	125,456		20,000	145,456
ROSS LAI	KE	352,130	42,131	44,955				18,442			18,442	2,177	25,964	718	92,256		10,500	102,756
SIBLEY		951,607	181,131	183,373		17,929		28,844			28,844	1,089	2,023		233,258	70,000	60,358	363,616
ST. MATH	HIAS	177,434	36,375	37,939		1,100		32,239			32,239		724	2	72,004			72,004
TIMOTHY	Y	277,286	20,365	21,369				17,490	1,154		18,644		1,874	4	41,891			41,891

[2] Incomplete report submitted.

							INTE	RGUVEI	KINIMEIN I A	AL REVE	NUES							T-4-1
	Name of Town	Taxable Tax Capacity	Tax Levy Payable 2001	Taxes	Special Assess- ments	Licenses and Permits	Federal Grants	State Grants	County Grants	Local Units Grants	Total	Charges for Services	Interest Earnings	All Other Revenues	Total Revenues	Borrowing	Transfers In	Total Revenues & Other Sources
	WOLFORD	277,751	70,206	59,637				23,209			23,209	122	602	2,368	85,938			85,938
	County Total	22,687,713	3,073,505	2,990,636	26,497	21,434	31,049	1,131,313	29,893	6,000	1,198,255	138252	119,487	127,223	4,621,784	70,000	541,205	5,232,989
DA	кота																	
	CASTLE ROCK	1,546,834	272,886	299,016		46,351	12,000	33,212			45,212		16,247	3,396	410,222			410,222
	DOUGLAS	756,523	129,345	125,524		24,534		22,230			22,230	723	1,202	12,498	186,711			186,711
	EMPIRE	1,480,039	458,925	401,085		148,304		87,106			87,106	297,208	6,554	18,779	959,036		10,944	969,980
	EUREKA	1,758,982	252,385	268,333		23,409		47,973			47,973		15,456	2,584	357,755			357,755
	GREENVALE	830,999	70,131	68,821	3,427	27,911		31,681			31,681		1,910		133,750			133,750
	HAMPTON	933,618	74,114	80,431		22,955		20,218			20,218	3,086	539	2,842	130,071	30,000		160,071
	MARSHAN	1,399,829	220,017	230,964	22,317	5,425		47,053	1,836		48,889	1,932	13,480	930	323,937			323,937
	NININGER	904,190	109,490	132,920	1,918	14,400		14,165			14,165	1,350	2,997	80,400	248,150			248,150
	RANDOLPH	668,536	42,862	44,291		21,617		10,867	477		11,344	704	1,436		79,392			79,392
27	RAVENNA	2,033,678	200,406	235,594	84,604	55,763		29,853			29,853	1,029	17,408	26,217	450,468	166,000	36,330	652,798
	SCIOTA	319,159	26,830	34,198		37,939		8,051			8,051	250	892	4	81,334			81,334
	VERMILLION	1,181,089	158,944	140,433	2,688	24,871		83,662			83,662		10,184	3,129	264,967			264,967
	WATERFORD	559,964	88,581	98,922	508	13,162	941	9,515	424		10,880	1,632	187	6,278	131,569	19,600		151,169
	County Total	14,373,440	2,104,916	2,160,532	115,462	466,641	12,941	445,586	2,737		461,264	307914	88,492	157,057	3,757,362	215,600	47,274	4,020,236
DC	DDGE																	
	ASHLAND	489,618	36,024	35,481				42,451			42,451	1,623	2,371	725	82,651			82,651
	CANISTEO	543,074	76,152	75,605				44,802			44,802	3,161	818	286	124,672			124,672
	CLAREMONT	521,924	64,805	65,756			8,919	28,500			37,419	11,770	1,815	284	117,044			117,044
	CONCORD	494,025	68,971	63,562		160		62,045			62,045	11,924	3,577	1,324	142,592			142,592
	ELLINGTON	436,141	36,980	36,971				55,564			55,564	6,028	5,165		103,728	9,785		113,513
	HAYFIELD	459,007	17,259	19,989	1,250			26,916			26,916		4,036	1,305	53,496			53,496
	MANTORVILLE	1,231,681	172,901	174,072	4,102			55,253			55,253	4	2,696	9,274	245,401			245,401
	MILTON	468,158	128,871	130,675			1,816	47,568			49,384		7,541	23,728	211,328			211,328
	RIPLEY	429,537	30,132	37,288	238			18,562			18,562		960	4,368	61,416	19,500		80,916
	VERNON	490,679	45,707	56,227				52,507		63	52,570	4,293	3,261	93	116,444			116,444
	WASIOJA	644,115	66,489	65,474				51,144			51,144	5,394	2,580	1,348	125,940			125,940
	WASIOJA	044,115	00,407	05,474				51,144			51,144	5,574	2,500	1,546	125,740			1

								KGO VEI	KNMENT A	IL KEVEI	ULS							T-4-1
	Name of Town	Taxable Tax Capacity	Tax Levy Payable 2001		Assess-	Licenses and Permits	Federal Grants	State Grants	County Grants	Local Units Grants	Total	Charges for Services	Interest Earnings	All Other Revenues	Total Revenues	Borrowing	Transfers In	Total Revenues & Other Sources
	WESTFIELD	475,131	61,992	77,195	6,321			61,947	5,250		67,197	4		4,232	154,949			154,949
	County Total	6,683,090	806,283	838,295	11,911	160	10,735	547,259	5,250	63	563,307	44201	34,820	46,967	1,539,661	29,285		1,568,946
DC	DUGLAS																	
	ALEXANDRIA	3,806,440	457,179	480,281	55,624	325	3,532	168,200			171,732	5,631	14,339	14,151	742,083		50,000	792,083
	BELLE RIVER	169,838	24,498	22,147				37,485			37,485		2,076	1,092	62,800		10,000	72,800
	BRANDON	534,398	71,460	73,870	921			24,177	126		24,303		9,148	3,667	111,909	25,000		136,909
	CARLOS	2,377,311	161,403	162,023				64,517			64,517	1,206	2,590	2,292	232,628			232,628
	EVANSVILLE	187,371	34,980	33,769				15,578			15,578		1,651	2,017	53,015			53,015
	HOLMES CITY	488,270	68,085	68,342				40,592			40,592	1,922	1,574		112,430			112,430
	HUDSON	618,059	109,763	106,347	5,660			29,575			29,575	3,944	5,729	34	151,289			151,289
	IDA	1,269,677	121,152	121,396			7,265,01	42,405			7,307,420	560	15,744	25,595	7,470,715		780,527	8,251,242
	LA GRAND	3,282,608	584,646	587,531	29,111	65	40,224	138,400			178,624	1,840	18,847	40,080	856,098			856,098
28	LAKE MARY	732,806	128,174	113,633	190,915	70	218,217	33,071			251,288	2,793	14,522		573,221			573,221
	LEAF VALLEY	501,232	46,433	47,082	5,724			37,360			37,360	7,326	2,341	9,712	109,545			109,545
	LUND	182,585	30,990	31,764				21,213			21,213		1,189	1,312	55,478			55,478
	MILLERVILLE	236,224	47,039	54,046				32,443	1,570		34,013		1,182		89,241			89,241
	MILTONA	1,046,629	112,481	114,750				47,131			47,131	745	20,103	1,087	183,816			183,816
	MOE	621,383	152,394	149,567				36,193			36,193	4,898	5,891	132,703	329,252			329,252
	ORANGE	191,186	23,187	26,074	4			21,893			21,893		1,045	1,335	50,351			50,351
	OSAKIS	392,009	38,241	37,239				37,016			37,016		6,146	7,061	87,462			87,462
	SOLEM	157,493	12,091	22,243				13,161			13,161		2,157	237	37,798			37,798
	SPRUCE HILL	151,199	19,299	19,285			6,491	28,904			35,395	2,463	1,836	486	59,465			59,465
	URNESS	201,741	26,091	26,859			4,760	28,365	721		33,846	1,624	1,183	184	63,696	30,000	60,739	154,435
	County Total	17,148,459	2,269,586	2,298,248	287,959	460	7,538,23	897,679	2,417		8,438,335	34952	129,293	243,045	11,432,292	55,000	901,266	12,388,558
FA	RIBAULT																	
	BARBER	400,981	65,608	65,610				30,981	636		31,617	4	4,142		101,373			101,373
	BLUE EARTH CITY	401,754	52,031	52,318				36,451	17,564		54,015			44,340	150,673			150,673
	BRUSH CREEK	343,429	42,609	39,151				24,384	3,926		28,310	4	2,879	40	70,384			70,384
	CLARK	420,930	49,880	49,470				47,282			47,282	4	6,604	941	104,301			104,301
	DELAVAN	385,340	73,962	72,336				24,757			24,757	1,059		15,222	113,374			113,374

							INTE	RGOVEF	KNMENT?	AL REVEN	NUES							Total
	Name of Town	Taxable Tax Capacity	Tax Levy Payable 2001	Taxes	Special Assess- ments	Licenses and Permits	Federal Grants	State Grants	County Grants	Local Units Grants	Total	Charges for Services	Interest Earnings	All Other Revenues	Total Revenues	Borrowing	Transfers In	Revenues & Other Sources
	ELMORE	359,723	56,761	57,172		510	4,912	21,128			26,040	4	7,825		91,551			91,551
	EMERALD	405,195	51,131	50,978				27,433			27,433		4,433	1,530	84,374			84,374
	FOSTER	358,567	31,385	31,531				25,112			25,112	4	1,604	623	58,874			58,874
	JO DAVIESS	431,689	63,290	79,898				11,110			11,110	4	746		91,758			91,758
	KIESTER	370,867	27,515	27,663				33,603			33,603		1,809	627	63,702			63,702
	LURA	371,250	43,867	43,672				29,267	470		29,737		450	4	73,863			73,863
	MINNESOTA LAKE	346,612	45,884	45,458				20,392			20,392		201	688	66,739			66,739
	PILOT GROVE	383,172	39,459	39,952				20,444	27,962		48,406		147		88,505			88,505
	PRESCOTT	434,665	52,173	52,052				26,949			26,949		1,094	8	80,103			80,103
	ROME	391,364	37,117	36,961				26,375			26,375			254	63,590			63,590
	SEELY	402,118	43,557	42,943				36,455	482		36,937		2,944	1,163	83,987			83,987
	VERONA	444,892	70,640	71,665		12		33,165			33,165		1,151	2	105,995			105,995
	WALNUT LAKE	395,243	24,149	24,149				29,823			29,823	1,575	3,140	7,000	65,687			65,687
	WINNEBAGO	374,946	45,447	45,198				34,584			34,584		10,625	4	90,411			90,411
29	County Total	7,842,075	956,545	966,868		522	4,912	571,072	51,040		627,024	2658	58,566	72,446	1,728,084			1,728,084
F	ILLMORE																	
	AMHERST	238,589	39,076	38,149				50,232			50,232	1,248	2,814		92,443			92,443
	ARENDAHL	246,271	59,109	55,506			1,422	51,045			52,467	1,798	449	1,233	111,453			111,453
	BEAVER	313,879	55,665	53,769				49,922		4	49,926	781	6,284	2,428	113,188			113,188
	BLOOMFIELD	326,473	51,283	44,969				40,351	10,163		50,514		4,091	4	99,578			99,578
	BRISTOL	296,288	58,428	54,428				65,721			65,721	2,722	3,793	93	126,757		45,000	171,757
	CANTON	303,305	61,643	51,388				36,532			36,532		1,201	1,398	90,519			90,519
	CARIMONA	212,288	33,181	43,693				75,010			75,010		7,235	1,147	127,085		122,400	249,485
	CARROLTON	228,816	49,769	50,188			53,463	56,811			110,274	7,288	4,637	174	172,561			172,561
	CHATFIELD	280,663	36,803	37,002			45,857	39,458			85,315	4	850		123,171			123,171
	FILLMORE	260,794	53,047	52,840			51,177	47,999			99,176	480	10,006		162,502			162,502
	FORESTVILLE	234,858	54,650	53,853		81		65,075			65,075		2,308		121,317			121,317
	FOUNTAIN	258,606	31,635	32,225		20	850	43,452			44,302	4	6,732		83,283	9,100		92,383
	HARMONY	354,230	39,323	39,384				46,947			46,947	404	6,784	6,854	100,373			100,373
	HOLT	192,343	29,970	29,850				42,415			42,415		804	183	73,252	10,292		83,544
	JORDAN	256,753	49,512	49,868			39,672	59,226			98,898		1,425	1,606	151,797	9,526		161,323
	NEWBURG	320,231	59,057	51,959			25,247	37,756			63,003	116	101	10,340	125,519			125,519
	NORWAY	223,339	36,811	46,218				38,069	2,675		40,744	3,756	1,719	734	93,171			93,171
	PILOT MOUND	220,922	40,411	42,560				38,661			38,661	750	176	928	83,075			83,075

							INTE	KUO / EI		AL REVE	UES							T-4-1
Name	of Town	Taxable Tax Capacity	Tax Levy Payable 2001	Taxes	Special Assess- ments	Licenses and Permits	Federal Grants	State Grants	County Grants	Local Units Grants	Total	Charges for Services	Interest Earnings	All Other Revenues	Total Revenues	Borrowing	Transfers In	Total Revenues & Other Sources
PREBL	Æ	195,292	32,634	32,868			26,838	66,955	827		94,620	3,741	5	196	131,430			131,430
PREST	ON	241,527	38,032	37,648				29,155			29,155		16,704	4	83,511			83,511
SPRINC	G VALLEY	422,218	49,531	49,920)		3,846	57,716			61,562		8,208	210	119,900			119,900
SUMNE	ER	365,403	95,874	93,714			19,254	50,960			70,214		4,154	2,663	170,745			170,745
YORK		313,301	77,144	76,930)			41,474			41,474	497	5,172	821	124,894		1,495	126,389
Cour	nty Total	6,306,389	1,132,588	1,118,929		101	267,626	1,130,942	13,665	4	1,412,237	23589	95,652	31,016	2,681,524	28,918	168,895	2,879,337
FREEBOR	RN																	
ALBER	RT LEA	497,678	68,286	69,277				39,880			39,880	3,960	971	633	114,721		15,000	129,721
ALDEN	N	417,655	40,663	41,520)			16,280			16,280		3,695	218	61,713			61,713
BANCR	ROFT	775,734	125,134	124,193			16,275	37,957			54,232		1,493	1,162	181,080			181,080
BATH		527,064	51,091	50,835	i			45,047			45,047	859	2,592	427	99,760			99,760
CARLS	STON	405,386	37,875	38,922				41,582			41,582		2,118	219	82,841			82,841
SO FREEB	BORN	409,404	71,695	68,816	;		2,968	25,827			28,795	34,522	1,155	5,880	139,168			139,168
FREEM	IAN	422,369	32,203	31,096	;			19,660			19,660	3,840	371		54,967			54,967
GENEV	VA	396,800	54,697	54,697			3,555	60,749			64,304				119,001			119,001
HARTL	LAND	467,522	41,975	42,293				33,068			33,068	224	528	3,963	80,076			80,076
HAYW	ARD	552,032	60,332	65,515	i	185	3,824	19,693			23,517	6,039	1,526		96,782			96,782
LONDO	ON	382,038	33,354	32,787				43,199			43,199		375		76,361			76,361
MANC	HESTER	475,101	42,065	39,061		217		41,227			41,227		49		80,554			80,554
MANSE	FIELD	347,124	27,734	25,573		10		24,316			24,316		2,848	3,980	56,727	29,500		86,227
MOSCO	OW	357,880	46,993	48,786	;			45,383			45,383		6,237	1,037	101,443			101,443
NEWRY	Y	400,836	66,082	79,270)		9,523	9,593			19,116		1,494	1,645	101,525			101,525
NUNDA	А	372,702	40,829	41,105				9,782			9,782		771	2,821	54,479			54,479
OAKLA	AND	636,361	61,199	71,879			3,104	16,275			19,379		1,122	995	93,375			93,375
PICKEI	REL LAKE	703,662	44,873	49,373				22,567			22,567	101	165	1,065	73,271	5,000		78,271
RICELA	AND	483,391	65,248	65,248				38,465			38,465	4	4,499	4,970	113,186			113,186
SHELL	ROCK	411,157	48,438	46,509)		7,608	21,901			29,509	4,904	2,540		83,462			83,462
Cou	nty Total	9,441,896	1,060,766	1,086,755		412	46,857	612,451			659,308	54453	34,549	29,015	1,864,492	34,500	15,000	1,913,992
GOODHU	JE																	
BELLE	E CREEK	386,604	60,245	59,764			1,472	93,145			94,617		5,356	1,436	161,173			161,173
		-	-															

							INTE	RGOVEF	KNMENT?	AL REVE	NUES							Total
	Name of Town	Taxable Tax Capacity	Tax Levy Payable 2001	Taxes	Special Assess- ments	Licenses and Permits	Federal Grants	State Grants	County Grants	Local Units Grants	Total	Charges for Services	Interest Earnings	All Other Revenues	Total Revenues	Borrowing	Transfers In	Revenues & Other Sources
	CANNON FALLS	1,113,690	162,676	164,779		1,400	99	51,344			51,443	10,971	7,739	33,958	270,290			270,290
	CHERRY GROVE	441,781	68,396	83,588		100		61,350			61,350	2,091	2,424	2,929	152,482			152,482
	FEATHERSTONE	647,244	87,197	102,305	4,586	100	25,920	45,752			71,672		305	311	179,279			179,279
	FLORENCE	1,001,022	178,962	181,516	7,704	2,165	2,335	93,271		946	96,552	4,550	3,494		295,981			295,981
	GOODHUE	443,735	97,852	104,858				81,819			81,819		4,095	29	190,801			190,801
	HAY CREEK	699,822	117,577	117,825		453		39,585			39,585		2,500		160,363			160,363
	HOLDEN	456,983	69,420	69,635	·	5,282		53,511			53,511		956		129,384	10,000		139,384
	KENYON	435,017	83,676	82,568		527		48,426			48,426	8,556	8,943	1,178	150,198			150,198
	LEON	788,479	78,902	78,058		2,008		64,772			64,772	11,245	16,668	3,041	175,792		95,000	270,792
	MINNEOLA	516,329	71,961	72,802		314		74,866			74,866		776	1,526	150,284			150,284
	PINE ISLAND	472,325	58,063	60,054		210		74,205			74,205	179	13,068	30	147,746			147,746
	ROSCOE	558,829	110,302	109,268		200		57,273			57,273	254	2,185		169,180		35,000	204,180
	STANTON	891,276	96,062	110,665	1,332	923		40,136			40,136	251	10,316	960	164,583			164,583
	VASA	599,010	83,831	82,862		313		63,816	232		64,048	2,339	2,249	7,627	159,438			159,438
31	WACOUTA	601,570	29,904	34,638		660		18,407			18,407		6,783	18,007	78,495			78,495
	WANAMINGO	485,751	84,030	84,724		1,942	58,012	50,302			108,314	7,414	7,104	49	209,547			209,547
	WARSAW	474,612	131,971	131,943		974		61,003	126		61,129	4,514	3,184	14,866	216,610			216,610
	WELCH	592,326	109,960	97,997	259	2,439		48,254			48,254		7,759		156,708			156,708
	ZUMBROTA	473,755	71,191	71,191				102,934	84,359		187,293	6	824		259,314			259,314
	County Total	12,444,417	1,871,655	1,921,063	13,881	20,010	87,838	1,291,403	84,717	946	1,464,904	52370	116,153	85,951	3,674,332	10,000	130,000	3,814,332
G	RANT																	
	DELAWARE	217,292	17,869	19,155	263			9,096	522		9,618		2,143	194	31,373			31,373
	ELBOW LAKE	245,868	15,138	15,696	;			13,612			13,612		1,685	71	31,064		3,000	34,064
	ELK LAKE	195,412	15,615	20,223				29,066			29,066		763	125	50,177			50,177
	ERDAHL	289,640	34,189	35,744		12		15,372			15,372		3,878		55,006			55,006
	GORTON	243,039	15,820	14,590)			11,491			11,491		573	273	26,927			26,927
	LAND	197,582	17,329	17,517				15,186			15,186		1,219	1,014	34,936			34,936
	LAWRENCE	224,861	15,637	15,580)			15,880			15,880	299	344		32,103			32,103
	LIEN	199,480	15,969	16,083		100		17,895		1,358	19,253		1,840	175	37,451			37,451
	LOGAN	210,516	10,993	10,993				16,859			16,859	1,288	1,262	2,980	33,382			33,382
	MACSVILLE	184,580	16,823	16,805	·			8,839			8,839		661	538	26,843			26,843
	NORTH OTTAWA	228,673	21,685	17,883				13,476			13,476		471	258	32,088			32,088
	PELICAN LAKE	358,888	43,189	42,556	;	11		72,466			72,466		6,576	2,615	124,224			124,224
	POMME DE TERRE	175,544	16,512	16,834				16,938			16,938		1,881	518	36,171			36,171

							INTE	RGOVEI	RNMENTA	AL REVEN	NUES							Total
	Name of Town	Taxable Tax Capacity	Tax Levy Payable 2001	Taxes	Assess-	Licenses and Permits	Federal Grants	State Grants	County Grants	Local Units Grants	Total	Charges for Services	Interest Earnings	All Other Revenues	Total Revenues	Borrowing	Transfers In	Revenues & Other Sources
	ROSEVILLE	233,091	21,833	21,439			21,470	17,599			39,069		345	418	61,271			61,271
	SANFORD	236,791	14,247	15,871			3,907	10,060			13,967	1,615	1,110		32,563			32,563
	STONY BROOK	186,218	17,896	19,300				16,279			16,279		1,259		36,838			36,838
	County Total	3,627,475	310,744	316,269	263	123	25,377	300,114	522	1,358	327,371	3202	26,010	9,179	682,417		3,000	685,417
н	ENNEPIN																	
	HASSAN	3,148,257	320,010	361,677	274,394	26,447		99,712	10,100	5,000	114,812	99,321	115,589	6,120	998,360	452,576	265,000	1,715,936
	County Total	3,148,257	320,010	361,677	274,394	26,447		99,712	10,100	5,000	114,812	99321	115,589	6,120	998,360	452,576	265,000	1,715,936
н	DUSTON																	
	BLACK HAMMER	205,728	37,458	40,851	16		6,340	52,988			59,328		8,515	2,450	111,160			111,160
(1)	BROWNSVILLE	182,829	34,937	35,939		29	15,497	59,502	834		75,833	1,409	39	1,994	115,243			115,243
32	CALEDONIA	359,354	68,022	79,801		1,000		55,743			55,743	3,293	1,084	81	141,002			141,002
	CROOKED CREEK	141,996	10,020	11,896		15	5,107	53,114	2,876		61,097	4	14,887	654	88,553		13	88,566
	HOKAH	247,587	40,627	42,886				55,269	388		55,657		5,582	5,893	110,018			110,018
	HOUSTON	268,772	62,559	58,716		4		47,670	9,347		57,017	531	4,681		120,949			120,949
	JEFFERSON	105,023	11,684	17,167				5,489			5,489	395	586		23,637			23,637
	LA CRESCENT	876,359	132,453	182,289		3,591		68,971			68,971		5,964		260,815			260,815
	MAYVILLE	234,213	52,325	53,869			12,279	48,672			60,951		36	4	114,860			114,860
	MONEY CREEK	266,724	34,725	35,711				38,372	2,223		40,595	2,289	1,885	91	80,571			80,571
	MOUND PRAIRIE	298,037	67,105	89,074	173	15		53,635			53,635		959	446	144,302			144,302
	SHELDON	197,583	24,845	24,326	19			23,015			23,015	732	4,286		52,378			52,378
	SPRING GROVE	300,836	88,077	86,831				58,574	2,459		61,033	100	1,621	1,042	150,627		306	150,933
	UNION	160,423	24,680	25,378				17,313			17,313		84		42,775			42,775
	WILMINGTON	274,607	73,862	74,312				86,536	2,915		89,451	1,459	1,994	692	167,908			167,908
	WINNEBAGO	174,181	57,874	61,769			5,022	39,901	1,986		46,909	888	586	778	110,930			110,930
	YUCATAN	209,711	59,484	64,434				59,915			59,915	3,863		185	128,397			128,397
	County Total	4,503,963	880,737	985,249	208	4,654	44,245	824,679	23,028		891,952	14963	52,789	14,310	1,964,125		319	1,964,444
н	UBBARD																	
	AKELEY	335,230	48,642	48,325	440	260		18,014			18,014		687	17,619	85,345			85,345
	ARAGO	792,182	76,723	93,042		260		21,564			21,564		4,037	2	119,507			119,507

						INTE	RGOVE	RNMENTA	AL REVEN	UES							Total
Name of Town	Taxable Tax Capacity	Tax Levy Payable 2001		Assess-	Licenses and Permits	Federal Grants	State Grants	County Grants	Local Units Grants	Total	Charges for Services	Interest Earnings	All Other Revenues	Total Revenues	Borrowing	Transfers In	Revenues & Other Sources
BADOURA	156,776	27,107	22,200				19,586			19,586	4	4,162	761	46,713			46,713
CLAY	189,563	9,148	16,736		115		6,400			6,400	8	1,025		24,284			24,284
CLOVER	176,123	24,733	28,861		160		7,686			7,686	4	2,740	178	39,629			39,629
CROW WING LAKE	481,122	63,575	67,619		40		21,431			21,431	8,869	2,787	3,799	104,545			104,545
FARDEN	1,165,769	172,569	171,795		300		28,375		497	28,872	450	1,080	189	202,686			202,686
FERN	86,501	26,985	28,471				11,613			11,613			1,704	41,788			41,788
GUTHRIE	146,088	37,298	33,605		4		23,622			23,622	1,620	6,164		65,015			65,015
HART LAKE	179,770	34,346	35,156				22,544			22,544		1,594	485	59,779			59,779
HELGA	577,283	137,289	134,397		1,600		32,182	135		32,317	2,556	2,054	1,717	174,641			174,641
HENDRICKSON	92,790	10,503	12,498				11,252			11,252		77	4	23,831	5,633		29,464
HENRIETTA	1,193,947	138,891	140,197	1,456	5,570		53,305			53,305	75	2,974	467	204,044		1,000	205,044
HUBBARD	1,084,387	101,662	102,003	636			28,795			28,795		1,536		132,970			132,970
LAKE ALICE	74,107	9,060	15,335				3,461			3,461		6,399		25,195			25,195
LAKE EMMA	1,716,444	132,750	134,155	45,862	120		35,733			35,733	200	6,967	1,914	224,951			224,951
$\begin{array}{c} \omega \\ \omega \end{array}$ Lake george	173,364	33,974	32,720		60		15,708			15,708		333	2,866	51,687			51,687
LAKE HATTIE	64,557	12,774	14,396				8,917			8,917		276	105	23,694			23,694
LAKEPORT	623,367	76,388	76,552		120		27,087			27,087	13,705	3,939	687	122,090		3,000	125,090
MANTRAP	649,739	114,068	113,403	5,937	396		22,008	142		22,150	4	7,833	1,383	151,106			151,106
NEVIS	1,012,310	193,564	192,076	14,710			37,187			37,187	17,894	3,415		265,282		24,288	289,570
ROCKWOOD	268,283	24,915	28,665		60		14,874			14,874		265	3,438	47,302		6,099	53,401
SCHOOLCRAFT	53,792	9,586	14,953				10,789			10,789			31	25,773			25,773
STEAMBOAT RIVER	203,761	11,999	16,410				2,164			2,164	169	521	4	19,268		9,647	28,915
STRAIGHT RIVER	483,152	95,229	97,033				6,944	1,020		7,964		698	2,471	108,166			108,166
THORPE	121,281	11,908	11,820		160		5,943			5,943	188	556		18,667			18,667
TODD	916,340	118,483	118,483	6,059	1,350		30,915	2,143		33,058	4	590	4,151	163,695			163,695
WHITE OAK	279,553	51,063	55,221				25,556			25,556	756	3,254	558	85,345			85,345
County Total	13,297,581	1,805,232	1,856,127	75,702	10,575		553,655	3,440	497	557,592	46506	65,963	44,533	2,656,998	5,633	44,034	2,706,665
ISANTI																	
ATHENS	1,086,574	235,950	147,340		25,603		61,555			61,555		7,823		242,321		43,636	285,957
BRADFORD	1,706,745	283,286	296,623		5,780		42,859			42,859	5,792	1,438	2,089	367,781			367,781
CAMBRIDGE	1,355,929	270,413	265,563		6,075		63,936			63,936	9,820	9,612	2,009	355,409			355,409
DALBO	308,250	65,360	68,737		1,657		42,608			42,608	4	1,103	4,098	118,207			118,207
ISANTI	1,258,863	261,416	280,991				61,259			61,259	20,722		4,098 700	363,672			363,672
MAPLE RIDGE		40,452										427	690				
MAPLE KIDGE	310,621	40,452	41,365				35,198	21,491		56,689		427	690	99,171	7,500		106,671

							INTE	RGOVEF	RNMENTA	AL REVEN	NUES							Total
	Name of Town	Taxable Tax Capacity	Tax Levy Payable 2001	Taxes	Special Assess- ments	Licenses and Permits	Federal Grants	State Grants	County Grants	Local Units Grants	Total	Charges for Services	Interest Earnings	All Other Revenues	Total Revenues	Borrowing	Transfers In	Revenues & Other Sources
	NORTH BRANCH	804,648	150,855	146,937				67,765	2,579		70,344		3,014	34,685	254,980			254,980
	OXFORD	440,762	96,011	96,011				25,735			25,735		3,629		125,375		10,000	135,375
	SPENCER BROOK	831,066	140,920	144,083		500		65,860			65,860	15,577	8,559	4,426	239,005			239,005
	SPRINGVALE	689,463	94,511	99,726		440		48,346			48,346		1,133	2,414	152,059			152,059
	STANCHFIELD	498,243	69,534	69,018		400		56,859			56,859	6	3,106	2,713	132,102			132,102
	STANFORD	1,189,464	234,265	233,955		2,700		81,823			81,823		3,732	5,507	327,717		62,113	389,830
	WYANETT	1,157,207	114,136	114,136	5,938	3,454		39,783			39,783	35,818	6,115	2,847	208,091			208,091
	County Total	11,637,835	2,057,109	2,004,485	19,541	46,609		693,586	24,070		717,656	87739	49,691	60,169	2,985,890	7,500	115,749	3,109,139
П	ASCA																	
	ALVWOOD	32,413	10,336	8,332		230		1,182			1,182		297		10,041			10,041
	ARBO	431,738	17,232	12,736				81,921			81,921	5,147	11,913	16,681	128,398			128,398
	ARDENHURST	126,775	8,914	7,653				9,758	2,980		12,738		2,541	15,856	38,788			38,788
34	BALSAM	604,306	60,145	60,145				32,440	2,670		35,110	11,535	674	2,484	109,948		5,920	115,868
	BEARVILLE	226,888	11,909	12,595				31,229			31,229	8,502	16,893	59	69,278			69,278
	BIGFORK	176,554	25,358	27,320		31		9,239	1,416		10,655	4,911	2,618		45,535		500	46,035
	BLACKBERRY	598,845	105,467	105,467		73		50,963			50,963	4,205	3,225	7,390	171,323			171,323
	BOWSTRING	212,942	22,027	22,749				3,124			3,124		436	7,330	33,639			33,639
	CARPENTER	223,368	18,044	18,044		12		9,358	49,518		58,876		696	695	78,323			78,323
	DEER RIVER	348,013	40,296	40,386		32		9,241	50,000		59,241		4,870	1,611	106,140			106,140
	FEELEY	415,884	58,264	61,348				8,145			8,145		4,138	471	74,102		5,200	79,302
	GOOD HOPE	62,100	11,492	11,492				14,109			14,109		1,326		26,927			26,927
	GOODLAND	250,938	60,746	89,468				22,497	2,064		24,561	706	450	2,610	117,795			117,795
	GRAND RAPIDS	1,758,091	316,920	610,775		220		32,574			32,574	36,148	37,941	7,583	725,241		65,000	790,241
	GRATTAN	16,040	2,268	4,229				1,410			1,410	200	104	2	5,945			5,945
	GREENWAY	416,658	125,476	126,702				123,131			123,131		8,525	11,773	270,131			270,131
	HARRIS	1,977,525	352,289	367,004				110,105			110,105	15,252	14,035	1,621	508,017			508,017
	IRON RANGE	151,496	69,106	73,657				64,873		14,160	79,033	54,232	14,649	64,856	286,427		10,000	296,427
	KINGHURST	74,439	7,731	8,096				3,501			3,501	604	72	100	12,373			12,373
	LAKE JESSIE	166,710	14,102	14,783				5,460			5,460		448	500	21,191			21,191
	LAWRENCE	209,519	35,146	20,879				38,597			38,597		1,470	1,918	62,864			62,864
	LIBERTY	37,772	4,415	6,613				1,458			1,458		145	18	8,234			8,234
	LONE PINE	388,542	16,381	17,646				42,520			42,520	957	18,575	101	79,799		14,500	94,299
	MARCELL	579,641	62,711	58,008				36,068			36,068		10,842	1,035	105,953	51,337		157,290
	MAX	62,661	6,810	7,170				11,841			11,841		1,818	934	21,763		1,077	22,840

						INTE	RGOVEF	KNMENTA	AL REVE	NUES							Total	
	Name of Town	Taxable Tax Capacity	Tax Levy Payable 2001	Taxes	Special Assess- ments	Licenses and Permits	Federal Grants	State Grants	County Grants	Local Units Grants	Total	Charges for Services	Interest Earnings	All Other Revenues	Total Revenues	Borrowing	Transfers In	Revenues & Other Sources
	MOOSE PARK	28,846	6,780	6,530				10,371	2,934		13,305			2	19,837			19,837
	MORSE	986,677	98,845	102,055				7,692			7,692			9,270	119,017	39,300	21,100	179,417
	NASHWAUK	286,197	87,976	107,473				266,960			266,960	13,392	14,878	2,297	405,000		100,622	505,622
	NORE	20,036	2,068	4,322				763	730		1,493	590	161	502	7,068			7,068
	OTENEAGEN	65,393	10,645	11,320				2,778			2,778		46	22	14,166			14,166
	POMROY	19,514	1,934	2,450				1,296	882		2,178		202		4,830			4,830
	SAGO	239,502	17,251	19,999				11,139	1,056		12,195	4	3,466	867	36,531		5,750	42,281
	SAND LAKE	243,625	15,655	19,963		32		8,063			8,063	183	1,901	267	30,409			30,409
	SPANG	81,923	23,900	23,900				23,463	17,285		40,748		11,890	774	77,312			77,312
	SPLITHAND	83,110	5,172	5,172				7,382		5,353	12,735		6,683	12	24,602			24,602
	STOKES	216,247	21,414	29,482		33	317	8,134			8,451		241	4	38,211			38,211
	THIRD RIVER	41,729	5,600	4,459		33		2,883			2,883		151	3,200	10,726			10,726
	TROUT LAKE	542,105	106,251	85,727				44,901			44,901	1,280	4,445	1,360	137,713			137,713
	WABANA	541,967	58,785	59,694				33,671			33,671	625	1,487	139	95,616		24,000	119,616
35	WAWINA	234,288	39,663	41,722			25	8,514			8,539	188	953	2	51,404	11,250		62,654
	WILDWOOD	98,028	15,275	19,442				6,648			6,648		19,511	206	45,807			45,807
	WIRT	62,134	13,525	16,245		33		3,511			3,511	269	163	552	20,773			20,773
	County Total	13,341,179	1,994,324	2,353,252		729	342	1,202,913	131,535	19,513	1,354,303	158930	224,879	165,104	4,257,197	101,887	253,669	4,612,753
JA	CKSON																	
	ALBA	351,518	43,550	46,161				23,991			23,991	6		191	70,349			70,349
	BELMONT	362,267	26,532	26,750	36			23,340			23,340		5,422	135	55,683	5,000	31,316	91,999
	CHRISTIANIA	383,011	33,237	33,237	427	25		22,726			22,726		1,487	106	58,008			58,008
	DELAFIELD	317,460	42,133	42,133	851			34,306			34,306		1,290	566	79,146	116,400		195,546
	DES MOINES	924,886	43,331	42,859	756			17,320			17,320		2,966	874	64,775			64,775
	ENTERPRISE	439,831	47,832	47,444				19,218			19,218	4	2,149	2,886	71,701			71,701
	EWINGTON	436,114	33,275	32,704				28,315			28,315		211	367	61,597			61,597
	HERON LAKE	382,287	32,731	31,760				35,370			35,370	104	1,064	3	68,301			68,301
	HUNTER	474,930	46,458	46,373				24,765			24,765		4,864	586	76,588			76,588
	KIMBALL	620,543	41,075	40,503		30		15,920			15,920		5,783	11,458	73,694			73,694
	LA CROSSE	377,821	39,248	39,198				23,266			23,266		761		63,225			63,225
	MIDDLETOWN	416,300	32,671	33,074			28	24,055			24,083		2,373	3	59,533			59,533
	MINNEOTA	303,022	25,869	18,145			416	26,154			26,570		11,549	6	56,270			56,270
	PETERSBURG	415,359	43,991	43,976				23,781			23,781		2,099	185	70,041			70,041
	ROST	354,429	35,138	36,890				18,069			18,069			922	55,881			55,881

INTERGOVERNMENTAL REVENUES

							INTE	RGOVE	RNMENTA	AL REVEN	UES							Total
]	Name of Town	Taxable Tax Capacity	Tax Levy Payable 2001	Taxes	Special Assess- ments	Licenses and Permits	Federal Grants	State Grants	County Grants	Local Units Grants	Total	Charges for Services	Interest Earnings	All Other Revenues	Total Revenues	Borrowing	Transfers In	Revenues & Other Sources
	ROUND LAKE	368,926	41,873	43,183	72	13		27,062			27,062	1,248	358	2,731	74,667			74,667
	SIOUX VALLEY	340,784	16,637	17,001				35,273			35,273	1,358	3,348		56,980		3,000	59,980
	WEIMER	297,887	29,065	29,065	152			19,742		1,053	20,795				50,012			50,012
	WEST HERON LAKE	266,347	23,156	26,322				20,599			20,599		496		47,417			47,417
	WISCONSIN	535,094	33,898	34,021	180	40		25,104			25,104		7,715	56	67,116			67,116
	County Total	8,368,816	711,700	710,799	2,474	108	444	488,376		1,053	489,873	2720	53,935	21,075	1,280,984	121,400	34,316	1,436,700
KA	NABEC																	
	ANN LAKE	156,822	29,727	30,186				8,349			8,349		2,530	189	41,254			41,254
	ARTHUR	823,466	116,693	116,350	275	18,195		28,268	15,264		43,532	71,684	2,445	2,249	254,730			254,730
	BRUNSWICK	443,666	31,957	32,751	275	567		42,768			42,768	4	5,930	2,098	84,393			84,393
	COMFORT	406,518	45,685	45,287		3,100		15,911			15,911		688		64,986			64,986
	FORD	114,286	23,081	24,564			17,701	10,109			27,810	15,271	595		68,240			68,240
36	GRASS LAKE	289,314	44,328	44,768		3,404		16,051			16,051	9,928	3,574	441	78,166			78,166
	HAY BROOK	125,055	11,366	17,867		115		13,205			13,205		2,231	5,584	39,002			39,002
	HILLMAN	164,816	20,699	20,699		324		13,236	62,433		75,669		542	30	97,264			97,264
	KANABEC	236,049	38,606	38,812		860		16,666	5,576		22,242		6,762		68,676			68,676
	KNIFE LAKE	533,131	38,252	38,042	625	1,650		16,923	301		17,224		4,105	30,141	91,787			91,787
	KROSCHEL	142,536	15,335	10,775				11,053	10,798		21,851	1,012			33,638			33,638
	PEACE	395,811	50,798	51,826		1,704		22,816			22,816	396	1,351	174	78,267			78,267
	POMROY	149,951	27,723	27,434		525	27,558	11,326			38,884		215	304	67,362			67,362
	SOUTHFORK	234,101	15,844	22,213	220	5,575		40,050			40,050	6	1,337	3,610	73,011			73,011
	WHITED	282,963	23,127	23,071		950		14,405	218		14,623		1,590	4	40,238			40,238
	County Total	4,498,485	533,221	544,645	1,395	36,969	45,259	281,136	94,590		420,985	98301	33,895	44,824	1,181,014			1,181,014
KA	NDIYOHI																	
	ARCTANDER	221,722	26,128	27,138				28,982			28,982		117	3,347	59,584			59,584
	BURBANK [1]	226,755	29,086															
	COLFAX	357,367	41,801	53,583	750			26,898			26,898		1,030	632	82,893			82,893
	DOVRE	1,423,855	172,415	183,086	18,742	12,853		53,137			53,137	596	4,020	43	272,477	75,000	51,772	399,249
	EAST LAKE LILLIAN	363,945	19,897	21,626				19,698			19,698		2,244	16	43,584			43,584
	EDWARDS	443,389	41,931				266					1.5.5						
	EDWARDS	445,569	41,951	42,426	5,008		200	32,447			32,713	155	1,007	42	79,351			79,351

							INTE	RGOVEF	KNMENT?	AL REVEN	NUES							Total
	Name of Town	Taxable Tax Capacity	Tax Levy Payable 2001	Taxes	Special Assess- ments	Licenses and Permits	Federal Grants	State Grants	County Grants	Local Units Grants	Total	Charges for Services	Interest Earnings	All Other Revenues	Total Revenues	Borrowing	Transfers In	Revenues & Other Sources
	GENNESSEE	304,280	25,109	25,819			111	30,884			30,995	4	5,821	696	63,335			63,335
	GREEN LAKE	1,403,720	81,681	103,663	53,270			45,483			45,483	3,834	5,810		212,060			212,060
	HARRISON	544,971	52,737	53,092	234		65	23,743	3		23,811		2,754	1,289	81,180			81,180
	HOLLAND	420,175	60,279	65,767	41			41,256			41,256	80	331	1,361	108,836			108,836
	IRVING	932,112	123,299	127,431				33,453	326		33,779	3,212	18,533	1,277	184,232			184,232
	KANDIYOHI	515,502	67,681	67,681	458			31,265			31,265		3,588	844	103,836			103,836
	LAKE ANDREW	1,080,656	116,441	135,506	21,073			37,885			37,885		2,101	5,825	202,390			202,390
	LAKE ELIZABETH	305,004	31,227	32,887			162	18,738			18,900	209	8,482	32	60,510			60,510
	LAKE LILLIAN	386,368	44,552	47,225				18,232			18,232	956	2,900	195	69,508			69,508
	MAMRE	280,295	37,083	37,891				28,432			28,432		116	397	66,836			66,836
	NEW LONDON	2,040,094	145,377	145,069	64,976			47,572			47,572	59	16,817	705	275,198	100,000		375,198
	NORWAY LAKE	149,393	14,849	15,797				23,058			23,058		1,493	727	41,075			41,075
	ROSELAND	516,400	51,021	55,391				30,691	360		31,051		1,388	12	87,842			87,842
	ROSEVILLE	291,046	52,582	52,795	31,200			38,803	2,049		40,852	6,804	3,265	331	135,247			135,247
37	ST. JOHNS	465,314	74,702	77,356	215			19,540			19,540		1,479	1,231	99,821			99,821
	WHITEFIELD [1]	449,511	44,937															
	WILLMAR	672,842	87,812	65,098	708			35,949			35,949	3,036	65	5,052	109,908	28,000		137,908
	County Total	14,236,847	1,476,777	1,470,282	194,675	12,853	604	675,661	2,738		679,003	18945	86,096	25,749	2,487,603	203,000	51,772	2,742,375
K	ITTSON																	
	ARVESON	37,374	5,068	6,172				14,978	1,046		16,024		245	677	23,118			23,118
	CANNON	21,754	6,028	5,376				5,467	1,919		7,386		134	146	13,042			13,042
	CARIBOU	33,083	5,955	5,955				8,481			8,481	268		56	14,760			14,760
	CLOW	1,566,055	23,428	23,260				14,313			14,313		5,181		42,754			42,754
	DAVIS	211,532	33,284	34,222	11,999			14,553			14,553		915		61,689			61,689
	DEERWOOD	137,771	3,160	3,136	43			18,424			18,424	200	1,023		22,826			22,826
	GRANVILLE	305,500	24,278	24,134				19,000			19,000		7,389		50,523			50,523
	HALLOCK	161,245	18,700	18,427				18,130	2,465		20,595	3,918	299	1,548	44,787			44,787
	HAMPDEN	230,543	22,109	22,316				14,621			14,621		4,801	2,729	44,467			44,467
	HAZELTON	116,639	12,361	12,106				20,006			20,006		1,831		33,943			33,943
	HILL	160,699	11,999	12,077				14,508			14,508		800	82	27,467			27,467
	JUPITER	197,858	20,516	21,193				18,555	523		19,078		1,880	597	42,748			42,748
	NORTH RED RIVER [1]	82,921	9,272															
	NORWAY	45,551	10,186	10,815				16,448			16,448		1,420	3,946	32,629			32,629
	PELAN	40,975	4,517	5,523				11,006			11,006		2,662	74	19,265			19,265

						INTE	RGOVEF	KNMENTA	AL REVEN	NUES							Total
Name of Town	Taxable Tax Capacity	Tax Levy Payable 2001	Taxes	Special Assess- ments	Licenses and Permits	Federal Grants	State Grants	County Grants	Local Units Grants	Total	Charges for Services	Interest Earnings	All Other Revenues	Total Revenues	Borrowing	Transfers In	Revenues & Other Sources
PERCY	41,431	6,213	7,130				10,577			10,577		59	219	17,985			17,985
POPPLETON	50,335	9,724	9,689				22,744			22,744		288	1,105	33,826			33,826
RICHARDVILLE	63,107	5,751	5,947				23,740			23,740		1,575	178	31,440			31,440
SKANE	219,033	22,744	22,637				13,073	2,070		15,143		11,800		49,580			49,580
SOUTH RED RIVER	220,439	6,917	6,917				6,840	386		7,226	1,714	378		16,235			16,235
SPRING BROOK	160,806	19,411	19,518				41,530			41,530		6,406	3,867	71,321			71,321
ST. JOSEPH	35,904	6,155	7,910				12,457			12,457			60	20,427			20,427
ST. VINCENT	305,963	16,140	17,028				32,987	1,448		34,435		1,393		52,856			52,856
SVEA	755,212	36,975	49,437				13,763			13,763		463		63,663			63,663
TEGNER	145,240	9,719	10,072				25,795			25,795		3,617		39,484	10,000		49,484
TEIEN	148,900	17,957	17,468				14,890			14,890		1,491	2,439	36,288			36,288
THOMPSON	361,692	25,886	26,197		25		27,781	17,500		45,281		2,923	1,583	76,009			76,009
County Total	5,857,562	394,453	404,662	12,042	25		454,667	27,357		482,024	6100	58,973	19,306	983,132	10,000		993,132
⇔ ∞ LAC QUI PARLE																	
AGASSIZ	113,924	12,908	14,216				17,469	211		17,680		650		32,546			32,546
ARENA	179,218	12,759	13,205				26,544			26,544		1,998	67	41,814			41,814
AUGUSTA	114,370	9,094	8,844	461			28,873			28,873	2,810	76		41,064	12,000		53,064
BAXTER	216,570	12,934	13,730			15,400	43,536			58,936		8,201	284	81,151			81,151
CAMP RELEASE	244,598	22,117	21,077				16,846	8,473		25,319		1,447		47,843			47,843
CERRO GORDO	209,090	32,027	31,439			4,982	30,351			35,333		4,328	510	71,610			71,610
FREELAND	128,284	10,012	10,087				22,192			22,192		2,437	573	35,289			35,289
GARFIELD	158,874	24,365	30,518			177	18,094			18,271			7,115	55,904	19,500		75,404
HAMLIN	176,054	29,760	29,855				20,059			20,059		566		50,480			50,480
HANTHO	115,636	18,111	13,692			11,031	18,134			29,165				42,857			42,857
LAC QUI PARLE	180,238	22,940	23,030				22,064			22,064		1,394	355	46,843			46,843
LAKE SHORE	289,551	37,291	38,651				29,504			29,504		4,282	405	72,842			72,842
MADISON	224,489	12,749	13,272	21			35,498			35,498		10,930		59,721			59,721
MANFRED	96,005	11,652	12,331				29,602	46		29,648		3,033		45,012			45,012
MAXWELL	204,700	22,619	23,075				27,100	9,648		36,748		4,290	344	64,457			64,457
MEHURIN	99,939	6,338	6,933			6,690	20,578		429	27,697	1,555	4,732	250	41,167	4,000		45,167
PERRY	181,809	14,583	15,332			3,414	23,536			26,950	104	198	632	43,216		510	43,726
PROVIDENCE	174,354	17,458	17,253			2,962	31,562			34,524	4	4,126	1,372	57,279		5,000	62,279
RIVERSIDE	346,106	30,748	30,670				30,673			30,673	2	2,015	8	63,368	2,000		65,368
TEN MILE LAKE	243,124	17,422	17,349				24,123			24,123	250	1,806		43,528			43,528

						INTE	RGOVEI	KNMENT?	AL REVEN	NUES							T-4-1
Name of Town	Taxable Tax Capacity	Tax Levy Payable 2001	Taxes	Assess-	Licenses and Permits	Federal Grants	State Grants	County Grants	Local Units Grants	Total	Charges for Services	Interest Earnings	All Other Revenues	Total Revenues	Borrowing	Transfers In	Total Revenues & Other Sources
WALTER	123,198	9,787	10,117				20,634			20,634		1,321	364	32,436			32,436
YELLOW BANK	119,778	11,780	14,338			1,784	23,803			25,587		7,668	415	48,008			48,008
County Total	3,939,909	399,454	409,014	482		46,440	560,775	18,378	429	626,022	4725	65,498	12,694	1,118,435	37,500	5,510	1,161,445
LAKE																	
BEAVER BAY	533,779	32,021	32,021				6,232	26,355		32,587	4,078	9,633	70	78,389		1,946	80,335
CRYSTAL BAY	253,513	34,175	26,272		25		102,215	1,075		103,290	2,124	270		131,981			131,981
FALL LAKE	1,112,603	102,119	100,756		188	23,187	23,675	2,289		49,151	846	2,299	3,540	156,780			156,780
SILVER CREEK	1,371,016	134,670	171,684	71,674	70	7,351	80,984	550	5,761	94,646	36,497	10,028	150,831	535,430	188,295		723,725
STONY RIVER	236,562	6,890	7,099		4,071		5,993	19,943		25,936	9,620	3,739	300	50,765			50,765
County Total	3,507,473	309,875	337,832	71,674	4,354	30,538	219,099	50,212	5,761	305,610	53165	25,969	154,741	953,345	188,295	1,946	1,143,586
LE SUEUR																	
CLEVELAND	656,376	52,366	50,789	12,437	5		23,427			23,427	2	528	2,926	90,114	5,010		95,124
CORDOVA	428,287	52,890	60,150		15		24,448	3,037		27,485	4		310	87,964			87,964
DERRYNANE	509,415	36,333	38,719		10		20,846			20,846		240	4	59,819			59,819
ELYSIAN	936,456	94,358	98,001	74,498	15		27,433			27,433	4,714	3,430	8	208,099	138,631		346,730
KASOTA	1,418,239	104,340	133,593	14,012	138	5,748	46,798			52,546		6,522	3,020	209,831			209,831
KILKENNY	359,529	46,476	48,998				18,088			18,088		4,430	259	71,775			71,775
LANESBURGH	1,302,537	94,806	99,023	115,502			36,250			36,250	2,864	1,502	575	255,716	173,750		429,466
LEXINGTON	529,841	41,799	43,410		49		25,335			25,335		493		69,287			69,287
MONTGOMERY	490,395	67,484	69,962				36,053			36,053		821	2,613	109,449			109,449
OTTAWA	390,654	23,092	38,197				4,878			4,878	114	1,743	250	45,182	2,080	22,287	69,549
SHARON	535,777	52,363	56,172		45		34,694			34,694		5,177	4	96,092			96,092
TYRONE	609,389	35,411	17,270				24,409	22,589		46,998	2,413	3,950	60	70,691			70,691
WASHINGTON	955,648	58,791	61,585	36,190	10		9,638			9,638	120	1,803		109,346	19,634		128,980
WATERVILLE	617,287	95,686	98,679		25		19,399			19,399	3,175	1,613	1,849	124,740		20,000	144,740
County Total	9,739,830	856,195	914,548	252,639	312	5,748	351,696	25,626		383,070	13406	32,252	11,878	1,608,105	339,105	42,287	1,989,497
LINCOLN																	
ALTA VISTA	132,949	13,611	13,352				27,966			27,966		54	121	41,493			41,493

							INTE	RGOVEF	KNMENTA	AL REVEN	NUES							Total
	Name of Town	Taxable Tax Capacity	Tax Levy Payable 2001	Taxes	Assess-	Licenses and Permits	Federal Grants	State Grants	County Grants	Local Units Grants	Total	Charges for Services	Interest Earnings	All Other Revenues	Total Revenues	Borrowing	Transfers In	Revenues & Other Sources
	DIAMOND LAKE	170,587	14,827	14,942	200			22,479			22,479		2,644	928	41,193			41,193
	DRAMMEN	726,393	12,597	15,679				31,223			31,223		203	703	47,808			47,808
	HANSONVILLE	98,945	12,701	12,674	204			32,603			32,603	456	1,405		47,342			47,342
	HENDRICKS	370,313	39,124	39,816	6			21,666			21,666	310	1,841		63,639			63,639
	HOPE	175,940	9,666	9,740				23,413			23,413		1,177		34,330			34,330
	LAKE BENTON	590,303	43,842	43,930		25		12,560			12,560	6,462	1,835		64,812			64,812
	LAKE STAY	328,782	23,350	23,302				15,358			15,358		1,960	10,667	51,287			51,287
	LIMESTONE	142,674	14,915	14,649				34,542			34,542	4	842	39	50,076			50,076
	MARBLE	133,759	19,172	19,155		62		26,851	3,790		30,641	6	165	277	50,306		2,444	52,750
	MARSHFIELD	184,890	13,825	13,907				25,647			25,647		10,997	1,506	52,057			52,057
	ROYAL	181,088	23,567	22,827		25		25,174	992		26,166		404		49,422			49,422
	SHAOKATAN	207,065	33,589	33,665		56		22,720	380		23,100		539		57,360			57,360
	VERDI	190,926	18,629	18,054	107			37,751			37,751	275	6,411	778	63,376			63,376
40	County Total	3,922,815	322,313	324,565	573	193		378,714	5,162		383,876	7517	30,729	16,409	763,862		2,444	766,306
L	YON																	
	AMIRET	263,903	20,769	20,591		30		20,486			20,486		4,203		45,310			45,310
	CLIFTON	380,532	25,761	25,200				14,338			14,338		2,257	2	41,797			43,310
	COON CREEK	370,893	19,020	19,060				17,351			17,351		1,437		37,848			37,848
	CUSTER	913,921	36,529	36,608				14,376			14,376		6,722	910	58,616			58,616
	EIDSVOLD	192,745	16,528	16,528				7,745			7,745		686		34,852			34,852
	FAIRVIEW	518,562	18,814	18,706		150		18,002			18,002		1,016	4	37,878			34,832
	GRANDVIEW	363,642	17,647	17,647				5,224			5,224		1,386		38,110			38,110
	ISLAND LAKE	151,390	5,505	5,841	12,013			24,960			24,960		6,344	150	49,308			49,308
	LAKE MARSHALL	642,158	18,597	18,744				14,935			14,935		100	155	33,934			33,934
	LUCAS	370,457	23,824	23,565				13,087			13,087		161	114	36,927			36,927
	LYND	430,385	22,673	22,355				20,917			20,917		1,275		52,940			52,940
	LYONS	308,027	23,890	23,465				4,227			4,227		1,159		42,720			42,720
	MONROE	304,930	28,819	29,456		12		21,501			21,501		4,660	100	55,729			55,729
	NORDLAND	221,376	21,303	21,579				20,201			20,201		1,509	187	43,476			43,476
	ROCK LAKE	383,872	45,980	45,980				15,783			15,783		421	26	65,001			65,001
	SHELBURNE	191,477	7,029	7,009				23,674			23,674		6,082	13	36,778			36,778
	SODUS	307,434	17,026	17,026				10,281			10,281		5,704	154	43,219			43,219
	STANLEY	324,889	16,112	27,524	,			4,114			4,114		237	200	32,075			32,075
	VALLERS	313,962	28,370	26,939				15,427			15,427		308	65	42,739			42,739
		,						.,			.,				,,			,//

							INTE	RGOVE	RNMENTA	AL REVEN	NUES							T-4-1
	Name of Town	Taxable Tax Capacity	Tax Levy Payable 2001		Assess-	Licenses and Permits	Federal Grants	State Grants	County Grants	Local Units Grants	Total	Charges for Services	Interest Earnings	All Other Revenues	Total Revenues	Borrowing	Transfers In	Total Revenues & Other Sources
	WESTERHEIM	272,203	17,639	17,612				23,664			23,664		1,212		42,488			42,488
	County Total	7,226,758	431,835	441,435	70,866	192		310,293			310,293		46,879	2,080	871,745			871,745
М	AHNOMEN																	
	BEAULIEU	49,327	13,048	12,456				20,320			20,320	742	2,237	98	35,853			35,853
	BEJOU	98,147	10,340	11,474				14,531	844		15,375		467	217	27,533			27,533
	CHIEF	97,200	9,120	10,284				20,484			20,484		2	898	31,668			31,668
	CLOVER	19,337	4,716	7,210				4,357			4,357		637	4	12,208			12,208
	GREGORY	78,986	6,922	7,541				11,998			11,998		275	6	19,820			19,820
	HEIER	57,722	13,489	14,383				17,532	537		18,069		1,666	437	34,555			34,555
	ISLAND LAKE	153,204	41,371	42,750				26,489	519		27,008		684	2,500	72,942			72,942
	LA GARDE	43,729	7,756	8,194				10,680	3,617		14,297	1,615			24,106			24,106
	LAKE GROVE	73,905	28,103	28,103				29,312			29,312		1,825	542	59,782			59,782
41	MARSH CREEK	149,597	11,308	11,311		30		10,051			10,051		2,284	3	23,679			23,679
	OAKLAND	76,828	15,359	15,359				12,786			12,786		297		28,442			28,442
	PEMBINA	209,195	23,904	23,885	2,200	4		36,428	1,343		37,771		3,067	696	67,623			67,623
	POPPLE GROVE	125,462	15,562	15,562				15,554	7,027		22,581		3,873	256	42,272			42,272
	ROSEDALE	92,475	6,629	6,366				16,169	894		17,063		865	182	24,476			24,476
	TWIN LAKES	60,241	2,883	3,232		60		1,415			1,415	4	1,700		6,411			6,411
	County Total	1,385,355	210,510	218,110	2,200	94		248,106	14,781		262,887	2361	19,879	5,839	511,370			511,370
М	ARSHALL																	
	AGDER	52,138	13,929	24,544				19,038			19,038		3,369	191	47,142			47,142
	ALMA	176,514	14,739	14,065				18,723			18,723			758	33,546			33,546
	AUGSBURG	147,516	9,547	9,329	1,453			44,830			44,830		3,190	120	58,922			58,922
	BIG WOODS	124,619	18,926	20,261	3,723			19,822	2,192		22,014		320	42	46,360	7,600		53,960
	BLOOMER	182,558	31,154	31,015				24,267			24,267		728	267	56,277			56,277
	BOXVILLE	47,158	7,067	11,247				10,951			10,951		101	867	23,166			23,166
	CEDAR	43,258	12,649	12,066	2,520			24,285			24,285		1,714	209	40,794			40,794
	СОМО	26,585	5,476	5,886	1,699			13,660	1,130		14,790		327	125	22,827			22,827
	COMSTOCK	175,797	12,295	12,601	5,339			26,816			26,816		7,438	925	53,119			53,119
	DONNELLY	170,118	41,655	41,955	356			50,364			50,364		5,874	147	98,696			98,696
	EAGLE POINT	104,001	9,564	9,564				32,226			32,226		1,701	225	43,716			43,716

							INTE	RGOVE	KNMENT A	AL REVEN	UES								
	Name of Town	Taxable Tax Capacity	Tax Levy Payable 2001		Assess-	Licenses and Permits	Federal Grants	State Grants	County Grants	Local Units Grants	Total	Charges for Services	Interest Earnings	All Other Revenues	Total Revenues	Borrowing	Transfers In	Total Revenues & Other Sources	
	EAST PARK	26,325	2,102	8,850				2,002			2,002		2,391		13,243			13,243	
	EAST VALLEY	30,198	2,331	3,257				8,965			8,965	54	286	32	12,594			12,594	
	ECKVOLL	30,338	2,473	2,612				16,636	1,687		18,323		3,744	685	25,364			25,364	
	ESPELIE	42,502	6,190	6,290				20,003			20,003		342	2,340	28,975			28,975	
	EXCEL	247,204	33,896	45,000				30,509	12,051		42,560		9,200		96,760			96,760	
	FOLDAHL	219,848	10,423	10,405				14,004			14,004		4,711	1,882	31,002			31,002	
	FORK	95,619	15,337	15,189	211			11,772			11,772		5,664		32,836			32,836	
	GRAND PLAIN	45,359	10,138	9,982				26,963			26,963	2,595	1,130		40,670			40,670	
	HOLT	58,474	14,063	15,535				25,411			25,411		3,153		44,099			44,099	
	HUNTLY	22,862	3,016	2,873				13,386	500		13,886		2,161	92	19,012			19,012	
	LINCOLN	120,065	9,139	9,139	551			17,620			17,620			74	27,384			27,384	
	LINSELL	24,062	4,664	4,664				11,811	12,074		23,885				28,549			28,549	
	MARSH GROVE	83,305	15,360	15,990				26,077			26,077		896	4	42,967			42,967	
	MCCREA	210,595	17,225	12,684				40,273			40,273		5,280	118	58,355			58,355	
42	MIDDLE RIVER	204,087	20,692	21,434			16,984	13,402			30,386		2,910		54,730			54,730	
	MOOSE RIVER	24,358	2,365	2,665				10,560			10,560		1,594	3,340	18,159			18,159	
	MOYLAN	58,230	8,267	10,886				34,668			34,668		2,473	786	48,813			48,813	
	NELSON PARK	130,024	12,160	12,278				16,592			16,592		261	431	29,562			29,562	
	NEW FOLDEN	396,719	22,744	24,678	2,840			23,435			23,435	1,783	4,519	797	58,052			58,052	
	NEW MAINE	110,249	14,818	15,161				33,402			33,402		8,044	4	56,611			56,611	
	NEW SOLUM	573,868	19,195	19,467				23,333	1,068		24,401	298	2,984		47,150			47,150	
	OAK PARK	204,627	32,522	44,973	1,770			38,951			38,951	533	839		87,066			87,066	
	PARKER	161,832	33,326	31,333				35,199			35,199		1,152	258	67,942			67,942	
	ROLLIS	52,989	4,184	4,512	3,180			21,751			21,751	1,082	1,420		31,945			31,945	
	SINNOTT	494,011	34,946	38,249	356			18,068			18,068		2,297		58,970			58,970	
	SPRUCE VALLEY	66,934	12,014	12,014	10,000			26,327			26,327		2,233	525	51,099			51,099	
	TAMARAC	235,364	25,591	25,165				23,625			23,625		6,384		55,174			55,174	
	THIEF LAKE	29,644	2,687	2,687	1,970			8,617	3,811		12,428	1,263	260		18,608			18,608	
	VALLEY	64,333	11,989	11,674				28,538	1,032		29,570		4,137	224	45,605			45,605	
	VEGA	247,908	34,645	33,023	1,967			37,895			37,895		1,977		74,862			74,862	
	VELDT	40,142	8,280	8,280	2,142			11,875	6,868		18,743	2,868	1,142		33,175			33,175	
	VIKING	804,260	36,425	37,072				22,946			22,946		14,010	302	74,330		1,500	75,830	
	WANGER	473,866	24,561	24,416				19,104			19,104		5,737	186	49,443			49,443	
	WARRENTON	213,359	30,717	31,026		50	5,135	20,852			25,987		1,182	1,278	59,523		12,000	71,523	
	WEST VALLEY	212,789	13,710	11,850				20,665			20,665		1,618	7,440	41,573			41,573	
	WHITEFORD	27,472	4,930	5,030				13,255	1,962		15,217	1,646	1,031	824	23,748			23,748	

Local Units	Charges for	_					Total
Grants Total		Interest Earnings	All Other Revenues	Total Revenues	Borrowing	Transfers In	Revenues & Other Sources
23,885		1,032	461	37,010			37,010
1,143,853	12122	132,956	25,959	2,149,525	7,600	13,500	2,170,625
19,266	6	1,687	12,636	79,743			79,743
24,757		5,305		68,983			68,983
19,782		3,428	3,700	69,434			69,434
19,668	35	1,598	4,518	73,479	1,500		74,979
22,544	597	3,361		75,871			75,871
20,429		940	1,912	88,425			88,425
17,858		352		86,435	35,000		121,435
26,256	785	6,879	3,572	78,980			78,980
26,017	142	20,505	133	58,966			58,966
26,035	1,016	1,415	23	66,330			66,330
27,317	2,004	1,581	23	84,629		91,319	175,948
17,945			452	68,540	38,600		107,140
20,894		259	3	60,539		2,500	63,039
23,513	7	5,161		53,637			53,637
18,726	4			68,012			68,012
20,814	2,058	4,375	1,279	68,248			68,248
17,980		436		68,939			68,939
27,084	40	252	76	63,138			63,138
27,576	1,196	3,179	46	83,598			83,598
42,295		3,976	598	93,907			93,907
466,756	7890	64,689	28,971	1,459,833	75,100	93,819	1,628,752
637 36,304	7,177	3,575	289	155,423	77,721		233,144
61,136		2,073	4,617	118,508			118,508
30,979	4	9,181	12,136	90,030			90,030
16,399	3,014	1,731	2,450	75,540			75,540
41,318	164	2,899	3,681	115,405			115,405
35,940		4,915	3,309	72,753			72,753
	1,143,853 19,266 24,757 19,782 19,782 19,668 22,544 20,429 17,858 26,256 26,035 26,035 26,035 26,035 26,035 26,035 26,035 26,035 26,035 26,035 20,894 20,814 20,814 27,084 27,084 27,084 42,295 466,756 637 36,304 61,136 30,979 16,399	1,143,853 12122 19,266 6 24,757 19,782 19,668 35 20,429 17,858 26,256 785 26,017 142 26,035 1,016 27,317 2,004 20,894 20,894 20,894 20,814 2,058 27,084 40 27,084 40 27,084 40 27,576 1,196 42,295 466,756 7890 637 36,304 7,177 61,136 30,979 4	1,143,853 12122 132,956 19,266 6 1,687 24,757 5,305 19,782 3,428 19,668 35 1,598 22,544 597 3,361 20,429 940 26,256 785 6,879 26,017 142 20,505 26,035 1,016 1,415 20,894 259 20,894 259 20,894 259 20,814 2,058 4,375 20,814 2,058 4,375 27,084 40 252 27,576 1,196 3,179 42,295 3,976 42,295 3,976	1,143,85312122132,95625,95919,26661,68712,63624,7575,30519,7823,4283,70019,668351,5984,51822,5445973,36120,4299401,91217,85835226,2567856,8793,57226,01714220,50513326,0351,0161,4152327,3172,0041,5812320,894259323,51375,16120,8142,0584,3751,27917,98043627,084402527627,5761,1963,1794627,5761,1963,1794642,2953,976598466,756789064,68928,971466,756789064,68928,97130,97949,18112,13641,3181642,8993,681	1,143,853 12122 132,956 25,959 2,149,525 19,266 6 1,687 12,636 79,743 24,757 5,305 68,983 19,782 3,428 3,700 69,434 19,668 35 1,598 4,518 73,479 20,429 940 1,912 88,425 17,858 352 86,435 26,017 142 20,505 133 58,966 26,017 142 20,505 133 58,966 26,017 142 20,505 133 58,966 26,017 142 20,505 133 58,966 26,017 142 20,505 133 58,966 20,894 259 3 60,339 <	1,143,853 12122 132,956 25,959 2,149,525 7,600 24,757 5,305 68,983 19,782 3,428 3,700 69,434 19,668 35 1,598 4,518 73,479 1,500 22,544 597 3,361 75,871 20,429 940 1,912 88,425 26,017 142 20,505 133 58,966 26,017 142 20,505 133 58,966 26,035 1,016 1,415 23 66,330 20,394 259 3 60,539 20,894 259 3 60,539 20,894 259 3 60,539 20,894 2,058 4,375	1,143,853 12122 132,956 25,959 2,149,525 7,600 13,500 24,757 5,305 68,983 19,782 3,428 3,700 69,434 19,668 35 1,598 4,518 73,479 1,500 22,544 597 3,361 78,871 20,429 940 1,912 88,425 26,017 142 20,505 133 58,966 26,017 142 20,505 133 58,966 26,017 142 20,505 133 58,966 26,017 1,161 1,451 23 66,330 21,717 2,004 1,581 23 66,367 <t< td=""></t<>

						INTE	RGOVER	KNMEN I A	AL REVEN	UES							Total
Name of Town	Taxable Tax Capacity	Tax Levy Payable 2001	Taxes	Special Assess- ments	Licenses and Permits	Federal Grants	State Grants	County Grants	Local Units Grants	Total	Charges for Services	Interest Earnings	All Other Revenues	Total Revenues	Borrowing	Transfers In	Revenues & Other Sources
HELEN	601,272	118,343	124,624		1,245		38,508			38,508	9,293	1,568	1,480	176,718			176,718
HUTCHINSON	812,805	59,969	57,209	3,482	56		29,985			29,985		6,628	3,962	101,322			101,322
LYNN	424,627	70,942	77,962		965		31,843			31,843	51	5,570	1,094	117,485			117,485
PENN	334,475	46,245	47,234		64		27,609			27,609		1,637	329	76,873			76,873
RICH VALLEY	463,855	49,934	49,738		865		43,961			43,961	795	8,600	113,689	217,648			217,648
ROUND GROVE	386,692	25,277	25,277	30	30		28,915	19,272		48,187		4,675		78,199			78,199
SUMTER	462,946	50,860	51,583		1,264		30,763			30,763		1,427	4,069	89,106			89,106
WINSTED	638,174	115,303	118,393		1,343		28,561			28,561	7,179	2,749	356	158,581			158,581
County Total	7,471,237	874,308	890,806	4,079	10,847		481,584	19,272	637	501,493	27677	57,228	151,461	1,643,591	77,721		1,721,312
MEEKER																	
ACTON	319,680	51,901	53,033		1,186		26,172			26,172	4,104		236	84,731			84,731
CEDAR MILLS	359,752	76,774	77,535				39,423	11,347		50,770		8,428	2,329	139,062			139,062
COLLINWOOD	758,843	83,821	84,444	65,142			73,897	4,724		78,621	4,135	11,375	22,729	266,446			266,446
COSMOS	377,249	53,962	53,013				25,454			25,454		737	4	79,208			79,208
DANIELSON	297,182	46,764	54,255	71			25,220			25,220		3,881	2,925	86,352			86,352
DARWIN	536,854	109,733	113,047				70,291			70,291	2,029	2,718	2,493	190,578			190,578
DASSEL	932,296	162,098	178,995	26,950			40,994			40,994		779	50,903	298,621			298,621
ELLSWORTH	736,221	148,599	148,901	10,482	12		38,663			38,663		2,157	5,343	205,558	200,000		405,558
FOREST CITY	349,908	112,868	112,868				100,583			100,583		5,137	14,262	232,850			232,850
FOREST PRAIRIE	402,875	166,703	170,137				103,606			103,606	3,383	2,153	6,864	286,143			286,143
GREENLEAF	759,589	94,083	104,624	6,128			33,448			33,448		2,837	149	147,186			147,186
HARVEY	299,978	76,052	77,258				39,005			39,005		1,883	1,467	119,613			119,613
KINGSTON	705,207	129,328	127,773	27,133			88,358			88,358	7,925	6,778		257,967		93,037	351,004
LITCHFIELD	708,192	103,325	107,391	25,546			27,264			27,264	5,956	5,454		171,611			171,611
MANANNAH	259,192	40,850	42,848		999	11,809	118,896	5,430		136,135	6	3,552	12	183,552		24,086	207,638
SWEDE GROVE	293,912	43,767	45,777			4,967	30,562			35,529		1,444	1,723	84,473			84,473
UNION GROVE	461,267	63,314	65,022				44,016			44,016		8,755	1,799	119,592			119,592
County Total	8,558,197	1,563,942	1,616,921	161,452	2,197	16,776	925,852	21,501		964,129	27538	68,068	113,238	2,953,543	200,000	117,123	3,270,666
MILLE LACS																	
BOGUS BROOK	421,692	36,856	35,541		225		38,120	10,962		49,082	529	383	1,143	86,903			86,903

							INTE	RGOVEF	KNMENTA	AL REVEN	NUES							Total
	Name of Town	Taxable Tax Capacity	Tax Levy Payable 2001	Taxes	Assess-	Licenses and Permits	Federal Grants	State Grants	County Grants	Local Units Grants	Total	Charges for Services	Interest Earnings	All Other Revenues	Total Revenues	Borrowing	Transfers In	Revenues & Other Sources
	BRADBURY	94,038	9,612	8,935				4,609			4,609		611	1,788	15,943			15,943
	DAILEY	99,431	8,186	8,186		340	10,788	14,637			25,425		719		34,670			34,670
	EAST SIDE	721,217	64,311	64,116		2,113		22,025			22,025		1,584	3,532	93,370			93,370
	GREENBUSH	450,139	106,417	108,148		26,198	12,518	57,261			69,779		4,853	854	209,832			209,832
	HAYLAND	164,738	28,549	28,202			36,419	23,698			60,117		643	848	89,810		1,083	90,893
	ISLE HARBOR	303,951	27,857	29,409	1,629	39		13,230			13,230		2,774	1,737	48,818			48,818
	KATHIO	574,777	100,011	99,292		74		29,134			29,134		12,621	8,750	149,871			149,871
	LEWIS	39,315	10,811	14,658			9,753	3,841			13,594		358		28,610			28,610
	MILACA	634,465	68,814	69,082			5,782	30,551			36,333		1,141	409	106,965	125,000		231,965
	MILO	403,961	41,271	41,077			28,640	38,956			67,596	111	453	766	110,003			110,003
	MUDGETT	28,052	4,316	4,316				3,532			3,532		227		8,075			8,075
	ONAMIA	210,705	32,952	38,282	1,969			9,355			9,355	4	3,603	56	53,269			53,269
	PAGE	265,620	32,392	35,985		379		19,138			19,138		548	2,001	58,051			58,051
	PRINCETON	976,168	149,412	149,439	11,700	30,392		51,926			51,926	11,562	9,457	28,124	292,600			292,600
45	SOUTH HARBOR	1,043,311	106,731	105,769		3,775		26,577			26,577	861	2,683		139,665			139,665
	County Total	6,834,015	860,149	871,128	15,298	63,535	124,616	445,222	10,962		580,800	13067	46,573	50,617	1,641,018	125,000	1,083	1,767,101
N	IORRISON																	
	AGRAM	250,330	47,264	54,214				14,818			14,818		2,001	296	71,329	77,400	36,821	185,550
	BELLE PRAIRIE	847,405	145,431	145,959	926	356		45,004	188	188	45,380	4,270	354	652	197,897			197,897
	BELLEVUE	736,665	155,819	156,025				28,553			28,553	60	6,570	4,126	195,334			195,334
	BUCKMAN	298,054	62,749	51,131			37,596	40,861			78,457		671	240	130,499			130,499
	BUH	206,310	14,559	14,598				49,210			49,210		12,617	378	76,803	2,000		78,803
	CULDRUM	199,027	30,650	31,758		13		56,120	2,000		58,120	9,874	11,173	548	111,486			111,486
	CUSHING	345,022	47,134	52,644		25		57,300			57,300		2,527	4,692	117,188			117,188
	DARLING	357,735	46,878	47,709				26,058	3,000		29,058	2,990	4,336		84,093			84,093
	ELMDALE	336,708	47,112	48,146				73,571	2,000		75,571	5,224	6,924	620	136,485			136,485
	GRANITE	142,143	29,871	28,419				30,904			30,904		1,287	12	60,622			60,622
	GREEN PRAIRIE	299,955	30,865	29,953			1,858	20,457	1,450		23,765	107		1,477	55,302			55,302
	HILLMAN	67,974	13,028	14,237				13,069			13,069	8	1,176	289	28,779			28,779
	LAKIN	128,763	33,245	36,537	2,500	12		27,368			27,368		451	31	66,899	25,000		91,899
	LEIGH	88,183	3,124	3,250				12,700		374	13,074		234	6,777	23,335			23,335
	LITTLE FALLS	963,796	99,503	106,715	6,600	508		53,633	49,096		102,729		4,424	6,052	227,028			227,028
	MORRILL	203,395	31,859	31,859		88		48,370			48,370			3,546	83,863			83,863
	MOTLEY	99,236	11,445	12,649		4		4,555			4,555	17	2,198		19,423			19,423

							INTE	RGOVEI	KNMENTA	AL REVE	NUES							Total
	Name of Town	Taxable Tax Capacity	Tax Levy Payable 2001	Taxes	Special Assess- ments	Licenses and Permits	Federal Grants	State Grants	County Grants	Local Units Grants	Total	Charges for Services	Interest Earnings	All Other Revenues	Total Revenues	Borrowing	Transfers In	Revenues & Other Sources
	MOUNT MORRIS	59,535	13,027	13,531			5,088	2,808			7,896		447		21,874			21,874
	PARKER	179,049	28,537	29,277		38	6,867	37,795			44,662	2,874	2,509	7	79,367			79,367
	PIERZ	225,997	48,996	47,583		25	23,516	16,505			40,021		2,401	767	90,797			90,797
	PIKE CREEK	406,371	104,840	106,017	2,046			39,862			39,862	6,925	4,989	287	160,126			160,126
	PLATTE	116,286	16,625	17,821				24,243			24,243		858	16	42,938			42,938
	PULASKI	218,882	23,781	23,665				18,821			18,821		748	10,821	54,055		10,000	64,055
	RAIL PRAIRIE	168,257	12,158	12,498				7,573			7,573	216	4,450		24,737			24,737
	RICHARDSON	384,284	107,369	107,530		643		28,994			28,994	7,546	1,596	45	146,354		387	146,741
	RIPLEY	232,434	56,970	57,940		25		36,521			36,521		1,235	12	95,733			95,733
	ROSING	99,612	18,008	18,349				6,194			6,194		3,510		28,053			28,053
	SCANDIA VALLEY	1,606,901	272,321	275,759		214		81,077	3,000		84,077	19,329	2,291	13,328	394,998		14,798	409,796
	SWAN RIVER	306,867	32,359	32,696				52,181			52,181	2,782	3,442	2,716	93,817			93,817
	SWANVILLE	201,320	19,144	19,282				45,634			45,634	420	780	2	66,118			66,118
	TWO RIVERS	212,202	44,000	49,899				38,285			38,285		1,362	5,836	95,382			95,382
46	County Total	9,988,698	1,648,671	1,677,650	12,072	1,951	74,925	1,039,044	60,734	562	1,175,265	62642	87,561	63,573	3,080,714	104,400	62,006	3,247,120
ľ	MOWER																	
	ADAMS	421,537	76,728	78,976			5,469	54,412			59,881	1,339	3,176		143,372			143,372
	AUSTIN	686,672	67,796	68,933	125			55,972			55,972		12,030	3,419	140,479			140,479
	BENNINGTON	423,267	66,742	67,901			40,085	28,053			68,138	4	1,062	1,119	138,224	13,653	22,469	174,346
	CLAYTON	459,476	65,673	63,948			7,958	21,831	96		29,885	626	2,199		96,658			96,658
	DEXTER	391,459	92,973	94,754				64,168			64,168		605	29,524	189,051		414	189,465
	FRANKFORD	358,494	92,363	98,000				33,998			33,998		5,011	200	137,209			137,209
	GRAND MEADOW	461,334	57,596	57,596	439			24,254			24,254		756		83,045			83,045
	LANSING	726,631	187,757	187,757	75	513		76,198			76,198	5,680	15,174	3,731	289,128			289,128
	LE ROY	366,129	50,573	45,906				87,144			87,144		299		133,349			133,349
	LODI	520,970	71,429	91,715	37,367			30,616			30,616	1,035	1,496	1,518	163,747			163,747
	LYLE	388,972	77,323	70,152			18,029	62,780			80,809	2,118	190	2,872	156,141	37,377		193,518
	MARSHALL	388,949	62,336	60,883	257		6,483	38,544			45,027	3,944	6,531	1,140	117,782			117,782
	NEVADA	411,331	78,953	78,621				49,693			49,693		300	2,893	131,507	35,000		166,507
	PLEASANT VALLEY	352,368	55,324	55,274				46,002			46,002	2,711	114		104,101			104,101
	RACINE	395,789	88,855	88,855	4,500		36,995	50,090			87,085	775	5,446	1,796	188,457			188,457
	RED ROCK	563,165	74,722	74,722			60,346	33,300	116		93,762		2,256	84	170,824	10,100		180,924
	SARGEANT	432,324	48,998	49,017			11,591	44,506	331		56,428	1,909	1,641		108,995			108,995
	UDOLPHO	427,959	70,914	70,242				59,534			59,534		1,813	2,081	133,670			133,670

							INTE	RGOVEI	RNMENTA	AL REVEN	NUES							Total
	Name of Town	Taxable Tax Capacity	Tax Levy Payable 2001		Special Assess- ments	Licenses and Permits	Federal Grants	State Grants	County Grants	Local Units Grants	Total	Charges for Services	Interest Earnings	All Other Revenues	Total Revenues	Borrowing	Transfers In	Revenues & Other Sources
	WALTHAM	353,236	45,174	43,397			18,783	85,926			104,709		1,138	4,882	154,126			154,126
	WINDOM	397,723	76,781	75,328			2,633	38,065	1,181		41,879		6,439	5,416	129,062			129,062
	County Total	8,927,785	1,509,010	1,521,977	42,763	513	208,372	985,086	1,724		1,195,182	20141	67,676	60,675	2,908,927	96,130	22,883	3,027,940
м	JRRAY																	
	BELFAST	323,436	22,627	23,144				25,218			25,218		2,509		50,871			50,871
	BONDIN	392,496	31,698	31,181		90		27,471	20,523		47,994		2,606		81,871			81,871
	CAMERON	191,648	24,513	24,836	;			34,665			34,665	4	5,845	1,535	66,885			66,885
	CHANARAMBIE	193,347	39,377	39,377		10		27,584			27,584	300	1,002	92	68,365			68,365
	DES MOINES RIVER	259,301	19,270	19,270)			32,564	182		32,746		2,239		54,255			54,255
	DOVRAY	343,564	29,983	30,672	525			29,708			29,708	30,045	1,347		92,297		10,000	102,297
	ELLSBOROUGH	170,687	28,158	29,400)			60,412			60,412		1,678	244	91,734			91,734
	FENTON	287,507	13,480	13,822				21,850			21,850		5,104		40,776			40,776
47	HOLLY	405,375	33,366	44,064				19,101			19,101		2,708	4,167	70,040	18,000		88,040
	IONA	290,370	16,732	16,588				37,934	917		38,851	2	1,855	19	57,315			57,315
	LAKE SARAH	458,642	34,393	34,393				26,733			26,733		556	2	61,684			61,684
	LEEDS	253,408	18,063	18,384				25,086			25,086			751	44,221			44,221
	LIME LAKE	335,458	52,132	52,067				26,667			26,667		6,005	9	84,748			84,748
	LOWVILLE	278,601	30,443	29,604				24,882			24,882		3,760	63	58,309			58,309
	MASON	414,619	40,815	41,886	·	431		26,795			26,795		1,876	3,129	74,117			74,117
	MOULTON	233,318	11,620	11,745	426			29,786			29,786	4	3,128		45,089			45,089
	MURRAY	327,532	33,221	34,289				26,425			26,425		84	345	61,143	17,725		78,868
	SHETEK	545,801	65,927	66,464		30		24,062	11,618		35,680	1,305	734	124	104,337			104,337
	SKANDIA	224,200	35,800	35,848				26,004			26,004		1,830	6	63,688			63,688
	SLAYTON	344,099	33,460	34,870				41,686			41,686		745	620	77,921			77,921
	County Total	6,273,409	615,078	631,904	951	561		594,633	33,240		627,873	31660	45,611	11,106	1,349,666	35,725	10,000	1,395,391
NI	COLLET																	
	BELGRADE	982,687	177,778	191,921	31,896		9,525	69,744			79,269	492	6,530	39,830	349,938	20,000		369,938
	BERNADOTTE	509,360	32,325	32,126	;			11,860			11,860	8,666	4,579	379	57,610	126,730		184,340
	BRIGHTON	187,985	19,855	20,057				13,666			13,666	4	1,175	1,169	36,071		7,000	43,071
	COURTLAND	594,396	70,751	70,682				34,685			34,685	54	189	1,957	107,567	22,769		130,336
				69,179														, /

							INTE	RGOVEI	RNMENTA	AL REVEN	UES							Total
	Name of Town	Taxable Tax Capacity	Tax Levy Payable 2001	Taxes	Special Assess- ments	Licenses and Permits	Federal Grants	State Grants	County Grants	Local Units Grants	Total	Charges for Services	Interest Earnings	All Other Revenues	Total Revenues	Borrowing	Transfers In	Revenues & Other Sources
	LAFAYETTE	844,995	120,293	81,852	2			48,556	37,574		86,130	13,382			181,364	50,000		231,364
	LAKE PRAIRIE	826,535	104,078	103,334	3,195	4	13,191	31,623			44,814	7,388	1,723		160,458			160,458
	NEW SWEDEN	538,614	32,398	32,437				15,834			15,834		1,768	9,405	59,444	7,000		66,444
	NICOLLET	475,558	62,061	63,968	3			41,159			41,159	2,687	322	14,072	122,208	31,000		153,208
	OSHAWA	645,421	55,209	65,791				21,716			21,716	375	992	9,835	98,709	60,000		158,709
	RIDGELY	152,667	20,893	27,660)			3,662			3,662			3,307	34,629			34,629
	TRAVERSE	436,231	6,325	6,336	·			14,507			14,507		1,541	58	22,442			22,442
	WEST NEWTON	512,043	43,992	45,818	3	12		26,477			26,477	6,552	649	10,027	89,535			89,535
	County Total	7,049,601	814,532	811,161	35,091	16	22,716	350,798	37,574		411,088	39600	20,303	101,791	1,419,050	327,499	7,000	1,753,549
NO	BLES																	
	BIGELOW	342,793	29,631	29,192	2		26,231	28,262			54,493		130	247	84,062		419	84,481
	BLOOM	327,524	38,458	39,106				20,881			20,881		94		60,081			60,081
5	DEWALD	354,522	38,657	38,657				33,211	18,135		51,346		2,919	591	93,513			93,513
	ELK	407,694	42,621	42,621				56,254			56,254		2,669	319	101,863			101,863
	GRAHAM LAKES	297,440	30,382	30,946				22,364			22,364		2,867	500	56,677			56,677
	GRAND PRAIRIE	278,354	24,300	24,343	3		34,877	17,468			52,345		3,090	900	80,678			80,678
	HERSEY	363,880	34,005	33,838	3			24,189			24,189		7,733		65,760			65,760
	INDIAN LAKE	341,800	29,634	29,462	2			24,704	116		24,820	430	4,245	3	58,960			58,960
	LARKIN	284,345	23,000	22,336	·			24,357			24,357		682	72	47,447			47,447
	LEOTA	313,078	23,045	23,470)			35,872			35,872	4	3,143	26,552	89,041			89,041
	LISMORE	265,000	30,687	30,687				24,342			24,342		291	349	55,669			55,669
	LITTLE ROCK	323,335	40,109	40,090)			31,395			31,395	4	6,595	133	78,217			78,217
	LORAIN	469,389	33,908	34,049)			24,118			24,118		444	68	58,679			58,679
	OLNEY	321,220	41,286	41,204	۰ ۱			16,958			16,958		250	477	58,889			58,889
	RANSOM	302,990	38,141	32,216				31,483			31,483	4	3,059	23	66,785			66,785
	SEWARD	351,879	33,562	35,110)			27,202			27,202		4,077		66,389			66,389
	SUMMIT LAKE	330,832	30,314	29,661				31,913			31,913		817	1,272	63,663			63,663
	WESTSIDE	263,981	38,291	37,791				32,016			32,016		4,803	1,253	75,863		111,500	187,363
	WILMONT	300,717	39,482	39,647				24,406			24,406		3,927	713	68,693			68,693
	WORTHINGTON	394,965	35,049	35,048	3			26,851			26,851		2,372		64,271			64,271
	County Total	6,635,738	674,562	669,474			61,108	558,246	18,251		637,605	442	54,207	33,472	1,395,200		111,919	1,507,119

							INTE	KGUVEF		AL REVEN	UES							Total
	Name of Town	Taxable Tax Capacity	Tax Levy Payable 2001	Taxes	Assess-	Licenses and Permits	Federal Grants	State Grants	County Grants	Local Units Grants	Total	Charges for Services	Interest Earnings	All Other Revenues	Total Revenues	Borrowing	Transfers In	Revenues & Other Sources
NC	DRMAN																	
	ANTHONY	188,171	17,116	18,230				11,993			11,993		216	38	30,477			30,477
	BEAR PARK	94,763	27,584	27,281				19,489			19,489		759	156	47,685			47,685
	FLOM	115,814	19,206	25,971				37,814			37,814	4	7,513	2,041	73,343			73,343
	FOSSUM	76,252	13,025	13,403				13,476	463		13,939	240	169	177	27,928			27,928
	GOOD HOPE	139,136	15,291	15,709				9,682			9,682		3,416	900	29,707			29,707
	GREEN MEADOW	103,422	9,054	10,791				18,458			18,458		768	195	30,212		4,500	34,712
	HALSTAD	249,713	10,605	11,268				17,587			17,587		4,828	1,215	34,898	5,000		39,898
	HEGNE	192,991	10,332	10,254	. 8		173	8,115			8,288		1,039	1,200	20,789			20,789
	HENDRUM	253,631	32,224	30,393				18,042	3,583		21,625		419		52,437			52,437
	HOME LAKE	74,311	12,542	13,506				23,717			23,717	200	1,030		38,453			38,453
	LAKE IDA [1]	99,941	9,795															
	LEE	244,974	30,987	30,630				16,181			16,181		2,581	2,017	51,409			51,409
~	LOCKHART	168,118	15,192	15,999				9,133			9,133		389	534	26,055			26,055
49	MARY	202,377	25,002	23,995				11,997			11,997		925	98	37,015			37,015
	MCDONALDSVILLE	372,212	15,119	14,820		15		35,074			35,074		4,178	225	54,312			54,312
	PLEASANT VIEW	201,366	12,001	12,031				10,162			10,162		1,703		23,896		10,000	33,896
	ROCKWELL	73,969	23,957	24,936				12,494			12,494		908	3	38,341			38,341
	SHELLY	186,479	29,257	29,221				15,393			15,393		1,836		46,450			46,450
	SPRING CREEK	77,820	10,814	10,675				10,644			10,644		2,007		23,326			23,326
	STRAND	67,384	6,620	6,626			1,340	11,014	218		12,572	63	1,028		20,289			20,289
	SUNDAL	81,970	16,589	17,107				17,555			17,555	4	1,338	89	36,093		2,000	38,093
	WAUKON	106,261	13,641	13,061			3,527	16,838			20,365	203	360	95	34,084			34,084
	WILD RICE	107,512	15,974	16,896				23,955	642		24,597	4	2,469	233	44,199			44,199
	WINCHESTER	200,335	16,756	16,660				17,249			17,249		833		34,742			34,742
	County Total	3,678,922	408,683	409,463	8	15	5,040	386,062	4,906		396,008	718	40,712	9,216	856,140	5,000	16,500	877,640
OI	MSTED																	
	CASCADE	2,665,063	338,809	339,042				73,137	2,122		75,259	2,242	8,630		425,173			425,173
	DOVER	384,371	62,250	65,109				35,766			35,766		1,193	1,407	103,475			103,475
	ELMIRA	346,397	43,939	32,808				28,871			28,871	116	658	53	62,506			62,506
	EYOTA	469,903	79,665	84,353				32,675	14,152		46,827	3,609	953		135,742	30,000		165,742
	FARMINGTON	422,276	73,285	74,061				64,886			64,886		879		139,826			139,826
		-	-					-										

						INTE	RGOVEF	KNMENTA	AL REVER	NUES							Total
Name of Town	Taxable Tax Capacity	Tax Levy Payable 2001	Taxes	Special Assess- ments	Licenses and Permits	Federal Grants	State Grants	County Grants	Local Units Grants	Total	Charges for Services	Interest Earnings	All Other Revenues	Total Revenues	Borrowing	Transfers In	Revenues & Other Sources
HIGH FOREST	801,628	108,460	108,460	7,693	600		18,491			18,491		2,978	524	138,746			138,746
KALMAR	1,125,839	118,449	120,743				27,642			27,642	105,652	7,175	3,477	264,689			264,689
MARION	3,112,076	396,883	402,297	12,354	10		139,979			139,979		17,897	731	573,268			573,268
NEW HAVEN	713,754	92,509	91,409	745	100		62,907	9,347		72,254	33,415	4,291	240	202,454			202,454
ORION	384,679	41,368	44,638				32,026			32,026	200	1,073	702	78,639			78,639
ORONOCO	1,354,609	174,026	175,805	9,164			41,606			41,606	4	2,901	24,397	253,877			253,877
PLEASANT GROVE	490,329	74,702	79,661				28,354			28,354	2	540	5,911	114,468			114,468
QUINCY	318,579	32,568	36,323				25,223	1,970	839	28,032		269	2,233	66,857	25,000		91,857
ROCHESTER	2,799,929	448,632	450,890)			121,557	9,256		130,813		7,709	21,698	611,110	32,724		643,834
ROCK DELL	424,024	52,524	55,137		15,417		27,803			27,803	2,543	766	142	101,808			101,808
SALEM	661,188	68,400	72,866	;			50,803			50,803		8,301	4,075	136,045			136,045
VIOLA	479,013	59,603	61,896				39,135			39,135		2,154	1,453	104,638			104,638
County Total	18,384,131	2,383,664	2,415,507	84,198	16,127		895,356	36,847	839	933,042	150464	70,614	67,043	3,736,995	87,724		3,824,719
O OTTER TAIL																	
AASTAD	189,742	24,799	26,528				38,852			38,852		2,056		67,436			67,436
AMOR	820,525	97,125	97,125	2,553			43,433	47,179		90,612		4,490		194,780		20,000	214,780
AURDAL	700,717	46,528	46,545		70		61,523		31,880	93,403	860	9,912	728	151,518			151,518
BLOWERS	96,469	16,130	16,011				30,747			30,747	2	551		47,311			47,311
BLUFFTON	174,610	21,169	20,803				27,068			27,068	4	2,364	410	50,649			50,649
BUSE	393,260	24,913	26,111	10,965	215		22,034			22,034	4	7,990	1,067	68,386		38,076	106,462
BUTLER	112,244	14,774	14,774				29,020			29,020		617	828	45,239			45,239
CANDOR	357,740	70,406	71,600	195	54		48,643			48,643	2,062	1,676	54	124,284			124,284
CARLISLE	238,802	18,789	19,227	1,156			13,927			13,927		1,248		35,558			35,558
CLITHERALL	636,310	109,757	105,990)	93		43,038			43,038		3,358	8	152,487			152,487
COMPTON	286,246	33,895	33,184		1,046		43,471			43,471		1,322	4,481	83,504			83,504
CORLISS	303,959	46,788	46,823		4		33,854			33,854	547	1,318		82,546			82,546
DANE PRAIRIE	576,987	39,068	39,252	1,122			34,770			34,770	380	1,271	113	76,908			76,908
DEAD LAKE	417,962	54,155	54,273		40		26,106			26,106	3,903	613	1,144	86,079		28,600	114,679
DEER CREEK	121,325	19,486	19,486	;			22,777			22,777		519	1,686	44,468			44,468
DORA	650,962	127,770	129,914	13,067	104		42,757			42,757	4	5,946	4,815	196,607			196,607
DUNN	2,320,388	165,119	166,157	440	300		83,326			83,326	1,778	22,210		274,211			274,211
EAGLE LAKE	369,365	93,282	96,694	33,271			66,154			66,154		5,527	518	202,164			202,164
EASTERN	108,077	23,518	23,698				34,952		1,366	36,318	47	5,962	728	66,753			66,753
EDNA	884,551	217,423	215,609	72,427			52,878			52,878		9,751	1,902	352,567			352,567

							INTE	RGOVEF	KNMENT A	AL REVEN	UES							Total
	Name of Town	Taxable Tax Capacity	Tax Levy Payable 2001	Taxes	Assess-	Licenses and Permits	Federal Grants	State Grants	County Grants	Local Units Grants	Total	Charges for Services	Interest Earnings	All Other Revenues	Total Revenues	Borrowing	Transfers In	Revenues & Other Sources
	EFFINGTON	126,797	26,772	26,864				30,406			30,406	25	19,805	144	77,244			77,244
	ELIZABETH	477,628	103,808	106,308	18,888			50,427			50,427	3,288	9,827		188,738		279	189,017
	ELMO	152,315	22,489	23,727	633			23,605	30		23,635	46	3,936	400	52,377		15,000	67,377
	ERHARDS GROVE	168,075	35,197	36,240	550			41,963			41,963	2	1,109		79,864			79,864
	EVERTS	1,139,162	64,705	63,458	3,022	129		32,800			32,800		1,396	4	100,809			100,809
	FERGUS FALLS	584,406	70,456	70,917		642	16,698	39,637			56,335		6,942	279	135,115			135,115
	FOLDEN	137,330	34,458	36,447				36,508			36,508		366	2,101	75,422			75,422
	FRIBERG	384,646	29,333	29,813		315		39,474			39,474	4	1,690	3,628	74,924			74,924
	GIRARD	1,104,715	104,274	137,770	62,618	460		40,026	38,570		78,596	1,885	5,827		287,156	94,472		381,628
	GORMAN	312,918	58,103	79,295				52,357			52,357		880	288	132,820			132,820
	HENNING	293,796	46,202	45,841	5,308	1,331		25,623			25,623	919	1,811		80,833			80,833
	HOBART	801,144	131,347	132,517	256			38,914			38,914		5,580	12,965	190,232			190,232
	HOMESTEAD	116,919	17,564	18,910				40,780			40,780		1,615	2,226	63,531			63,531
	INMAN	139,896	13,029	14,104	242	38		29,625			29,625		5,965	1,825	51,799			51,799
51	LEAF LAKE	347,803	42,504	40,351	2,600	110		32,351			32,351	466	482		76,360			76,360
,	LEAF MOUNTAIN	160,151	29,509	31,632		40		33,143			33,143	2,121	3,045	562	70,543			70,543
	LIDA	896,542	109,854	109,655	9,269			57,112	163		57,275		17,135		193,334			193,334
	MAINE	724,957	83,226	83,459	4,586			41,477			41,477	9,676	236		139,434			139,434
	MAPLEWOOD	155,803	22,504	24,825				23,317			23,317	2,947	701	3,334	55,124			55,124
	NEWTON	277,512	25,154	26,054				58,736			58,736		6,740	605	92,135			92,135
	NIDAROS [1]	338,929	47,702															
	NORWEGIAN GROVE	165,241	20,238	20,698			29,521	37,494			67,015	4,262	6,777	250	99,002			99,002
	OAK VALLEY	104,343	13,994	14,495	468			44,266	39		44,305		2,587	903	62,758			62,758
	ORWELL	182,544	10,121	13,018			5,442	18,600			24,042		3,388	125	40,573			40,573
	OSCAR	191,072	19,531	19,896				21,231			21,231	248	709	195	42,279			42,279
	OTTERTAIL	858,022	84,266	83,220	6,158	40		25,350			25,350	1,000	6,396	6,744	128,908			128,908
	OTTO	284,892	38,355	37,083				34,913	799		35,712	3,660	1,129	613	78,197			78,197
	PADDOCK	100,755	18,329	18,408				41,499			41,499		625	53	60,585			60,585
	PARKERS PRAIRIE	182,084	32,176	32,280				26,027			26,027		1,516	320	60,143			60,143
	PELICAN	343,175	47,855	49,251		79		43,237			43,237	1,288	4,784	25	98,664			98,664
	PERHAM	572,302	61,516	62,098	9,360	320		56,346	5,724		62,070	4	5,386	852	140,090			140,090
	PINE LAKE	485,265	64,219	64,304		132		54,914			54,914	2,785	3,370	850	126,355			126,355
	RUSH LAKE	701,238	90,355	90,355	800	63		43,736			43,736		601	1,100	136,655			136,655
	SCAMBLER	692,975	73,995	74,435		1,960		35,876	9,850		45,726		3,694	3,162	128,977			128,977
	ST. OLAF	195,541	32,602	32,327				41,069			41,069	3,769	4,309	2,272	83,746			83,746
	STAR LAKE	370,863	49,566	55,297				21,590			21,590		1,026	3,153	81,066			81,066

							INTE	KGUVEI	XNMENT <i>A</i>	AL KEVE	NUES							Total
	Name of Town	Taxable Tax Capacity	Tax Levy Payable 2001	Taxes	Special Assess- ments	Licenses and Permits	Federal Grants	State Grants	County Grants	Local Units Grants	Total	Charges for Services	Interest Earnings	All Other Revenues	Total Revenues	Borrowing	Transfers In	Revenues & Other Sources
	SVERDRUP	403,726	41,474	41,474		36		54,372			54,372	36,061	318	31,122	163,383	40,000		203,383
	TORDENSKJOLD	321,959	21,803	21,862		50		31,210			31,210		3,105	7,226	63,453			63,453
	TRONDHJEM	182,929	24,974	25,114				26,202			26,202			4,469	55,785			55,785
	TUMULI	336,065	31,986	33,274		84		23,425			23,425	2,872	2,734		62,389		33,200	95,589
	WESTERN	202,685	19,385	20,248				30,358			30,358		4,670	2,682	57,958			57,958
	WOODSIDE	100,989	13,772	13,889				34,392			34,392	231	2,613	3,345	54,470			54,470
	County Total	25,580,350	3,193,596	3,231,017	259,954	7,755	51,661	2,313,718	102,354	33,246	2,500,979	87150	243,526	116,304	6,446,685	134,472	135,155	6,716,312
PE	ENNINGTON																	
	BLACK RIVER	56,117	4,314	4,314				3,231	6,886		10,117		182		14,613			14,613
	BRAY	65,869	5,240	8,251				5,527	81		5,608		21	178	14,058			14,058
	CLOVER LEAF	51,007	4,599	4,952				7,769	490		8,259		6		13,217			13,217
	DEER PARK	35,882	977	1,241				5,889			5,889		56	723	7,909			7,909
52	GOODRIDGE	44,693	5,748	6,844				10,580			10,580	421	482		18,327			18,327
	HICKORY	33,192	6,894	7,274				8,015			8,015		421		15,710			15,710
	HIGHLANDING	63,233	4,859	4,859				13,260			13,260		276	292	18,687			18,687
	KRATKA	134,949	20,279	20,780				5,948			5,948		100		26,828			26,828
	MAYFIELD	108,583	15,623	17,950				5,835			5,835		524		24,309			24,309
	NORDEN	290,640	13,969	16,915		40		14,018			14,018		47	172	31,192			31,192
	NORTH	308,733	46,310	46,609	10,358	325		19,802			19,802	676	6,175		83,945			83,945
	NUMEDAL	119,472	11,501	11,599				8,630	441		9,071		213	9	20,892			20,892
	POLK CENTRE	39,976	706	1,089				6,734			6,734		1,118		8,941			8,941
	REINER	40,896	10,675	10,692				7,267			7,267			374	18,333			18,333
	RIVER FALLS	288,473	12,338	12,465				6,543			6,543		1,167	7	20,182			20,182
	ROCKSBURY	560,275	81,935	81,921	9,324	200		38,450			38,450		7,258		137,153			137,153
	SANDERS	223,009	4,536	5,308		15		11,149			11,149		3,874	289	20,635			20,635
	SILVERTON	207,748	15,608	16,647				5,685			5,685		1,844	10,583	34,759			34,759
	SMILEY	193,357	24,483	24,483				15,277			15,277		1,281		41,041			41,041
	STAR	42,190	6,278	6,218				16,442			16,442	676	114	203	23,653		1,250	24,903
	WYANDOTTE	44,967	3,017	2,969				6,771			6,771		1,007		10,747			10,747
	County Total	2,953,261	299,889	313,380	19,682	580		222,822	7,898		230,720	1773	26,166	12,830	605,131		1,250	606,381

								KGUVER	XINIVLE IN LA	AL KEVEP	NUES							Total
	Name of Town	Taxable Tax Capacity	Tax Levy Payable 2001	Taxes	Special Assess- ments	Licenses and Permits	Federal Grants	State Grants	County Grants	Local Units Grants	Total	Charges for Services	Interest Earnings	All Other Revenues	Total Revenues	Borrowing	Transfers In	Revenues & Other Sources
1	PINE																	
	ARLONE	148,088	21,374	20,390)			19,996			19,996				40,386			40,386
	ARNA	95,162	20,654	20,654	6,090	1,450	12,959	14,611			27,570	2,863	3,786		62,413		10,000	72,413
	BARRY	347,848	20,958	20,926	;	2,665		12,514			12,514	4		488	36,597			36,597
	BIRCH CREEK	116,686	24,772	25,106	;	4		18,415			18,415	1,853	1,262	404	47,044			47,044
	BREMEN	154,864	39,888	43,593		1,671		13,670			13,670	3,682	1,125		63,741			63,741
	BROOK PARK	160,564	34,913	43,302		830		18,824			18,824	4	2,161	2,205	67,326			67,326
	BRUNO	94,365	15,315	20,241	42	4		4,590	125		4,715	12	349		25,363			25,363
	CHENGWATANA	481,258	95,058	97,222		11,666		30,605	9,649		40,254	1,440	1,371	4	151,957			151,957
	CLOVER	200,144	6,534	6,534	6,572	1,485		16,455			16,455	270	854		32,170			32,170
	CROSBY	50,029	5,226	5,831				3,991	4,133		8,124		175		14,130			14,130
	DANFORTH	76,471	7,211	14,876	9,036	25		4,486	325		4,811	105	767	710	30,330			30,330
	DELL GROVE	376,373	47,837	50,435	953	971		18,997			18,997		1,795	3,225	76,376			76,376
	FINLAYSON	211,194	41,950	45,923		150		22,768			22,768	5,248	478	110	74,677	52,973		127,650
53	FLEMING	71,422	9,001	13,538				6,289			6,289		1,780	326	21,933			21,933
	HINCKLEY	312,549	40,672	42,507		2,080		67,137			67,137		15,083	8,209	135,016			135,016
	KERRICK	131,269	12,964	15,899		72		9,109			9,109		2,744	608	28,432			28,432
	KETTLE RIVER	232,235	55,291	55,202		1,855		58,208			58,208	4,613	4,913	3,172	127,963			127,963
	MISSION CREEK	246,456	34,458	34,475	·			21,739			21,739	2,793	527	10,202	69,736			69,736
	MUNCH	106,337	16,406	17,737		4,499		17,351			17,351	2,728	1,845	2	44,162			44,162
	NEW DOSEY	99,562	11,443	22,675	15,012	30		8,867			8,867	924	943	2,353	50,804		49,000	99,804
	NICKERSON	94,303	21,057	25,931		130		15,253			15,253	156	2,590	200	44,260			44,260
	NORMAN	118,885	55,838	54,050)	1,030		27,216			27,216		895	7,967	91,158	17,000		108,158
	OGEMA	133,998	11,349	13,742	204		1,448	10,545			11,993	224	36	255	26,454			26,454
	PARK	34,895	12,262	13,698		10		2,677			2,677	4	442		16,831			16,831
	PARTRIDGE	189,732	40,540	43,317		1,700	16,544	37,157			53,701	4	175	206	99,103		8,000	107,103
	PINE CITY	779,820	99,248	101,295	176	5,275		31,947			31,947	10,815	37,452	1,321	188,281		17,000	205,281
	PINE LAKE	395,531	100,975	113,704		15,295		18,206			18,206	16	2,071	1,361	150,653		25,722	176,375
	POKEGAMA	1,549,234	282,395	300,269	229,556	654		41,479			41,479	127,703	39,060	21,715	760,436		4,400	764,836
	ROYALTON	381,421	40,576	46,290)	5,685		24,128			24,128	3,395	2,358		81,856		32,635	114,491
	SANDSTONE	296,749	40,476	40,213		130		20,339	1,658		21,997	5,076	67	212	67,695	9,859		77,554
	STURGEON LAKE	147,079	37,556	46,175	·	1,410		19,223			19,223		7,610	3,347	77,765			77,765
	WILMA	72,673	16,080	17,907		18		9,168			9,168	1,045	130	1,068	29,336			29,336

							INTE	RGOVE	RNMENTA	AL REVE	NUES							Total
	Name of Town	Taxable Tax Capacity	Tax Levy Payable 2001		Assess-	Licenses and Permits	Federal Grants	State Grants	County Grants	Local Units Grants	Total	Charges for Services	Interest Earnings	All Other Revenues	Total Revenues	Borrowing	Transfers In	Revenues & Other Sources
	WINDEMERE	1,207,664	159,932	168,302	18,949	13,615		39,213			39,213	1,591	2,038	21,380	265,088	23,330		288,418
	County Total	9,114,860	1,480,209	1,601,959	286,590	74,409	30,951	685,173	15,890		732,014	176568	136,882	91,050	3,099,472	103,162	146,757	3,349,391
PI	PESTONE																	
	AETNA	635,875	17,970	17,865	104			22,001			22,001		5,227		45,197			45,197
	ALTONA	214,328	5,598	5,598				17,346			17,346	870	6,474	443	30,731			30,731
	BURKE	217,161	14,788	15,863				20,476			20,476		2,205	47	38,591			38,591
	EDEN	308,741	26,305	26,248	759			24,245			24,245		432		51,684			51,684
	ELMER	273,728	15,502	15,502				19,724			19,724		832	150	36,208			36,208
	FOUNTAIN PRAIRIE	274,121	22,236	30,000				30,158			30,158				60,158			60,158
	GRANGE	348,687	23,909	23,288				19,027			19,027		301	62	42,678			42,678
	GRAY	326,497	23,339	23,079				16,144			16,144		601	58	39,882			39,882
	OSBORNE	235,210	18,645	19,321				26,161			26,161		9,329	4,436	59,247			59,247
54	ROCK	291,239	19,301	19,301				20,872			20,872		2,729	1,159	44,061			44,061
	SWEET	451,332	45,269	45,269				16,727			16,727		2,907	2,300	67,203			67,203
	TROY	344,221	22,760	22,648		55		17,760			17,760		1,126		41,589			41,589
	County Total	3,921,140	255,622	263,982	863	55		250,641			250,641	870	32,163	8,655	557,229			557,229
PO	DLK																	
	ANDOVER	303,848	59,081	58,765				30,181			30,181		4,030	536	93,512			93,512
	ANGUS	212,648	23,464	23,791				20,036			20,036		855	190	44,872			44,872
	BADGER	67,195	21,232	23,501				21,519			21,519		696	8	45,724			45,724
	BELGIUM	80,207	18,375	18,375				19,788	6,542		26,330		233		44,938			44,938
	BRANDSVOLD	86,801	24,657	24,583			11,119	25,823			36,942		557		62,082			62,082
	BRANDT	76,840	13,493	13,163				6,349			6,349		152		19,664			19,664
	BRISLET	115,192	11,072	11,072				19,345			19,345		1,767		32,184			32,184
	BYGLAND	247,883	13,614	13,063				12,269			12,269		4,316		29,648			29,648
	CHESTER	302,160	33,255	33,255				14,355			14,355		1,111	48	48,769			48,769
	COLUMBIA	105,574	31,943	32,978				41,171			41,171	4	2,593	1,577	78,323			78,323
	CROOKSTON	289,400	36,878	36,756			6,100	34,295			40,395	705	64	87	78,007		252	78,259
	EDEN	134,607	17,706	17,708				22,656			22,656	278	1,912	607	43,161			43,161
	ESTHER	139,930	15,360	15,178			8,078	21,609			29,687		53		44,918		660	45,578
	EUCLID	243,626	33,179	33,179		63		25,313			25,313		1,317		59,872			59,872

							INTE	RGOVEF	KNMENT A	AL REVEN	UES							Total
	Name of Town	Taxable Tax Capacity	Tax Levy Payable 2001	Taxes	Special Assess- ments	Licenses and Permits	Federal Grants	State Grants	County Grants	Local Units Grants	Total	Charges for Services	Interest Earnings	All Other Revenues	Total Revenues	Borrowing	Transfers In	Revenues & Other Sources
	FAIRFAX	249,020	31,259	28,914				20,828			20,828		2,394	6,259	58,395			58,395
	FANNY	286,073	31,831	32,067				26,423			26,423		755	233	59,478			59,478
	FARLEY	156,403	21,269	21,769				15,392			15,392	3,987	2,915		44,063			44,063
	FISHER	297,172	19,724	19,382		30		14,707			14,707		376		34,495			34,495
	GARDEN	83,741	36,424	39,326				43,655	8,023		51,678		3,595	396	94,995			94,995
	GARFIELD	146,151	33,722	33,691	3,182		1,145	34,195			35,340	167	705	1,250	74,335			74,335
	GENTILLY	106,688	20,483	20,542				24,889			24,889		103	29	45,563			45,563
	GODFREY	263,672	35,447	35,121	4,390			19,452			19,452		737		59,700			59,700
	GRAND FORKS	195,409	19,344	19,344				9,632			9,632		904		29,880			29,880
	GROVE PARK-TILDEN	268,811	42,701	44,190				37,009			37,009		1,625	51	82,875			82,875
	GULLY	402,468	36,222	36,460				12,623	1,814		14,437	4	6,146	285	57,332		500	57,832
	HAMMOND	206,633	52,158	52,454	425			27,140			27,140		1,587	10,740	92,346			92,346
	HELGELAND	75,237	11,904	11,270			9,682	12,363			22,045	4	219	399	33,937			33,937
	HIGDEM	124,051	27,513	27,513			3,155	32,518	13,848		49,521		1,120	500	78,654			78,654
55	HILL RIVER	64,930	21,773	20,875			5,516	27,431			32,947	1,653	2,782	3,563	61,820			61,820
	HUBBARD	212,046	19,107	19,107				16,400	3,019		19,419		9,518		48,044			48,044
	HUNTSVILLE	463,212	46,404	46,453		815	2,634	26,288			28,922		389	2,058	78,637			78,637
	JOHNSON	92,798	27,254	27,425			430	16,287			16,717	7	115		44,264			44,264
	KERTSONVILLE	95,270	12,337	14,217				11,867			11,867		1,698	7	27,789			27,789
	KEYSTONE	281,629	29,022	30,479	1,700			14,605			14,605		2,315		49,099			49,099
	KING	81,812	19,225	19,270				22,849	1,146		23,995	2,190	805		46,260			46,260
	KNUTE	206,185	32,389	32,612				39,595			39,595		2,472	2,485	77,164			77,164
	LESSOR	63,566	13,151	14,333				41,018			41,018		5,896		61,247			61,247
	LIBERTY	92,991	34,297	40,885				26,630			26,630		1,435	750	69,700			69,700
	LOWELL	519,766	45,719	45,719				22,898			22,898		4,478		73,095			73,095
	NESBIT	289,120						37,550	81		37,631		19,664		57,295			57,295
	NORTHLAND	224,159	19,881	19,932		5		33,313			33,313		6,519		59,769			59,769
	ONSTAD	67,531	16,565	20,095				14,668			14,668		494	232	35,489			35,489
	PARNELL	98,279	27,512	28,792				20,379			20,379	4	559	532	50,266			50,266
	QUEEN	56,338	27,227	26,412			19,789	36,587			56,376	4	4,526	1,109	88,427			88,427
	REIS	140,981	19,008	19,163				7,904			7,904		680	1,745	29,492			29,492
	RHINEHART [1]	61,569	14,037															
	ROOME	306,860	19,473	19,547			699	30,453			31,152		9,900	693	61,292			61,292
	ROSEBUD	127,784	21,539	21,845				30,176	161		30,337		521	49	52,752			52,752
	RUSSIA	169,862	24,462	24,270				6,143			6,143		43		30,456			30,456
	SANDSVILLE	142,621	30,507	27,981				4,301			4,301		2,130	450	34,862	14,000		48,862

								KGUVER	KNMENTA	L KEVEP	NULS							Total
	Name of Town	Taxable Tax Capacity	Tax Levy Payable 2001	Taxes	Special Assess- ments	Licenses and Permits	Federal Grants	State Grants	County Grants	Local Units Grants	Total	Charges for Services	Interest Earnings	All Other Revenues	Total Revenues	Borrowing	Transfers In	Revenues & Other Sources
	SCANDIA	172,419	29,318	33,724				9,105			9,105		42		42,871			42,871
	SLETTEN	96,420	16,809	17,697				30,381			30,381		2,704		50,782			50,782
	SULLIVAN	295,928	36,310	33,234				19,251			19,251		289	5,001	57,775			57,775
	TABOR	369,446	33,801	33,738				18,414			18,414	8	3,008	575	55,743			55,743
	TYNSID	112,225	11,089	11,089				5,241			5,241		418		16,748		1,884	18,632
	VINELAND	299,763	50,255	50,255				23,442			23,442	126	4,559	948	79,330			79,330
	WINGER	179,131	29,179	29,719			740	21,414			22,154		7,065	100	59,038			59,038
	WOODSIDE	661,202	172,025	171,928	14,496			48,656			48,656	5,153	781	20	241,034	9,000		250,034
	County Total	11,313,283	1,672,985	1,678,206	24,193	913	69,087	1,308,781	34,634		1,412,502	14294	138,642	43,512	3,312,262	23,000	3,296	3,338,558
РО	DPE																	
	BANGOR	152,187	18,306	18,306			4,182	21,714	79		25,975		1,180	1,932	47,393			47,393
	BARSNESS	131,513	13,226	13,462			4,447	21,084			25,531		626	1,311	40,930			40,930
20	BEN WADE	196,439	17,451	17,759				23,848			23,848	2,147	2,610	13,994	60,358			60,358
	BLUE MOUNDS	135,682	19,396	20,336		16	2,109	27,294			29,403	360	631	691	51,437			51,437
	CHIPPEWA FALLS	133,496	14,910	14,029			1,437	25,933			27,370	6	848	2,190	44,443			44,443
	GILCHRIST	217,528	20,635	20,325	1,689	12		24,381			24,381		350	1,986	48,743			48,743
	GLENWOOD	1,004,445	56,570	56,610		1,545		64,255			64,255		7,009	2,592	132,011			132,011
	GROVE LAKE	157,166	25,992	25,992				25,991			25,991		4,768	3,359	60,110			60,110
	HOFF	167,710	19,432	19,835				20,290	1,014		21,304		11,398	1,016	53,553		6,000	59,553
	LAKE JOHANNA	98,070	11,090	11,691				24,794	1,500		26,294		2,006	320	40,311			40,311
	LANGHEI	136,059	26,768	25,785			144	23,834			23,978	2,647	1		52,411			52,411
	LEVEN	467,772	44,950	44,434		78		30,455	2,713		33,168	4	3,011	2,085	82,780			82,780
	MINNEWASKA	353,739	40,118	40,259	5,289	560		21,790			21,790		840	1,789	70,527			70,527
	NEW PRAIRIE	191,062	16,158	16,857			6,207	28,713	1,184		36,104	1,238	5,428	788	60,415		21,700	82,115
	NORA	184,750	24,281	24,601				27,104			27,104	1,868	3,284	433	57,290			57,290
	RENO	232,371	23,511	23,347		118		29,005	1,344		30,349	972	1,618	18,317	74,721		1,347	76,068
	ROLLING FORKS	118,866	13,126	13,116		8	24,722	45,745	1,223		71,690		3,422	358	88,594	1,383		89,977
	WALDEN	160,699	22,670	22,670		20		18,631			18,631		252		41,573	15,000		56,573
	WESTPORT	214,534	32,587	33,391			257	35,253			35,510	200	2,053	1,460	72,614			72,614
	WHITE BEAR LAKE	328,587	35,665	35,665		275		20,638			20,638	9,813	2,802	14,472	83,665			83,665
	County Total	4,782,675	496,842	498,470	6,978	2,632	43,505	560,752	9,057		613,314	19255	54,137	69,093	1,263,879	16,383	29,047	1,309,309

							INTE	KGUVEF	KINIVLEIN I A	AL KEVEP	UES							T ()
	Name of Town	Taxable Tax Capacity	Tax Levy Payable 2001	Taxes	Special Assess- ments	Licenses and Permits	Federal Grants	State Grants	County Grants	Local Units Grants	Total	Charges for Services	Interest Earnings	All Other Revenues	Total Revenues	Borrowing	Transfers In	Total Revenues & Other Sources
R	AMSEY																	
	WHITE BEAR	9,993,231	1,236,825	2,689,740	1,175,504	500,403		221,284	11,091	38,934	271,309	382,350	308,469	51,000	5,378,775	2,200,790	993,486	8,573,051
	County Total	9,993,231	1,236,825	2,689,740	1,175,504	500,403		221,284	11,091	38,934	271,309	382350	308,469	51,000	5,378,775	2,200,790	993,486	8,573,051
R	ED LAKE																	
	BROWNS CREEK	26,464	5,498	5,257				4,852			4,852		160		10,269			10,269
	EMARDVILLE	617,083	30,953	30,953				14,157			14,157		2,706	24	47,840			47,840
	EQUALITY	252,653	17,961	17,544				11,708			11,708		1,117	4	30,373			30,373
	GARNES	260,612	22,668	22,549				18,383			18,383		623	4	41,559			41,559
	GERVAIS	75,864	10,548	11,034				19,752			19,752	15	669		31,470	20,000		51,470
	LAKE PLEASANT	72,092	5,333	7,543				14,549			14,549		1,352	4	23,448			23,448
	LAMBERT	128,304	11,306	11,198				25,667			25,667		2,017		38,882			38,882
57	LOUISVILLE	76,002	10,522	10,120				16,030			16,030		2,641	20	28,811			28,811
7	POPLAR RIVER	82,136	6,957	6,957				12,992			12,992	1,153	222	270	21,594			21,594
	RED LAKE FALLS	92,011	13,459	12,617		274		14,951			14,951	4	1,882		29,728			29,728
	RIVER	34,022	3,625	3,434				4,987			4,987		111		8,532			8,532
	TERREBONNE	77,410	27,068	27,351				17,318			17,318	4	6,199	50,000	100,872			100,872
	WYLIE	23,649	2,863	2,455				6,852			6,852		367		9,674			9,674
	County Total	1,818,302	168,761	169,012		274		182,198			182,198	1176	20,066	50,326	423,052	20,000		443,052
R	EDWOOD																	
	BROOKVILLE	389,262	28,311	28,403			7,859	30,667			38,526	157	6,709	101	73,896			73,896
	CHARLESTOWN	259,353	26,301	26,791		45	2,709	20,811			23,520	4	1,608		51,968			51,968
	DELHI	273,357	33,667	34,008				21,929			21,929		119		56,056			56,056
	GALES	253,949	34,106	33,765			8,916	16,013			24,929		4,050	26	62,770			62,770
	GRANITE ROCK	295,239	27,649	27,413			3,920	27,160			31,080		4,500	254	63,247		20,367	83,614
	HONNER	119,268	18,921	19,472	5,031	105		7,743			7,743			2	32,353			32,353
	JOHNSONVILLE	286,137	18,979	18,755				21,656			21,656	502	2,147		43,060			43,060
	KINTIRE	332,389	41,904	41,904				23,856			23,856		2,754		68,514			68,514
				28 (20			4,079	16,306			20,385		4,211	250	53,466			53,466
	LAMBERTON	282,928	29,444	28,620														
	LAMBERTON MORGAN	282,928 455,396	29,444 32,233	28,620 32,167				21,376			21,376	4	813		54,360			54,360
		<i>,</i>	,					21,376 28,260			21,376 28,260	4	813 3,492	 146	54,360 65,679			54,360 65,679

							INTE	KGUVEI	XINIVLEIN I A	AL KEVEP	NUES							Total
	Name of Town	Taxable Tax Capacity	Tax Levy Payable 2001	Taxes	Special Assess- ments	Licenses and Permits	Federal Grants	State Grants	County Grants	Local Units Grants	Total	Charges for Services	Interest Earnings	All Other Revenues	Total Revenues	Borrowing	Transfers In	Revenues & Other Sources
	PAXTON	511,927	32,425	32,425		5,173		27,613			27,613		3,261	2,279	70,751	5,000		75,751
	REDWOOD FALLS	366,928	32,256	32,031				14,960			14,960		684		47,675			47,675
	SHERIDAN	279,619	32,111	31,665	200			27,558			27,558		804	354	60,581			60,581
	SHERMAN	230,613	31,482	31,196				19,513			19,513		981		51,690			51,690
	SPRINGDALE	309,140	37,493	37,514				20,658			20,658	4		50	58,226			58,226
	SUNDOWN	374,414	33,142	32,886				31,285			31,285	16	1,441		65,628			65,628
	SWEDES FOREST	105,792	19,050	19,050				15,659			15,659		3,812	25	38,546			38,546
	THREE LAKES	413,780	20,618	20,804			5,029	21,522			26,551		2,768	20	50,143			50,143
	UNDERWOOD	298,939	31,224	31,383				22,248	21		22,269		3,189	10	56,851	4,390		61,241
	VAIL	336,647	31,352	30,672				19,955	294		20,249	744	7,549	66	59,280			59,280
	VESTA	281,072	39,454	39,454				20,969			20,969		777	108	61,308		29,588	90,896
	WATERBURY	338,262	30,004	30,323				21,160			21,160		2,932	2	54,417			54,417
	WESTLINE	324,115	42,213	42,181				19,789			19,789		2,924	462	65,356			65,356
	WILLOW LAKE	359,259	28,270	28,474				21,533			21,533		3,600	2,119	55,726			55,726
58	County Total	8,184,512	801,737	798,350	5,231	5,323	45,897	565,158	315		611,370	1946	65,573	6,438	1,494,231	9,390	49,955	1,553,576
R	ENVILLE																	
	BANDON	412,537	42,925	42,925	1,404			28,008			28,008		1,956	711	75,004			75,004
	BEAVER FALLS	219,947	29,407	28,905	1,440			41,180			41,180		6,012	46	77,583			77,583
	BIRCH COOLEY	429,790	47,754	47,107	1,872	100		22,026			22,026		2,136	52	73,293			73,293
	BIRD ISLAND	432,764	39,542	37,792	1,674		185	16,811			16,996		1,481	4	57,947			57,947
	BOON LAKE	449,647	34,465	34,465				42,153			42,153	506	1,079	26	78,229			78,229
	BROOKFIELD	423,199	27,330	27,568				26,749			26,749		301	2,114	56,732			56,732
	CAIRO	380,759	37,257	37,792	326			25,583			25,583	1,231	217		65,149			65,149
	CAMP	241,357	42,353	42,353			4,525	28,437			32,962			712	76,027			76,027
	CROOKS	405,342	49,221	47,709				28,114			28,114		939	81	76,843			76,843
	EMMET	1,071,669	39,502	39,532		4	5,541	14,272			19,813		3,836		63,185			63,185
	ERICSON	321,674	51,259	51,259	1,273			33,009			33,009		709	4	86,254			86,254
	FLORA	331,544	46,466	46,466	645		2,060	26,704			28,764		4,247	115	80,237			80,237
	HAWK CREEK	213,550	35,964	35,789				24,041	2,942		26,983	4	4,404	461	67,641			67,641
	HECTOR	482,064	42,002	42,002	1,980		1,802	33,742			35,544		4,510	540	84,576			84,576
	HENRYVILLE	360,058	60,486	60,459	422			26,587			26,587		3,976		91,444			91,444
	KINGMAN	664,519	47,367	46,190				15,226			15,226		3,032	2,447	66,895		25,000	91,895
	MARTINSBURG	516,199	24,427	24,261				22,376			22,376		951	2	47,590			47,590
	MELVILLE [1]	538,055	42,124															

						INTE	RGOVEF	KNMENTA	AL REVEN	UES							Total
Name of Town	Taxable Tax Capacity	Tax Levy Payable 2001	Taxes	Special Assess- ments	Licenses and Permits	Federal Grants	State Grants	County Grants	Local Units Grants	Total	Charges for Services	Interest Earnings	All Other Revenues	Total Revenues	Borrowing	Transfers In	Revenues & Other Sources
NORFOLK	478,108	51,491	49,871				20,796	644		21,440	4	2,850		74,165			74,165
OSCEOLA	437,184	53,707	53,609				28,713			28,713		1,085		83,407		40,000	123,407
PALMYRA	426,307	49,473	47,253	166			29,668			29,668		3,066	1,339	81,492			81,492
PRESTON LAKE	389,067	47,494	49,118				33,561			33,561		883		83,562		5,000	88,562
SACRED HEART	421,571	56,010	56,010				37,249			37,249		6,163		99,422			99,422
TROY	407,423	59,614	59,981				19,810			19,810		1,559	16,519	97,869			97,869
WANG	293,995	59,041	59,040	2,609			30,332			30,332		2,182	4,802	98,965			98,965
WELLINGTON	394,064	36,076	36,076	247		7,722	28,563	679		36,964	2,140	2,594	33	78,054			78,054
WINFIELD [1]	410,448	38,644															
County Total	11,552,841	1,191,401	1,103,532	14,058	104	21,835	683,710	4,265		709,810	3885	60,168	30,008	1,921,565		70,000	1,991,565
RICE																	
BRIDGEWATER	1,669,983	136,604	141,123		25		36,014			36,014		580	44,437	222,179			222,179
CANNON CITY	772,969	111,254	111,254	3,130	59		40,182			40,182	4,870	451		159,946			159,946
ERIN	566,759	45,554	45,598				27,284			27,284		5,208	775	78,865			78,865
FOREST	1,010,075	51,739	51,739	54,624	375		28,579	141		28,720	11,392	2,982	55,477	205,309		922	206,231
MORRISTOWN	484,385	114,877	110,739				31,501		7,512	39,013		10,312		160,064			160,064
NORTHFIELD	821,742	148,842	146,274				25,873			25,873	4,948	6,338	6,604	190,037			190,037
RICHLAND	496,351	70,050	68,779				28,162			28,162		586	6,750	104,277			104,277
SHIELDSVILLE	899,315	52,104	52,802				31,318	11,250		42,568	4	7,122	1,200	103,696	60,000		163,696
WALCOTT	761,884	106,298	107,101				38,063			38,063		3,214	4	148,382			148,382
WARSAW	1,433,803	117,629	143,667	42,503	4		22,615			22,615		7,028	864	216,681	100,000		316,681
WEBSTER	1,376,783	214,184	212,278	5,728	80		72,833	21,072		93,905		2,676	1,304	315,971			315,971
WELLS	1,392,906	109,566	113,941	43,274			33,299	10,000		43,299		5,441	12,486	218,441			218,441
WHEATLAND	859,201	67,433	67,391		1,750		59,090			59,090	544	1,891	1,406	132,072		10,500	142,572
WHEELING	496,750	89,843	90,194				45,530			45,530	1,128	101	33	136,986	37,700	4,047	178,733
County Total	13,042,906	1,435,977	1,462,880	149,259	2,293		520,343	42,463	7,512	570,318	22886	53,930	131,340	2,392,906	197,700	15,469	2,606,075
ROCK																	
BATTLE PLAIN	245,888	18,874	18,874				17,628			17,628		186	679	37,367			37,367
BEAVER CREEK	377,879	98,846	99,096		12		34,095			34,095	101	2,446	337	136,087			136,087
CLINTON	361,533	47,888	46,831				30,792			30,792	254	903	316	79,096			79,096

INTERGOVERNMENTAL REVENUES

							INTE	RGOVEF	RNMENTA	AL REVEN	NUES							Total
	Name of Town	Taxable Tax Capacity	Tax Levy Payable 2001	Taxes	Special Assess- ments	Licenses and Permits	Federal Grants	State Grants	County Grants	Local Units Grants	Total	Charges for Services	Interest Earnings	All Other Revenues	Total Revenues	Borrowing	Transfers In	Revenues & Other Sources
	KANARANZI	370,805	31,374	31,282				23,678	3,000		26,678		7,952	109	66,021			66,021
	LUVERNE	420,160	33,075	32,892				31,604			31,604		1,411		65,907			65,907
	MAGNOLIA	392,817	42,852	42,852				25,640			25,640	585	1,644	250	70,971			70,971
	MARTIN	610,646	85,411	70,044				47,318	25,452		72,770	3,668	309	4,327	151,118			151,118
	MOUND	303,097	19,535	19,891				30,006			30,006		1,786		51,683			51,683
	ROSE DELL	331,345	24,298	24,262				40,883			40,883		5,596	275	71,016			71,016
	SPRINGWATER	472,112	40,175	40,449				31,595			31,595		639	387	73,070			73,070
1	VIENNA	245,245	27,303	26,241				15,014			15,014		805	1,974	44,034			44,034
	County Total	4,401,971	493,349	476,589	255	12		352,521	28,452		380,973	4608	24,723	8,662	895,822			895,822
R	DSEAU																	
	BARNETT	54,799	6,868	6,157				24,453	843		25,296		1,329	504	33,286			33,286
	BARTO	76,963	18,431	19,751			22,071	20,637			42,708				62,459			62,459
60	BEAVER	34,930	1,243	1,479		50	2,644	4,686	5,982		13,312		670		15,511		1,600	17,111
	CEDARBEND [1]	111,918	18,970															
	DEER	72,350	8,749	13,000				19,536	9,007		28,543		785	40	42,368			42,368
	DEWEY [1]	63,993	6,322															
	DIETER	80,043	6,087	6,030				18,415			18,415			470	24,915			24,915
	ENSTROM	142,999	12,019	12,787		15		19,118			19,118		3,854	505	36,279			36,279
	FALUN	93,947	13,766	13,039				17,991			17,991	4	2,030	516	33,580			33,580
	GOLDEN VALLEY	62,586	17,140	18,422		15		9,163			9,163			1,378	28,978			28,978
	GRIMSTAD	73,046	10,120	10,324				16,647			16,647		832	492	28,295			28,295
	HEREIM	97,757	11,742	11,627				35,284			35,284		377	373	47,661			47,661
	HUSS	46,368	9,520	10,248			3,900	14,354			18,254	4	147	416	29,069			29,069
	JADIS	261,223	21,958	8,419		357		26,578	15,413		41,991		1,400	4,917	57,084			57,084
	LAKE	975,623	121,884	121,884	102,432	1,372		52,183			52,183	6,200	28,020	32,235	344,326		121,199	465,525
	LAONA	149,670	22,938	27,020				9,274			9,274	6	571	225	37,096			37,096
	LIND	53,781	4,345	3,101				5,944	4,204		10,148		75		13,324			13,324
	MALUNG	167,819	12,496	12,646		268		22,077			22,077		1,339		36,330			36,330
	MICKINOCK	109,257	8,379	8,419				20,145			20,145		6,043	528	35,135			35,135
	MOOSE	65,620	5,771	7,657				12,790			12,790	2	1,187	618	22,254			22,254
	MORANVILLE [1]	286,309	18,273															
	NERESON	46,655	6,984	6,968				19,041			19,041		2,187	5,489	33,685			33,685
	PALMVILLE	30,654	2,750	2,750				6,056			6,056		79		8,885			8,885
	POHLITZ	41,389	2,086	3,577			1,872	4,736			6,608		953	10	11,148			11,148

[2] Incomplete report submitted.

							INTE	RGOVEI	KNMENT A	AL REVER	NUES							Total
	Name of Town	Taxable Tax Capacity	Tax Levy Payable 2001	Taxes	Assess-	Licenses and Permits	Federal Grants	State Grants	County Grants	Local Units Grants	Total	Charges for Services	Interest Earnings	All Other Revenues	Total Revenues	Borrowing	Transfers In	Revenues & Other Sources
	POLONIA	54,848	9,012	8,887				22,511			22,511		1,473	15	32,886			32,886
	POPLAR GROVE	25,936	4,997	4,914			5,528	10,818			16,346			4	21,264			21,264
	REINE	47,880	7,401	7,469		15	2,145	7,556	1,074		10,775		259	222	18,740			18,740
	ROSS	138,135	10,205	10,747		221	937	19,622			20,559		512	1,807	33,846			33,846
	SKAGEN	93,283	18,938	18,238			6,249	20,281	158		26,688		304	563	45,793			45,793
	SOLER	47,396	8,146	7,877				12,165			12,165		1,897	219	22,158			22,158
	SPRUCE	252,116	16,282	16,987				23,904			23,904		2,882		43,773			43,773
	STAFFORD	118,022	16,344	15,849		478	448	14,911			15,359	6	276	35	32,003			32,003
	STOKES	74,255	9,431	8,944			1,481	18,063			19,544		799	63	29,350			29,350
	County Total	4,051,570	469,597	425,217	102,432	2,791	47,275	528,939	36,681		612,895	6222	60,280	51,644	1,261,481		122,799	1,384,280
sc	OTT																	
	BELLE PLAINE	741,390	91,526	74,193	1,800	996		26,979			26,979		7,369	7,265	118,602			118,602
61	BLAKELEY	434,784	63,231	46,942		302	539	33,826	5,920		40,285		1,444	4	88,977			88,977
	CEDAR LAKE	2,196,561	209,903	213,170		39,288		41,945			41,945	73,112	1,573	8,482	377,570			377,570
	CREDIT RIVER	3,944,868	187,894	204,024	59,837	4,315		34,691			34,691	147,456	25,482	35,867	511,672		61,687	573,359
	HELENA	1,314,419	125,379	125,379	450	4,177		39,368			39,368		2,572	476	172,422			172,422
	JACKSON	1,069,430	66,941	95,649		858		14,857			14,857		4,054	29,173	144,591			144,591
	LOUISVILLE	1,347,919	35,448	64,489	61,348	1,504		7,985			7,985	3,922	295,018	350	434,616			434,616
	NEW MARKET	3,322,928	415,460	422,926	8,292	1,136		40,759			40,759		19,590	4,461	497,164		999,000	1,496,164
	SAND CREEK	1,294,708	103,242	109,323		2,349		27,848			27,848	10,637	2,735	4,380	157,272			157,272
	SPRING LAKE	3,727,636	306,616	335,499	547,646	43,146		43,931	13,100		57,031	57,397	28,138	10,449	1,079,306	1,428,000	7,024	2,514,330
	ST. LAWRENCE	485,814	124,113	88,304		4,821		21,339	140,762		162,101		6,684		261,910			261,910
	County Total	19,880,457	1,729,753	1,779,898	679,373	102,892	539	333,528	159,782		493,849	292524	394,659	100,907	3,844,102	1,428,000	1,067,711	6,339,813
SH	IERBURNE																	
	BALDWIN	2,822,403	350,458	340,908	48,045			50,581			50,581	4,849	9,093	80,930	534,406			534,406
	BECKER	2,496,022	299,997	310,697	14,286			103,676	2,682		106,358		16,369	27,368	475,078			475,078
	BIG LAKE	4,385,088	539,949	562,074	35,093	2,176		183,150		15,986	199,136	27,913	49,383	31,422	907,197			907,197
	BLUE HILL [1]	644,038	148,693															
	CLEAR LAKE	1,280,115	89,429	105,654				84,291	1,772		86,063		32,094	5,675	229,486			229,486
	HAVEN	1,523,418	38,421	55,698		50		52,234	1,000		53,234	3,589	27,468	960	140,999			140,999
	LIVONIA	2,628,049	239,468	248,983				100,458	7,644		108,102	3,061	13,030		381,392	94,607	202,891	678,890

							INTE	RGOVEI	RNMENTA	AL REVEN	NUES							Total
	Name of Town	Taxable Tax Capacity	Tax Levy Payable 2001	Taxes	Assess-	Licenses and Permits	Federal Grants	State Grants	County Grants	Local Units Grants	Total	Charges for Services	Interest Earnings	All Other Revenues	Total Revenues	Borrowing	Transfers In	Revenues & Other Sources
	ORROCK	1,446,071	366,824	395,343		6,800		37,070			37,070		2,600		441,813			441,813
	PALMER	1,702,461	149,715	149,871		480		55,844	35,000		90,844	9,727	12,776	5,812	269,510			269,510
	SANTIAGO [1]	779,040	60,095															
	County Total	19,706,705	2,283,049	2,169,228	105,640	9,506		667,304	48,098	15,986	731,388	49139	162,813	152,167	3,379,881	94,607	202,891	3,677,379
SI	BLEY																	
	ALFSBORG	534,043	63,402	62,939	536		3,096	18,960			22,056		656	22	86,209			86,209
	ARLINGTON	495,358	53,331	53,227		735		40,128			40,128		1,537	583	96,210	6,550		102,760
	BISMARCK	532,621	68,593	68,546	;			28,391			28,391		1,800	4	98,741			98,741
	CORNISH	503,439	44,821	45,257		25		25,685			25,685		1,606	17	72,590			72,590
	DRYDEN	384,214	46,213	50,508		25		23,221			23,221	4	9,168	8,683	91,609			91,609
	FAXON	453,853	48,749	52,274		12,405		21,851			21,851	565	2,603		89,698			89,698
	GRAFTON	531,316	66,275	64,624				24,548			24,548		2,142		91,314			91,314
62	GREEN ISLE	383,556	58,113	58,312				37,900			37,900		1,289	8,162	105,663			105,663
	HENDERSON	401,871	65,175	62,125	3,846	66		37,918			37,918		2,718	4,202	110,875			110,875
	JESSENLAND	357,139	61,213	61,213				50,507			50,507		1,452		113,172			113,172
	KELSO	414,030	55,224	55,244				30,063			30,063		3	706	86,016			86,016
	MOLTKE	497,692	63,042	69,052				28,847			28,847	6	1,783	5,875	105,563			105,563
	NEW AUBURN	303,093	42,991	42,790)	25		36,260	709		36,969		2,808	3,601	86,193			86,193
	SEVERANCE	428,546	43,459	25,216	;	25		16,247			16,247	4	8,654	4	50,150			50,150
	SIBLEY	429,348	46,773	46,773				33,069			33,069		4,869	2,501	87,212			87,212
	TRANSIT	429,691	50,244	54,560)	25		32,191			32,191	4,804	909		92,489			92,489
	WASHINGTON LAKE	377,761	44,975	44,780)			48,335			48,335	54	2,807	7,422	103,398			103,398
	County Total	7,457,571	922,593	917,440	4,382	13,331	3,096	534,121	709		537,926	5437	46,804	41,782	1,567,102	6,550		1,573,652
ST	f. LOUIS																	
	ALANGO	83,693	15,755	16,760)			10,889			10,889	665	286		28,600			28,600
	ALBORN	240,227	45,957	50,293				39,808	971		40,779		349	10,161	101,582			101,582
	ALDEN	72,608	6,353	2,697				5,877			5,877		556	140	9,270			9,270
	ANGORA	319,450	13,213	13,681				1,888			1,888	50	1,515	1,207	18,341			18,341
	ARROWHEAD	970,442	99,647	84,420)			5,553			5,553	804	13,009	3,903	107,689		1,000	108,689
	AULT	95,194	11,672	11,883		75		8,706	7,737		16,443		1,588	588	30,577		2,500	33,077
	BALKAN	336,339	196,517	204,568				431,257			431,257	17,463	9,220	37,322	699,830			699,830

							INTE	RGOVER	KNMENTA	AL REVEN	UES							Tadal
	Name of Town	Taxable Tax Capacity	Tax Levy Payable 2001		Assess-	Licenses and Permits	Federal Grants	State Grants	County Grants	Local Units Grants	Total	Charges for Services	Interest Earnings	All Other Revenues	Total Revenues	Borrowing	Transfers In	Total Revenues & Other Sources
	BASSETT	93,305	4,611	4,611		58		26,303			26,303	4	1,481	150	32,607			32,607
	BEATTY	1,118,411	56,895	68,172				17,198	4,865		22,063	62	4,522	142,328	237,147			237,147
	BIWABIK	483,453	227,779	186,325		1,658		244,261			244,261	11,571	16,996	9,704	470,515		16,800	487,315
	BREITUNG	580,165	249,805	253,868	2,784	167		164,773	2,942	23,000	190,715	57,111	3,994	113,401	622,040	40,000		662,040
	BREVATOR	401,836	61,234	62,615				40,879			40,879		782	16,412	120,688			120,688
	CAMP 5			10,475				69	41		110	6		190	10,781			10,781
	CANOSIA	1,330,533	200,195	200,665	120,562	633	4,580	106,670	1,668	6,424	119,342	21,012	12,786	2,593	477,593	483,519	22,000	983,112
	CEDAR VALLEY	119,950	14,529	14,529		75		14,182	1,508		15,690	227	1,150	2,050	33,721			33,721
	CHERRY	356,854	32,637	26,346		75		25,366			25,366	6,159	3,522	2,237	63,705			63,705
	CLINTON [1]	387,402	72,692															
	COLVIN	140,093	32,099	32,099				47,791			47,791		4,631	6,072	90,593			90,593
	COTTON	349,080	92,615	114,098		220	1,355	180,742	10,858		192,955	15,003	8,866	26,855	357,997		73,216	431,213
	CULVER	126,520	23,750	26,528	5,750			13,344			13,344		4,846	439	50,907			50,907
	DULUTH	974,218	239,210	228,578		3,175	61,080	57,935		10,145	129,160	4,295		6,209	371,417			371,417
63	EAGLES NEST	366,819	62,800	57,709				32,940			32,940	1,575	5,652	3,735	101,611		7,418	109,029
•••	ELLSBURG	230,230	81,920	85,036		75		33,536			33,536	1,200		6,722	126,569			126,569
	ELMER	53,733	10,909	13,977				2,038	5,225		7,263	114	524	114	21,992			21,992
	EMBARRASS	184,484	135,105	138,685		50		108,196			108,196	6,711	3,077	5,188	261,907		36,871	298,778
	FAIRBANKS	73,556	14,442	11,369			7,241	23,118	691		31,050	1,739	394	28	44,580		13,125	57,705
	FAYAL	981,895	328,061	261,437	367,238	365	117,004	239,320		141,140	497,464	212,018	21,633	20,995	1,381,150		402,249	1,783,399
	FIELD	152,515	20,005	25,005				4,135			4,135	1,364	377		30,881			30,881
	FINE LAKES	269,752	39,254	44,315				18,917			18,917	260	7,934	1,141	72,567			72,567
	FLOODWOOD	263,973	27,646	32,315		4		6,071			6,071	100	793		39,283			39,283
	FREDENBERG	963,853	96,067	109,122		220		60,062		4,790	64,852		5,719	72,897	252,810			252,810
	FRENCH	640,419	77,290	77,588		58		38,698		1,580	40,278	7,191	12,507	36,294	173,916			173,916
	GNESEN	1,317,061	126,965	128,748	73	8,364		73,423	70		73,493	27,432	3,288	908	242,306			242,306
	GRAND LAKE	1,675,536	153,580	159,738	66,742	58		86,955		7,137	94,092	6	7,661	32,799	361,096	225,521		586,617
	GREAT SCOTT	268,923	54,893	47,063				116,573			116,573	2,963	7,906	1,256	175,761			175,761
	GREENWOOD	2,216,424	210,738	209,375		18,332		55,823	1,644	22,886	80,353	7,101	8,819	12,233	336,213		27,925	364,138
	HALDEN	286,893	30,502	30,540				4,691			4,691	374	3,251	98	38,954			38,954
	INDUSTRIAL	267,494	51,923	54,889				27,577	802		28,379		1,224	381	84,873			84,873
	KELSEY	79,176	23,214	23,214		17		22,580	9,998		32,578	60			55,869			55,869
	KUGLER	53,643	15,473	19,863				15,982			15,982	4	1,747	45	37,641			37,641
	LAKEWOOD	1,024,510	119,724	120,575		5,800	20,169	90,984			111,153	7,523	7,490	6,917	259,458		5,971	265,429
	LAVELL	1,239,667	166,264	173,877				2,645			2,645	1,075	1,446	162	179,205			179,205
	LEIDING	334,886	30,580	30,580	5,240			25,564	2,904		28,468	1,219	4,737		70,244			70,244

INTERGOVERNMENTAL REVENUES

							INTE	RGUVEI	KINIMEIN I A	AL REVE	NUES							Total
Name of 7	Town	Taxable Tax Capacity	Tax Levy Payable 2001	Taxes	Special Assess- ments	Licenses and Permits	Federal Grants	State Grants	County Grants	Local Units Grants	Total	Charges for Services	Interest Earnings	All Other Revenues	Total Revenues	Borrowing	Transfers In	Revenues & Other Sources
LINDEN G	GROVE	43,797	12,103	15,063				3,564	911		4,475	404	1,816	13	21,771			21,771
MCDAVIT	Т	206,416	15,389	19,423				136,844	57		136,901		32,265	5,666	194,255		127,900	322,155
MEADOWI	LANDS	115,225	19,692	15,649				21,628	1,822		23,450	50	881	284	40,314		3,711	44,025
MIDWAY		768,469	132,115	134,986	5,985	11,604		28,837		3,811	32,648	4,810	130	1,095	191,258			191,258
MORCOM		32,388	9,301	15,896	5,744			1,106			1,106	8	90	1,300	24,144			24,144
MORSE		1,696,911	114,146	110,932		133		47,293			47,293		5,013	14,953	178,324			178,324
NESS		30,528	3,250	5,775				2,301			2,301		1,706		9,782			9,782
NEW INDE	EPENDENCE	128,200	27,682	27,982	292			9,240	4,054		13,294		3,711	45	45,324		5,000	50,324
NORMANN	NA	284,348	43,392	44,131				13,874	3,106		16,980	276	2,421	1,857	65,665			65,665
NORTH ST	ΓAR	175,135	36,099	36,684			3,592	12,334			15,926	3,117	1,160	4,170	61,057		15,100	76,157
NORTHLA	ND [1]	124,167	29,336															
OWENS		107,199	11,912	8,696				4,039			4,039	100	425	597	13,857			13,857
PEQUAYW	VAN	192,827	13,167	17,574				10,726			10,726		2,352	2	30,654			30,654
PIKE		149,139	11,108	11,526		10		23,709			23,709		1,478	4,162	40,885		21,575	62,460
PORTAGE	1	145,777	32,611	44,594		200	13,097	10,922	6,654		30,673			1,020	76,487	25,000		101,487
PRAIRIE L	.AKE	69,940	9,829	14,183				2,518			2,518		1,730	4	18,435			18,435
RICE LAKE	E	1,596,751	367,038	373,670	25,916	43,974	14,987	363,936	7,150		386,073	232,684	86,349	71,090	1,219,756	575,000	46,289	1,841,045
SANDY		142,755	18,607	19,389				9,312			9,312		95	1,057	29,853			29,853
SOLWAY		828,310	139,396	139,736		3,541		54,626	4,000		58,626	5,869	10,976	1,083	219,831			219,831
STONEY B	BROOK	80,089	10,797	12,692				4,871	557		5,428	8	2,307	50	20,485			20,485
STURGEO	N	47,508	13,115	14,556			705	2,991			3,696		960	4,345	23,557			23,557
TOIVOLA		104,039	33,337	50,397			8,094	5,466		3,043	16,603	2,075	877	3,197	73,149		915	74,064
VAN BURE	EN	70,742	23,792	25,143				8,921			8,921	4	6,181	1,150	41,399			41,399
VERMILIO	ON LAKE	211,511	23,723	22,813		57		23,944			23,944	506	1,722	57	49,099		15,478	64,577
WAASA		92,550	13,796	16,397				25,208	473		25,681		1,889	216	44,183		5,000	49,183
WHITE		770,279	606,584	436,687				1,181,108		200,000	1,381,108	79,943	28,455	29,162	1,955,355	491,788	220,557	2,667,700
WILLOW V	VALLEY	39,858	4,314	7,147				7,561			7,561	4	274		14,986			14,986
WUORI		278,607	25,878	26,996				3,713		107,852	111,565	1,084	27,989	1,737	169,371			169,371
County	7 Total	30,058,680	5,376,029	5,136,948	606,326	98,998	251,904	4,553,911	80,708	531,808	5,418,331	745403	419,530	732,186	13,157,722	1,840,828	1,070,600	16,069,150
STEARNS																		
ALBANY [[1]	428,496	153,307															
ASHLEY		251,917	28,363	27,259				19,377			19,377	1,000	2,076	194	49,906			49,906
AVON		1,052,459	137,556	140,744		5,083		108,857	3,710		112,567	708	5,851	1,433	266,386			266,386
AVON																		

[1] Failed to report in time for this publication.

[2] Incomplete report submitted.

INTERGOVERNMENTAL REVENUES

						INTE	RGOVE	RNMENTA	AL REVE	NUES							T-4-1
Name of Town	Taxable Tax Capacity	Tax Levy Payable 2001	Taxes	Special Assess- ments	Licenses and Permits	Federal Grants	State Grants	County Grants	Local Units Grants	Total	Charges for Services	Interest Earnings	All Other Revenues	Total Revenues	Borrowing	Transfers In	Total Revenues & Other Sources
COLLEGEVILLE	1,660,189	236,777	231,986		260		121,845	47,203		169,048	5,890	575	4,571	412,330	220,000		632,330
CROW LAKE	186,366	24,273	25,477			5,719	26,137	712		32,568		467	1,537	60,049			60,049
CROW RIVER	182,485	52,250	54,506		5		32,013	2,559		34,572	859		1,136	91,078			91,078
EDEN LAKE	951,370	205,087	205,087	11,706	4,290		118,737			118,737	5,326	2,595		347,741			347,741
FAIR HAVEN	706,302	271,192	275,212		4,155		57,024			57,024	1,834	4,690	54,876	397,791			397,791
FARMING	359,367	128,338	128,338	830	1,215		57,934			57,934		9,101	3,157	200,575			200,575
GETTY	223,101	29,048	21,880		200		30,814			30,814		2,535	2,345	57,774			57,774
GROVE	290,144	30,242	30,303				44,049			44,049	2,300	11,068	972	88,692			88,692
HOLDING	452,873	136,695	131,221		50		162,558			162,558	4,173	5,631	1,542	305,175			305,175
KRAIN	315,223	84,931	101,112		76		68,165			68,165		7,325	1,877	178,555			178,555
LAKE GEORGE	252,935	20,327	21,871		36		22,874	466		23,340		6,044	5,318	56,609			56,609
LAKE HENRY	239,044	53,285	62,682		285		41,658			41,658	495	14,841	29	119,990			119,990
LE SAUK	1,147,377	140,966	112,279	7,187	11,544		121,949	2,986		124,935		4,939	10,637	271,521			271,521
LUXEMBURG	308,505	118,262	115,401		755		98,812	883	70	99,765	1,064	3,340	7,213	227,538			227,538
S LYNDEN	1,120,847	224,183	224,183	13,168			49,600			49,600		4,665	22,741	314,357			314,357
MAINE PRAIRIE	1,019,475	281,968	263,012	142	17,506		95,935			95,935	4,433	2,427	407	383,862			383,862
MELROSE	401,429	58,605	58,497		294		60,601	577		61,178		4,466	1,218	125,653			125,653
MILLWOOD	675,896	118,985	105,570				72,709			72,709		3,327	13,534	195,140	185,000		380,140
MUNSON	968,589	188,808	188,088	42,439	14,063		92,166	4,575		96,741				341,331			341,331
NORTH FORK	135,831	37,640	33,860				35,147			35,147	4	2,154	1,397	72,562			72,562
OAK	284,791	76,580	53,432		1,173		29,334			29,334		9,295	6,529	99,763			99,763
PAYNESVILLE	1,269,642	245,599	249,347		16,885		108,159			108,159	8,009	2,938	70,304	455,642			455,642
RAYMOND	187,105	29,310	31,600		45	1,092	24,342	7,367		32,801	1,251	3,863		69,560			69,560
ROCKVILLE	955,291	249,454	248,353		7,307		65,212	1,000	42	66,254	5,937	5,394	102	333,347			333,347
SAUK CENTRE	638,719	64,977	59,657	2,086	11,240	977	43,480			44,457	2,811	10,127	835	131,213			131,213
SPRING HILL	243,855	38,875	38,598		150		52,498			52,498	784	14,060		106,090			106,090
ST. JOSEPH	1,449,601	223,326	223,326	1,000	14,155		134,757			134,757	7,725	28,937	3,951	413,851			413,851
ST. MARTIN	184,130	52,184	52,184				63,248	502		63,750	849	2,586		119,369			119,369
ST. WENDEL	1,061,085	109,249	116,452		812		146,587			146,587		3,168	21,273	288,292			288,292
WAKEFIELD	2,085,448	330,919	333,078		8,595		75,774			75,774		1,358	8,596	427,401			427,401
ZION	208,835	102,469	106,661		199	10,716	50,379	1,242		62,337		1,277	1,507	171,981			171,981
County Total	23,408,900	4,611,890	4,412,698	78,558	121,378	226,153	2,428,419	73,782	112	2,728,466	55952	184,427	256,660	7,838,139	764,200		8,602,339
STEELE																	
AURORA	462,051	32,662	44,526		110		34,501			34,501	4	238		79,379			79,379
						[0] I											

[1] Failed to report in time for this publication.

[2] Incomplete report submitted.

						INTE	KGUVEI	KINIMEIN I A	AL REVEN	ULS							Total
Name of Town	Taxable Tax Capacity	Tax Levy Payable 2001	Taxes	Special Assess- ments	Licenses and Permits	Federal Grants	State Grants	County Grants	Local Units Grants	Total	Charges for Services	Interest Earnings	All Other Revenues	Total Revenues	Borrowing	Transfers In	Revenues & Other Sources
BERLIN	619,178	68,134	69,166				33,410			33,410	107	156	2,637	105,476			105,476
BLOOMING PRAIRIE	446,803	24,320	24,837		70		43,380			43,380	4	1,324		69,615			69,615
CLINTON FALLS	477,496	5,481	5,438				15,667			15,667		2,786	479	24,370			24,370
DEERFIELD	609,251	57,830	57,438		147		25,055			25,055	915	6,034	16	89,605			89,605
HAVANA	597,009	58,650	57,235		87		31,631			31,631		6,180	1,356	96,489			96,489
LEMOND	790,953	59,978	60,446				35,648			35,648		5,591	4,302	105,987			105,987
MEDFORD	370,802	50,258	52,119	65	351		27,267			27,267	1,354	2,954	33,644	117,754			117,754
MERIDEN	742,429	59,870	59,352	668	165		40,019			40,019		7,192	8,336	115,732			115,732
MERTON	532,488	34,953	34,101		125		20,863			20,863	4	2,921	1,409	59,423			59,423
OWATONNA	799,101	62,170	62,708		2,473		15,447			15,447	961	12,623	135	94,347			94,347
SOMERSET	625,481	55,586	53,687		248		46,811			46,811	2	2,076	4,692	107,516			107,516
SUMMIT	408,390	39,478	39,289		145		46,170			46,170	4	1,896	2,293	89,797			89,797
County Total	7,481,432	609,370	620,342	733	3,921		415,869			415,869	3355	51,971	59,299	1,155,490			1,155,490
STEVENS																	
BAKER	231,499	10,762	10,900				19,032			19,032		7,734	753	38,419	19,400		57,819
DARNEN	336,284	12,264	12,531				18,741			18,741		157		31,429			31,429
DONNELLY	175,896	15,056	15,766				21,905			21,905		1,734	4,126	43,531			43,531
ELDORADO	274,055	23,086	22,264				16,773	1,651		18,424		163	1,530	42,381			42,381
EVERGLADE	230,272	17,798	17,997				15,045			15,045		34	19,641	52,717			52,717
FRAMNAS	224,282	21,231	22,157				31,358			31,358		17	1,283	54,815			54,815
HODGES	240,038	25,617	21,407		385	1,188	21,461			22,649	4,912	88		49,441			49,441
HORTON	204,034	10,571	10,862			128,591	40,880			169,471		939	851	182,123			182,123
MOORE	303,162	31,532	31,345			819	22,866			23,685		986	847	56,863			56,863
MORRIS	421,810	15,818	15,989			107	17,207			17,314		1,773	2,286	39,662			39,662
PEPPERTON	234,014	16,334	16,394				26,670			26,670		299	3,088	46,451			46,451
RENDSVILLE	163,489	18,176	18,479				33,235			33,235	6	1,843	417	53,980			53,980
SCOTT	230,685	18,656	18,700				17,042			17,042		13	2	35,757			35,757
STEVENS	184,589	20,527	20,527			6,103	18,540			24,643		73		45,243			45,243
SWAN LAKE	180,060	18,565	18,869		275		16,710			16,710		1,688	790	38,332			38,332
SYNNES	177,710	19,486	19,509		430		21,640			21,640			289	41,868	9,644	44,500	96,012
County Total	3,811,879	295,479	293,696	2,300	1,090	136,808	359,105	1,651		497,564	4918	17,541	35,903	853,012	29,044	44,500	926,556

						INTE	RGOVEF	KNMENTA	AL REVEN	UES							Total
Name of Town	Taxable Tax Capacity	Tax Levy Payable 2001	Taxes	Special Assess- ments	Licenses and Permits	Federal Grants	State Grants	County Grants	Local Units Grants	Total	Charges for Services	Interest Earnings	All Other Revenues	Total Revenues	Borrowing	Transfers In	Total Revenues & Other Sources
SWIFT																	
APPLETON	179,640	20,339	21,006				28,127			28,127	714	340	273	50,460			50,460
BENSON	184,254	16,758	18,685	5			29,213	343		29,556		3,605	154	52,000			52,000
CAMP LAKE	116,625	17,870	18,718	3			21,203			21,203				39,921			39,921
CASHEL	281,137	60,296	35,411				23,914	473		24,387		958		60,756			60,756
CLONTARF	259,789	13,441	14,057	21		7,247	8,998			16,245		2,894	499	33,716			33,716
DUBLIN	386,962	38,808	38,480)			37,584			37,584		988		77,052			77,052
EDISON	185,262	26,098	35,881				21,989			21,989		92	910	58,872	3,000		61,872
FAIRFIELD	157,726	13,285	31,050)			24,644	805		25,449		682	1,134	58,315			58,315
HAYES	167,914	31,946	33,245	;			39,461			39,461		1,215	521	74,442			74,442
HEGBERT	141,660	21,407	21,645	5		1,899	26,430			28,329	663	2,845	218	53,700			53,700
KERKHOVEN	115,890	10,248	10,248	3			48,739			48,739		2,783		61,770			61,770
KILDARE	234,662	26,895	22,188	3			39,598		97	39,695		2,037		63,920			63,920
MARYSLAND	219,733	30,605	30,283	3		2,688	19,208			21,896		103	824	53,106	11,160		64,266
MOYER [1]	187,216	15,833															
PILLSBURY	295,061	28,730	29,031				27,953			27,953	2	168	1,817	58,971			58,971
SHIBLE	152,973	24,533	24,533	3		317	21,059			21,376		853	310	47,072			47,072
SIX MILE GROVE	299,663	32,868	27,712	5,836		4,350	15,500			19,850		870	875	55,143			55,143
SWENODA	214,452	25,145	19,428	3			26,631	6,487		33,118		1,305	581	54,432			54,432
TARA	239,834	15,036	15,102	2			21,331			21,331	308	1,567	494	38,802			38,802
TORNING	389,127	59,198	59,344	4,152			44,769			44,769		3,629		111,894			111,894
WEST BANK	196,836	24,111	25,934	528			27,777	9,159		36,936		3,126		66,524			66,524
County Total	4,606,416	553,450	531,981	10,537		16,501	554,128	17,267	97	587,993	1687	30,060	8,610	1,170,868	14,160		1,185,028
FODD																	
BARTLETT	114,907	48,173	46,278	3			24,321	7,015		31,336		1,656	3,273	82,543			82,543
BERTHA	100,245	38,962	40,679)	30	13,378	33,136			46,514		1,356		88,579			88,579
BIRCHDALE	547,118	137,753	143,804	52,322	20		19,934			19,934		2,399	9,737	228,216			228,216
BRUCE	189,797	45,828	45,453	;	3,830		40,070			40,070		1,441	2,940	93,734	60,000		153,734
BURLEENE	97,605	22,967	23,126		272		30,258			30,258		1,752	10	55,418			55,418
BURNHAMVILLE	368,561	86,826	85,550) 11			34,995			34,995		750		121,306		1,750	123,056
EAGLE VALLEY	149,670	40,876	40,109)			47,406			47,406		4,258	454	92,227			92,227
FAWNLAKE	327,511	85,075	89,277				27.020			27.020		715	130	118.052			110.072
FAWN LAKE	527,511	05,075	89,277				27,930			27,930		/15	150	118,052			118,052

							INTE	RGOVEF	RNMENTA	AL REVEN	NUES							Total
	Name of Town	Taxable Tax Capacity	Tax Levy Payable 2001	Taxes	Assess-	Licenses and Permits	Federal Grants	State Grants	County Grants	Local Units Grants	Total	Charges for Services	Interest Earnings	All Other Revenues	Total Revenues	Borrowing	Transfers In	Revenues & Other Sources
	GORDON	303,670	34,220	34,834		2		24,601			24,601		2,532	3,233	65,202			65,202
	GREY EAGLE	542,308	110,647	111,617		10,845		24,319	98		24,417	160	1,599	26,706	175,344	200,120		375,464
	HARTFORD	184,420	94,633	93,539				54,538			54,538	789	440		149,306			149,306
	IONA	98,750	41,603	40,960				45,860	2,443		48,303		9,009	234	98,506			98,506
	KANDOTA	316,594	49,962	49,804				17,413			17,413	2	2,496	206	69,921			69,921
	LESLIE	438,753	41,203	41,066		32		23,881			23,881		203	7	65,189	2,191		67,380
	LITTLE ELK	129,941	38,713	38,620				30,876			30,876	13	831		70,340			70,340
	LITTLE SAUK [1]	225,342	69,439															
	LONG PRAIRIE	382,033	50,295	45,000		4		29,551			29,551		703	207	75,465			75,465
	MORAN	164,397	64,504	59,914		45	635	24,154			24,789		457	12	85,217	32,125		117,342
	REYNOLDS	178,202	68,789	69,133				33,186			33,186		3,143	2,815	108,277		2,000	110,277
	ROUND PRAIRIE	190,245	46,292	46,895		25		34,569			34,569	4,556	1,452	69	87,566		2,000	89,566
	STAPLES	235,431	127,149	123,805	1,179		3,371	59,367			62,738	472	172	2,609	190,975			190,975
	STOWE PRAIRIE	119,310	44,607	44,932		380		46,983			46,983	4	5,239		97,538			97,538
89	TURTLE CREEK	207,619	44,895	53,521		4		25,175			25,175		201	63	78,964			78,964
•••	VILLARD	224,769	80,272	79,810				59,030			59,030		1,038	10,518	150,396	58,693	8,000	217,089
	WARD	143,371	25,718	26,103				60,648			60,648		6,940	137	93,828			93,828
	WEST UNION	110,754	20,645	20,933				25,733			25,733		2,536	2,398	51,600			51,600
	WYKEHAM	118,756	37,489	38,284				32,293			32,293		1,551	10,745	82,873			82,873
	County Total	6,307,194	1,624,947	1,558,683	53,512	15,489	17,384	953,748	9,556		980,688	6371	56,716	84,414	2,755,873	353,129	13,750	3,122,752
Т	RAVERSE																	
	ARTHUR	147,316	16,517	15,899				14,524			14,524			50	30,473			30,473
	CLIFTON	264,736	20,001	17,500				16,216			16,216		746	4	34,466			34,466
	CROKE	207,368	6,285	6,200				15,116			15,116		4,207		25,523			25,523
	DOLLYMOUNT	270,898	11,879	11,879				13,986			13,986		397	6	26,268			26,268
	FOLSOM	121,007	5,368	4,917				12,624			12,624		903	6	18,450			18,450
	LAKE VALLEY	396,816	16,873	16,585				25,069			25,069	4	3,810		45,468			45,468
	LEONARDSVILLE	214,452	10,264	10,100				16,780			16,780		872		27,752			27,752
	MONSON	440,449	21,829	21,743				16,178			16,178		419		38,340			38,340
	PARNELL	198,697	5,758	5,598				15,442			15,442		4,102		25,142			25,142
	REDPATH	254,532	7,746	7,821				11,293			11,293		2,258		21,372			21,372
	TARA	209,242	8,726	8,699				11,945			11,945		1,590		22,234			22,234
	TAYLOR	299,341	17,380	18,673				13,933			13,933		352		32,958			32,958
	TINTAH	231,302	7,279	7,426				10,093			10,093		244	800	18,563			18,563

25,451		Borrowing 	Transfers In 	Total Revenues & Other Sources 23,948 25,451 416,408
25,451	25,451			25,451
2 416,408	416,408			416 400
				410,408
02 117,676	117,676	746		118,422
33 146,157	146,157			146,157
25 106,108	106,108			106,108
48,212	48,212			48,212
156,828	156,828			156,828
92,750	92,750			92,750
28,719	28,719			28,719
56 74,716	74,716			74,716
54 45,538	45,538			45,538
25,780	25,780			25,780
32 113,053	113,053			113,053
96,332	96,332			96,332
74 44,807	44,807			44,807
47 141,380	141,380			141,380
53,765	53,765			53,765
86,396	86,396			86,396
32 99,952	99,952			99,952
5 1,478,169	1,478,169	746		1,478,915
4 30,330	30,330			30,330
	114,100			114,100
	32,082			32,082
14,558	14,558			14,558
38,587	38,587			38,587
13,260	13,260			13,260
12 34,404	34,404			34,404
6 40,712	40,712			40,712
	02 83 25 92 56 54 74 47 11 32 55 4 4 4 04 12 6	83 146,157 25 106,108 25 106,108 25 106,108 92 92,750 28,719 56 74,716 54 45,538 26,780 82 113,053 96,332 74 44,807 47 141,380 53,765 11 86,396 32 99,952 55 1,478,169 4 30,330 4 114,100 04 32,082 14,558 38,587 34,404	83 146,157 25 106,108 25 106,108 07 156,828 92 $92,750$ 92 $92,750$ 56 $74,716$ 54 $45,538$ 82 $113,053$ 82 $113,053$ 74 $44,807$ 47 $141,380$ 47 $141,380$ 32 $99,952$ 55 $1,478,169$ 746 4 $30,330$ $38,587$ $38,587$ $13,260$ 12 $34,404$	83 146,157 25 106,108 25 106,108 25 106,108 07 156,828 92 $92,750$ 92 $92,750$ 56 $74,716$ 54 $45,538$ 82 113,053 82 113,053 74 $44,807$ 47 141,380 11 $86,396$ 32 $99,952$ 55 $1,478,169$ 746 4 $30,330$ 4 $30,330$ 4 $30,330$ 4 $30,330$

INTERGOVERNMENTAL REVENUES

							INTE	RGOVEF	KNMENTA	AL REVER	NUES							Total
	Name of Town	Taxable Tax Capacity	Tax Levy Payable 2001	Taxes	Special Assess- ments	Licenses and Permits	Federal Grants	State Grants	County Grants	Local Units Grants	Total	Charges for Services	Interest Earnings	All Other Revenues	Total Revenues	Borrowing	Transfers In	Revenues & Other Sources
	ORTON	78,124	10,685	13,041	l			14,147			14,147		1,814		29,002			29,002
	RED EYE	166,970	45,706	44,798	3			20,649			20,649	158	546	30	66,181		2,972	69,153
	ROCKWOOD	122,849	18,264	17,801	I			13,673			13,673		578	4	32,056			32,056
	SHELL RIVER	103,745	21,650	24,534	4			14,503			14,503	4	3,697		42,738			42,738
	THOMASTOWN	386,740	59,643	62,172				18,971			18,971	4,538	3,144	5,424	94,249			94,249
	WADENA	304,342	51,708	51,708	3			36,169			36,169	4	1,869	60	89,810			89,810
	WING RIVER	157,694	16,780	18,695	5 360			26,433			26,433	26	2,276	961	48,751			48,751
	County Total	2,406,697	404,551	416,368	360	20		263,662	3,181		266,843	4756	25,364	7,109	720,820		2,972	723,792
W	/ASECA																	
	ALTON	477,115	34,987	33,876	5			25,662			25,662	1,742	2,066	1,091	64,437			64,437
	BLOOMING GROVE	645,427	44,593	44,033	3			14,812			14,812	6	10,792	252	69,895			69,895
	BYRON [1]	562,641	47,217															
70	FREEDOM	508,887	50,904	49,463	3			26,387	30		26,417	426	3,462	1,693	81,461			81,461
	IOSCO	598,235	60,482	59,277	7		436	19,650			20,086	2,222	8,146	572	90,303			90,303
	JANESVILLE	406,230	52,554	53,637	7	10		25,678			25,678	50	3,684	175	83,234	24,000		107,234
	NEW RICHLAND	641,715	53,930	52,014	1	25	54	28,330			28,384	360	4,634	4	85,421			85,421
	OTISCO	530,115	39,611	39,372	2			23,242			23,242		4,669	123	67,406			67,406
	ST. MARY	614,118	34,034	33,389)			17,432			17,432			13,252	64,073			64,073
	VIVIAN	435,074	37,308	36,161	l			27,547			27,547		1,368	25	65,101			65,101
	WILTON	535,470	49,209	47,343	3 1,170			28,462			28,462		2,526	305	79,806			79,806
	WOODVILLE	1,078,135	84,170	84,341	21,115		98	35,328	17,485		52,911	267	6,083	2,728	167,445			167,445
	County Total	7,033,162	588,999	532,906	22,285	35	588	272,530	17,515		290,633	5073	47,430	20,220	918,582	24,000		942,582
W	ASHINGTON																	
	BAYTOWN	2,315,148	159,959	179,307	7	35,146		19,290	4,642		23,932		10,914	6,003	255,302			255,302
	DENMARK	1,871,889	340,733	516,198	5,469	41,631		97,728	4,500		102,228	56,743	210	2,382	724,861		131,517	856,378
	GREY CLOUD ISLAND	389,278	51,009	64,785	5	10,918		25,563	1,579		27,142		30,037	2,431	135,313			135,313
	MAY	3,508,793	95,921	123,613	3 27,408	97,566		95,163	129,745		224,908	57,628	41,909	2,288	575,320			575,320
	NEW SCANDIA	3,659,716	774,772	878,720	62,374	130,890		230,669	407,887		638,556	78,303	55,209	36,193	1,880,245		479,064	2,359,309
	STILLWATER	3,061,701	484,963	515,564	4	62,665		100,805	8,977		109,782	2,258	60,124	53,127	803,520		172,873	976,393

_

							INTE	RGOVE	KINIMEIN I A	AL KEVEI	NUES							Total
	Name of Town	Taxable Tax Capacity	Tax Levy Payable 2001	Taxes	Assess-	Licenses and Permits	Federal Grants	State Grants	County Grants	Local Units Grants	Total	Charges for Services	Interest Earnings	All Other Revenues	Total Revenues	Borrowing	Transfers In	Revenues & Other Sources
	WEST LAKELAND	4,702,280	146,020	181,444		233,782		30,489	8,544		39,033		49,843	4,755	508,857		20,300	529,157
	County Total	19,508,805	2,053,377	2,459,631	95,251	612,598		599,707	565,874		1,165,581	194932	248,246	107,179	4,883,418		803,754	5,687,172
W	ATONWAN																	
	ADRIAN	318,163	30,369	30,369				28,668			28,668	689	5,390	51	65,167		10,000	75,167
	ANTRIM	432,244	50,534	50,818	265			16,300			16,300		571		67,954			67,954
	BUTTERFIELD	421,644	26,775	26,940				29,748	4,163		33,911	4,889	166	15	65,921		9,155	75,076
	FIELDON	392,691	34,659	34,278				16,872	2,001		18,873		2,697	588	56,436			56,436
	LONG LAKE	514,921	40,977	38,134	7,650			34,177	9,716		43,893		1,019	2,290	92,986			92,986
	MADELIA	402,182	34,753	34,651				21,162	927		22,089	1,204	6,047	501	64,492			64,492
	NELSON	315,491	39,755	41,021				33,899	11,878		45,777		360	220	87,378			87,378
	ODIN	408,413	25,080	25,500				16,575			16,575		3,952	19	46,046			46,046
	RIVERDALE	322,488	37,151	36,761				24,392	1,000		25,392		3,752	233	66,138			66,138
71	ROSENDALE	391,248	54,837	57,092				27,507	1,235		28,742		1,232	151	87,217	26,500		113,717
	SOUTH BRANCH	435,286	43,663	46,792				29,025			29,025		2,653	226	78,696			78,696
	ST. JAMES	419,912	29,575	29,708	41			20,823	894		21,717	170	3,141	59	54,836			54,836
	County Total	4,774,683	448,128	452,064	7,956			299,148	31,814		330,962	6952	30,980	4,353	833,267	26,500	19,155	878,922
W	ILKIN																	
	AKRON	152,722	10,307	10,430				13,591			13,591		1,011		25,032			25,032
	ANDREA	220,947	9,969	9,892				12,962	1,140		14,102		2,551	243	26,788			26,788
	ATHERTON	187,970	12,723	12,503				18,239			18,239		2,949	6	33,697			33,697
	BRADFORD	266,724	8,393	8,385				17,375			17,375		1,378		27,138			27,138
	BRANDRUP	447,007	21,724	21,580				23,264			23,264		475		45,319			45,319
	BRECKENRIDGE	266,018	8,731	8,597				15,041			15,041		20		23,658			23,658
	CAMPBELL	400,688	18,853	18,853				18,227			18,227		2,302		39,382			39,382
	CHAMPION	257,551	10,675	10,551				14,167			14,167		6,472	175	31,365			31,365
	CONNELLY	203,162	7,808	7,808				11,768	88		11,856		971		20,635			20,635
	DEERHORN	282,740	13,538	13,847				11,828			11,828		2,523		28,198			28,198
	FOXHOME	266,993	9,174	9,201				18,133			18,133		1,502	2	28,838			28,838
	MANSTON	174,224	16,657	16,681				8,057			8,057	2	3,752	30	28,522			28,522
		04.000																
	MCCAULEYVILLE	84,890	13,351	19,717				10,912			10,912		57	15	30,701			30,701

						INTE	KGUVEP	KNMENTA	L KEVEP	ULS							Total
Name of Town	Taxable Tax Capacity	Tax Levy Payable 2001	Taxes	Special Assess- ments	Licenses and Permits	Federal Grants	State Grants	County Grants	Local Units Grants	Total	Charges for Services	Interest Earnings	All Other Revenues	Total Revenues	Borrowing	Transfers In	Revenues & Other Sources
MITCHELL	228,592	11,135	11,388			6,312	21,291			27,603		2,497	529	42,017			42,017
NILSEN	291,911	13,372	13,372				12,746			12,746		35		26,153			26,153
NORDICK	282,764	14,964	15,285	·			13,442			13,442		1,210	147	30,084			30,084
PRAIRIE VIEW	170,017	7,971	7,734	167			18,568			18,568	4	4,272	50	30,795			30,795
ROBERTS	178,897	6,014	6,062				9,692			9,692		736	25	16,515			16,515
SUNNYSIDE	294,247	22,428	22,913				17,122			17,122		362		40,397			40,397
TANBERG	131,221	15,644	16,233				8,995			8,995		2,445		27,673			27,673
WOLVERTON	241,336	13,295	13,057				16,170			16,170		1,193		30,420			30,420
County Total	5,237,789	282,653	289,039	167		17,201	333,218	2,207		352,626	6	39,800	2,509	684,147			684,147
WINONA																	
DRESBACH	338,858	79,652	72,560)			37,357			37,357		9,828	2,982	122,727			122,727
ELBA	202,919	26,510	38,069				13,516			13,516		357	315	52,257			52,257
7 FREMONT	280,828	24,282	24,668				48,098			48,098		206	275	73,247			73,247
HART	261,476	44,447	43,552				46,844			46,844	92	3,006	3,269	96,763	56,070		152,833
HILLSDALE	182,387	66,000	72,187		257	2,811	22,349	61		25,221		108	1,784	99,557			99,557
HOMER	921,344	86,302	86,489				60,891			60,891		461	166	148,007		12,081	160,088
MOUNT VERNON	271,600	62,736	62,736	;		787	27,078			27,865		931	4,383	95,915			95,915
NEW HARTFORD	398,897	84,881	85,978	:	8		76,592	890	8,000	85,482	1,933	2,607	12,262	188,270			188,270
NORTON	319,705	46,747	44,800)			31,706			31,706		5,845	27	82,378			82,378
PLEASANT HILL	277,131	58,505	58,505	117	30		34,177	21,952		56,129	1,095	7,050	22,991	145,917			145,917
RICHMOND	376,550	75,046	76,591		207		45,802			45,802	6,911	5,071	1,122	135,704			135,704
ROLLINGSTONE	642,386	63,981	63,959		45		43,356			43,356	214	3,508	2,584	113,666			113,666
SARATOGA	371,171	60,662	60,261				46,560		857	47,417		274	191	108,143			108,143
ST. CHARLES	436,302	52,584	52,879				55,797	538		56,335	516	3,981	487	114,198			114,198
UTICA	457,390	74,344	75,142	:			34,337			34,337	140	3,787	5,865	119,271			119,271
WARREN	371,203	53,433	52,506	;	1,664		82,060			82,060	8	522	165	136,925			136,925
WHITEWATER	113,164	27,186	26,590)			14,613	25,703		40,316		743	73	67,722			67,722
WILSON	843,130	72,003	72,107		2,930		72,736			72,736	6	5,918	24,821	178,518	125,000		303,518
WISCOY	227,629	40,930	39,784				36,936	174		37,110	315	4,663	2	81,874			81,874
County Total	7,294,070	1,100,231	1,109,363	117	5,141	3,598	830,805	49,318	8,857	892,578	11230	58,866	83,764	2,161,059	181,070	12,081	2,354,210

INTERGOVERNMENTAL REVENUES

							INTE	RGUVER	KINMEN I A	AL REVE	NUES							Total
	Name of Town	Taxable Tax Capacity	Tax Levy Payable 2001	_	Special Assess- ments	Licenses and Permits	Federal Grants	State Grants	County Grants	Local Units Grants	Total	Charges for Services	Interest Earnings	All Other Revenues	Total Revenues	Borrowing	Transfers In	Revenues & Other Sources
W	RIGHT																	
	ALBION	745,460	113,518	111,557		329		63,126	4,705		67,831	28,026	563	298	208,604			208,604
	BUFFALO	1,411,929	110,921	111,822				50,948			50,948		2,057	5,965	170,792	5,000		175,792
	CHATHAM	921,627	33,888	33,626	43,920	112	1,631	37,120			38,751	7,714	13,389	1,428	138,940			138,940
	CLEARWATER	934,860	193,854	198,333	8,953	105		51,864			51,864	220	1,222	26,855	287,552		44,871	332,423
	COKATO	660,727	71,913	71,685	5,440	635		76,885	1,506		78,391	13,311	2,838	16,162	188,462			188,462
	CORINNA	2,687,017	559,302	559,302	99,713		392	101,610	7,439		109,441	12,927	7,364	61,047	849,794	76,488	582,054	1,508,336
	FRANKLIN	2,376,152	324,701	447,982	45,677	6,259	15,376	108,180	9,156		132,712		6,751	10,487	649,868		25,917	675,785
	FRENCH LAKE	873,878	114,880	114,880	52,680			93,749	40,568		134,317	4,810	2,460		309,147			309,147
	MAPLE LAKE	1,623,469	229,446	229,446	4,357			61,285			61,285		3,669	8,717	307,474			307,474
	MARYSVILLE	1,083,016	127,893	127,893	64,685	295		56,310			56,310	7,039	12,340	11,728	280,290			280,290
	MIDDLEVILLE	640,621	93,474	94,087		8,899		59,392	5,195		64,587	34,684	4,212		206,469			206,469
	MONTICELLO	2,334,197	73,480	79,926	3,538	37		160,151	7,574		167,725	21,879	46,402	992	320,499			320,499
~1	ROCKFORD	3,788,276	555,929	550,108		300	40,468	81,295	29,319		151,082	15,720	26,423	36,240	779,873		70,000	849,873
73	SILVER CREEK	1,622,506	327,293	327,293	71,611	5,026		95,755		34,088	129,843		2,710	9,672	546,155	80,015	12,880	639,050
	SOUTHSIDE	2,021,840	124,849	124,849	90,199	4		25,963	2,547		28,510	2,412	7,299	1,163	254,436	210,000	10,245	474,681
	STOCKHOLM	505,672	129,392	128,117		5,273		66,999	1,910		68,909	6,262	2,479	6,507	217,547	85,000		302,547
	VICTOR	700,883	105,174	105,841	25,085			68,357			68,357	17,713	2,462	145	219,603			219,603
	WOODLAND	771,742	157,697	141,312	40,150	240	12,624	72,407	3,602	1,137	89,770	31,497	7,934	3,480	314,383		20,000	334,383
	County Total	25,703,872	3,447,604	3,558,059	556,008	27,514	70,491	1,331,396	113,521	35,225	1,550,633	204214	152,574	200,886	6,249,888	456,503	765,967	7,472,358
YI	ELLOW MEDICINE																	
	BURTON	190,469	17,638	16,622			3,571	25,547			29,118		1,301	270	47,311			47,311
	ECHO	313,749	55,675	55,650				16,556			16,556		1,547	611	74,364			74,364
	FLORIDA	117,413	12,206	12,502				18,320			18,320	4	2,545	3,603	36,974			36,974
	FORTIER	92,701	18,502	19,243				31,701			31,701		5,621	230	56,795			56,795
	FRIENDSHIP	307,255	47,557	49,433				26,123	140		26,263		3,369		79,065			79,065
	HAMMER	172,699	36,156	36,883				25,666			25,666		3,945	8	66,502			66,502
	HAZEL RUN	293,028	31,914	31,914				24,434			24,434		436		56,784			56,784
	LISBON	270,737	25,387	26,479				24,220			24,220		104		50,803			50,803
	MINNESOTA FALLS	247,682	27,332	27,332				33,571			33,571		12,988		73,891			73,891
	NORMAN	168,349	6,922	6,917				32,378	7,738		40,116		8,835		55,868			55,868
	NORMANIA	251,037	25,549	25,977			3,296	21,616			24,912	4	6,687	204	57,784		5,461	63,245
	OMRO	187,983	11,610	11,610	10,282			22,984			22,984		4,896	4	49,776			49,776

_

INTERGOVERNMENTAL REVENUES

Name of Town	Taxable Tax Capacity	Tax Levy Payable 2001		Special Assess- ments	Licenses and Permits	Federal	State Grants	County Grants	Local Units Grants	Total	Charges for Services	Interest Earnings	All Other Revenues	Total Revenues	Borrowing	Transfers In	Total Revenues & Other Sources
OSHKOSH	194,222	18,585	18,555			5,062	23,791			28,853		968	4	48,380			48,380
POSEN	314,705	44,776	45,338				23,856			23,856		2,039	78	71,311			71,311
SANDNES	340,411	38,963	38,138				30,038			30,038		1,947	100	70,223			70,223
SIOUX AGENCY	270,840	38,174	38,523			5,894	21,239			27,133	4	1,994	1,504	69,158			69,158
STONY RUN	391,243	41,472	42,192	515	146	9,422	37,546			46,968		2,858		92,679	53,000		145,679
SWEDE PRAIRIE	259,291	11,318	11,251				18,040			18,040		3,830		33,121			33,121
TYRO	265,554	41,312	41,312				22,197			22,197		1,162		64,671			64,671
WERGELAND	140,830	25,635	26,131				53,157			53,157		582	111	79,981			79,981
WOOD LAKE	301,237	48,508	22,405				28,058			28,058		2,430	952	53,845		5,410	59,255
County Total	5,091,435	625,191	604,407	10,797	146	27,245	561,038	7,878		596,161	12	70,084	7,679	1,289,286	53,000	10,871	1,353,157
State Total	786,187,557	99,163,844	102,316,860	7,759,514	2,973,044	10,880,889	56,159,906	3,074,325	830,139	70,945,259	5,295,671	6,988,699	5,980,033	202,259,080	12,456,644	11,377,448	226,093,172

74

				Cur	rent Expe	nditures				C	apital Out	lay							Total
	Name of Town	Pop.	General Government	Fire	Road and Bridge	Water and Sewer	All Other*	Total Current Expenditures	General Government	Fire	Road and Bridge	Water and Sewer	All Other*	Total Capital Outlay	Principal Payments		Total Expenditures	Transfers Out	Expenditures
AIT	KIN																		
	AITKIN	642	18,777	8,200	106,840			133,817							3,026	3,070	139,913	17,450	157,363
	BALL BLUFF	300	13,638	13,647	15,245		5,748	48,278			6,196			6,196			54,474		54,474
	BALSAM	34	2,316	251	997			3,564									3,564		3,564
	BEAVER	76	6,853	1,506	17,750			26,109									26,109		26,109
	CLARK	148	6,434	649	18,721			25,804									25,804		25,804
	CORNISH	27	7,598	582	12,267		1,644	22,091									22,091		22,091
	FARM ISLAND	1,071	31,084	9,200	39,795		190	80,269			147,079			147,079			227,348	78,320	305,668
	FLEMING	327	29,380	7,634	15,969		500	53,483			21,443			21,443			74,926		74,926
	GLEN	442	18,023	4,400	43,887		7,649	73,959									73,959	17,833	91,792
	HAUGEN	163	9,687	1,952	24,413			36,052									36,052		36,052
	HAZELTON	712	34,349	3,500	85,278		9,888	133,015			523			523			133,538		133,538
	HILL LAKE	447	9,049	11,617	26,120		1,668	48,454									48,454		48,454
	IDUN	235	15,512	2,446	24,114		429	42,501									42,501		42,501
	JEVNE	321	11,934	2,289	53,713		5,460	73,396					6,382	6,382			79,778		79,778
75	KIMBERLY	245	13,530	2,157	15,015		11,622	42,324	2,000					2,000			44,324		44,324
	LAKESIDE	495	17,461	11,881	54,258		4,063	87,663									87,663		87,663
	LEE	54	3,839	671	7,838		2,250	14,598									14,598		14,598
	LIBBY	47	4,307	1,221	15,589			21,117									21,117		21,117
	LOGAN	231	15,691	2,252	48,512			66,455									66,455		66,455
	MACVILLE	204	11,860	4,451	13,349		343	30,003			9,900			9,900			39,903		39,903
	MALMO	332	9,768	3,500	35,922		7,297	56,487									56,487		56,487
	MCGREGOR	116	4,961	489	9,082			14,532									14,532	2,309	16,841
	MILLWARD	69	6,185	778	8,660			15,623			10,734			10,734			26,357		26,357
	MORRISON	186	15,318	1,750	17,656			34,724									34,724		34,724
	NORDLAND	853	18,507	8,200	44,068			70,775			62,970			62,970			133,745		133,745
	PLINY	120	4,869	1,497	5,826		1,237	13,429									13,429		13,429
	RICE RIVER	158	6,523	817	7,087		688	15,115			3,648			3,648			18,763		18,763
	SALO	119	3,727	514	13,739		780	18,760			4,975			4,975			23,735		23,735
	SEAVEY	64	12,111	915	16,352		559	29,937									29,937		29,937
	SHAMROCK	1,172	74,829	20,008	135,656			230,493			17,643			17,643	10,000	10,225	268,361		268,361
	SPALDING	237	5,798	1,013	5,550		500	12,861									12,861		12,861
	SPENCER	602	11,110	4,000	19,624		1,067	35,801			8,346			8,346			44,147		44,147
	TURNER	144	21,685	2,264	8,266		9,715	41,930	6,088		6,000		1,404	13,492			55,422		55,422
	VERDON	44	3,419	3,247	3,010			9,676			3,704			3,704			13,380		13,380
	WAGNER	320	8,510	5,856	26,861		250	41,477			2,429			2,429			43,906		43,906
	WAUKENABO	340	13,616	8,549	40,746		10,402	73,313							5,000		78,313		78,313
	WEALTHWOOD	262	12,845	6,024	35,066		1,648	55,583									55,583		55,583
	WHITE PINE	34	2,640	574	1,504			4,718									4,718		4,718

[1] Failed to report in time for this publication.

Name of Town Pop Government Fire Bridge Sever Other+ Expenditures Sever Government Fire Bridge Sever Other+ Other+ <tho< th=""><th>anu</th><th></th><th></th><th></th><th></th><th></th><th></th><th>lay</th><th>apital Outl</th><th>Ca</th><th></th><th></th><th></th><th>nditures</th><th>rent Expe</th><th>Curi</th><th></th><th></th><th></th><th></th></tho<>	anu							lay	apital Outl	Ca				nditures	rent Expe	Curi				
WILLIAMS 153 6.70 1.86 1.54 150 22.29 <		Transfer Out				Capital		and	and	Fire		Current		and	and	Fire		Pop.	Name of Town	
County Total 11,50 57,49 165,663 1,099,221 89,288 1.591,621 8,088 524,226 7,766 340,109 18,025 13,295 2,263,442 1 AXOKA BURNS 3,557 126,001 36,889 193,714 138,167 494,771 37,936 126,358 49,359 213,653 103,725 24,834 8370,03 1 LNWOOD 4,668 285,454 79,897 156,252 181,116 702,119 215,633 8964 17,406 8,313 14,475 11,500 886 1031,585 6 County Total 12,182 729,865 181,676 683,211 532,62 212,697 325,615 8,964 148,854 6,294 41,887 240,384 39,526 2,948,294 7 ATLANTA 113 8,627 3,500 124,403 106,5177	22,259		22,259									22,259	150		ě	1,805	6,720	153	WILLIAMS	
ANOKA BURNS 3.557 126,01 36,88 193,714 138,167 494,771 37,336 126,358 90,193 213,653 103,725 24,84 837,003 1 LUNWOOD 4668 285,44 19,897 16,252 181,116 702,719 281,503 8,964 17,466 8,513 316,476 11,500 888 1,61,88,36 6 County Total 12,182 739,865 81,466 683,211 532,245 21,26,97 325,615 8,964 143,854 62,254 51,187 240,344 39,552 29,48,29 7 MICKIR 113 8,622 3,566 92,220 1,1123 105,571 18,834 62,051 55,023 7 3,501 3,501 55,023 7 3,501 3,501 55,023 10,013 10,	49,812		49,812			18,636			18,636			31,176	3,541		11,292	3,357	12,986	194	WORKMAN	
BURNS 3,57 126,001 36,889 193,714 138,167 494,771 37,936 126,358 49,359 213,653 103,725 24,84 837,001 1 COLLMBUS 39,97 318,410 64,800 333,245 212,962 929,97 6,176 5,082 11,251 125,159 13,784 107,708 8 County Total 12,162 72,966 181,676 683,211 532,245 2,16,97 325,615 8,964 143,854 62,954 541,887 240,384 39,326 29,82,94 7 BURNS 1,147 113 8,622 3,969 92,200 1,123 105,969 7,500 126,405 1 55,654 128,814 124,405 MURINON 1,304 19,297 17,000 57,179 14,637 7,500 <td>12 2,378,954</td> <td>115,912</td> <td>2,263,042</td> <td>13,295</td> <td>18,026</td> <td>340,100</td> <td>7,786</td> <td></td> <td>324,226</td> <td></td> <td>8,088</td> <td>1,891,621</td> <td>89,288</td> <td></td> <td>1,099,221</td> <td>165,663</td> <td>537,449</td> <td>11,740</td> <td>County Total</td> <td></td>	12 2,378,954	115,912	2,263,042	13,295	18,026	340,100	7,786		324,226		8,088	1,891,621	89,288		1,099,221	165,663	537,449	11,740	County Total	
COLUMBUS 3.957 318,410 64,880 333,245 212,962 929,507 6,176 5,082 11,258 125,19 13,784 1,079,708 LINWOOD 4,685 225,544 79,897 156,252 181,116 702,719 281,503 8,964 143,854 62,954 541,387 240,384 39,526 298,829 73,784 109,708 BECKER ATLANTA 113 8,622 3,596 92,320 1,123 105,571 18,834 12,88 4 124,405 AUDRIDON 416 16,096 3,930 32,106 600 52,722 3,501 138,44 134,49 134,49 13,494 13,404 134,49 134,49 <td></td> <td>NOKA</td> <td>ANO</td>																			NOKA	ANO
LINWOD 4.668 28.5.45 79.87 156.22 18.116 702.79 28.130 8.964 17.496 8.513 31.6,76 11.500 8.88 1.031.88 6 County Total 12.82 79.865 181.676 683.211 532.245 2,126.97 325.615 8.964 143.854 62.954 541.37 203.36 39.56 2,98.29 7 ATLANTA 113 8.622 3.506 32.106 6.00 52.752 18.834 </td <td>85 982,888</td> <td>145,885</td> <td>837,003</td> <td>24,854</td> <td>103,725</td> <td>213,653</td> <td>49,359</td> <td></td> <td>126,358</td> <td></td> <td>37,936</td> <td>494,771</td> <td>138,167</td> <td></td> <td>193,714</td> <td>36,889</td> <td>126,001</td> <td>3,557</td> <td>BURNS</td> <td></td>	85 982,888	145,885	837,003	24,854	103,725	213,653	49,359		126,358		37,936	494,771	138,167		193,714	36,889	126,001	3,557	BURNS	
County Total 12,182 729,865 181,676 683,211 532,245 2,126,97 325,615 8,964 143,854 62,954 541,387 240,384 39,526 2,948,294 7 BECKER ATLANTA 113 8,662 3,506 92,320 1,123 105,571 3,501 3,501 6,600 32,752 3,501 6,600 <td< td=""><td>61 1,093,069</td><td>13,361</td><td>1,079,708</td><td>13,784</td><td>125,159</td><td>11,258</td><td>5,082</td><td></td><td></td><td></td><td>6,176</td><td>929,507</td><td>212,962</td><td></td><td>333,245</td><td>64,890</td><td>318,410</td><td>3,957</td><td>COLUMBUS</td><td></td></td<>	61 1,093,069	13,361	1,079,708	13,784	125,159	11,258	5,082				6,176	929,507	212,962		333,245	64,890	318,410	3,957	COLUMBUS	
BECKER ATLANTA 113 8,622 3,506 92,320 1,123 105,571 IR,834 18,834 124,405 AUDUBON 416 16,066 3,950 32,106 11,23 105,571 IR,834 18,834 124,405 AUDUBON 416 16,066 3,950 32,106 12,473 105,549 7,500 3,501 13,449 CALLAWAY 260 4,755 1,610 28,272 34,637 <t< td=""><td>00 1,641,583</td><td>610,000</td><td>1,031,583</td><td>888</td><td>11,500</td><td>316,476</td><td>8,513</td><td></td><td>17,496</td><td>8,964</td><td>281,503</td><td>702,719</td><td>181,116</td><td></td><td>156,252</td><td>79,897</td><td>285,454</td><td>4,668</td><td>LINWOOD</td><td></td></t<>	00 1,641,583	610,000	1,031,583	888	11,500	316,476	8,513		17,496	8,964	281,503	702,719	181,116		156,252	79,897	285,454	4,668	LINWOOD	
ATLANTA 113 8,622 3,506 92,30 1,123 105,571 18,834 18,834 18,834 18,834 18,834 18,834 12,405 AUDUBON 416 16,06 3,950 32,106 600 52,752 3,501 3,501 3,501 3,501 11,440 56,253 CALLAWAY 260 4,755 1.010 25,272 3,4637 11,440 11,440 <td>46 3,717,540</td> <td>769,246</td> <td>2,948,294</td> <td>39,526</td> <td>240,384</td> <td>541,387</td> <td>62,954</td> <td></td> <td>143,854</td> <td>8,964</td> <td>325,615</td> <td>2,126,997</td> <td>532,245</td> <td></td> <td>683,211</td> <td>181,676</td> <td>729,865</td> <td>12,182</td> <td>County Total</td> <td></td>	46 3,717,540	769,246	2,948,294	39,526	240,384	541,387	62,954		143,854	8,964	325,615	2,126,997	532,245		683,211	181,676	729,865	12,182	County Total	
AUDUBON 416 16.096 3.950 32.106 600 52.752 3.501 3.501 3.501 3.501 3.501 3.501 3.501 5.523 BURLINGTON 1.304 19.297 17.000 57.179 12.473 105.949 7.500 7.500 3.617 3.617 11.349 CALLAWAY 260 4.755 1.610 28.272 3.648 65.468 65.468 65.458 65.253 7.495 65.264 7.495 7.495 7.495 7.495 7.495 7.495 <td></td> <td>ECKER</td> <td>BEC</td>																			ECKER	BEC
AUDUBON 416 16.096 3.950 3.2106 600 52.752 3.501	124,405		124,405			18.834			18.834			105.571	1.123		92.320	3,506	8.622	113	ATLANTA	
BURLINGTON 1,304 19,297 17,000 57,179 12,473 105,949 7,500 7,500 11,344 12,473 CALLAWAY 260 4,755 1,610 28,272 34,637 .																				
CALLAWAY 260 4,755 1,610 28,272 34,637		82,278	,			, i			,		7.500	,			,	,	,			7
CARSONVILLE 252 13.604 25,628 16.708 5,982 59.922 65,468 65,468 65,468 125,390 CORMORANT 965 202,036 13,640 106,381 5,011 50,137 5,664 5,664 7,495 7,495 7,495 7,495 7,495 7,495 7,495 7,495 7,495 7,495 7,495 7,495 7,495 7,495 7,495 7,495 7,632 10,517 6,232 6,232 6,248 7,618 7,617 <td></td> <td>·</td> <td>,</td> <td></td> <td></td> <td></td> <td></td> <td></td> <td>,</td> <td></td> <td>5</td>											·	,						,		5
CORMORANT 965 202,036 13,640 106,381		7,000				65.468				65,468			5,982							
CUBA 208 10,633 4,221 30,272 5,011 50,137 7,495 7,495 7,495 5,632 DETROIT 2,359 31,907 33,633 130,914 4,407 200,861 19,517 19,517 19,517 220,378 EAGLE VIEW 165 10,035 3,000 10,952 2,400 26,387 6,232 6,232 6,232 19,517 10,513 32,619 ERIE 1,621 34,903 22,151 80,321 5,292 37,610 6,232 16,753 1 EVERGREEN 200 11,263 4,590 16,465 5,292 37,610 17,91 37,610 GREEN VALLEY 346 15,845 5,481 41,607 5,285 <t< td=""><td><i>,</i></td><td></td><td></td><td></td><td></td><td></td><td></td><td></td><td></td><td>,</td><td></td><td>,</td><td></td><td></td><td>,</td><td></td><td>,</td><td></td><td></td><td></td></t<>	<i>,</i>									,		,			,		,			
DETROIT 2,359 31,907 33,633 130,914 4,407 200,861 19,517 19,517 19,517 220,378 EAGLE VIEW 165 10,035 3,000 10,952 2,400 26,387 6,232 6,232 6,232 32,619 ERIE 1,621 34,903 22,151 80,321 3,300 140,675 27,178 27,178 6,232 6,232 6,232 6,232 27,178 6,232 27,178 6,232 6,232 6,232 6,232 6,232 6,232 6,232 6,232 6,232 6,232 6,737 7,717 <td></td> <td></td> <td></td> <td></td> <td></td> <td>7,495</td> <td></td> <td></td> <td>7,495</td> <td></td> <td></td> <td></td> <td></td> <td></td> <td></td> <td></td> <td></td> <td>208</td> <td>CUBA</td> <td></td>						7,495			7,495									208	CUBA	
ERIE 1,621 34,903 22,151 80,321 3,300 140,675 27,178 27,178 27,178 167,853 1 EVERGREEN 290 11,263 4,590 16,465 5,292 37,610 <td></td> <td>3,000</td> <td></td> <td>2,359</td> <td></td> <td></td>		3,000																2,359		
ERIE 1,621 34,903 22,151 80,321 3,300 140,675 27,178 27,178 167,853 1 EVERGREEN 290 11,263 4,590 16,465 5,292 37,610 37,610	32,619		32,619			6,232			6,232			26,387	2,400		10,952	3,000	10,035	165	EAGLE VIEW	
FOREST 58 14,489 4,575 27,093 11,634 57,791 57,791 GREEN VALLEY 346 15,845 5,481 41,607 5,285 68,218 1,991 9,100 11,091 79,309 HAMDEN 220 6,081 5,186 51,961 750 63,978 24,052 24,052 24,052 11,091 88,030 HEIGHT OF LAND 639 38,051 38,056 5,063 81,170 30,292 30,292 11,462 HOLMESVILLE 457 20,787 2,435 42,033 4,961 70,216 30,292 70,216 LAKE EUNICE 1,198 49,344 7,959 78,147 11,47 136,597 70,1	00 287,853	120,000	167,853			27,178			27,178			140,675	3,300		80,321	22,151	34,903	1,621	ERIE	
GREEN VALLEY 346 15,845 5,481 41,607 5,285 68,218 1,991 9,100 11,091 79,309 HAMDEN 220 6,081 5,186 51,961 750 63,978 24,052 24,052 88,030 HEIGHT OF LAND 639 38,051 38,056 5,063 81,170 30,292 30,292 11,1462 HOLMESVILLE 457 20,787 2,435 42,033 4,961 70,216 30,292 70,216 LAKE EUNICE 1,198 49,344 7,959 78,147 1,147 136,597 70,148 70,148 24,815 58,816 290,376 LAKE PARK 418 21,765 4,550 34,557 60,872 17,120 17,120 77,992	37,610											37,610	5,292		16,465	4,590	11,263	290	EVERGREEN	
HAMDEN2206,0815,18651,96175063,97824,05224,05288,030HEIGHT OF LAND63938,05138,0565,06381,17030,29230,292111,462HOLMESVILLE45720,7872,43542,0334,96170,21670,14870,148LAKE EUNICE1,19849,3447,95978,1471,147136,59770,14870,14824,81558,816290,376LAKE PARK41821,7654,55034,55760,87217,12017,12077,992	57,791		57,791									57,791	11,634		27,093	4,575	14,489	58	FOREST	
HEIGHT OF LAND 639 38,051 38,056 5,063 81,170 30,292 30,292 11,462 HOLMESVILLE 457 20,787 2,435 42,033 4,961 70,216 70,216 LAKE EUNICE 1,198 49,344 7,959 78,147 1,147 136,597 70,148 70,148 24,815 58,816 290,376 LAKE PARK 418 21,765 4,550 34,557 60,872 17,120 17,120 77,992	79,309		79,309			11,091			9,100	1,991		68,218	5,285		41,607	5,481	15,845	346	GREEN VALLEY	
HOLMESVILLE 457 20,787 2,435 42,033 4,961 70,216 70,216 LAKE EUNICE 1,198 49,344 7,959 78,147 1,147 136,597 70,148 70,148 24,815 58,816 290,376 LAKE PARK 418 21,765 4,550 34,557 60,872 17,120 17,120 77,992	88,030		88,030			24,052			24,052			63,978	750		51,961	5,186	6,081	220	HAMDEN	
LAKE EUNICE 1,198 49,344 7,959 78,147 1,147 136,597 70,148 70,148 24,815 58,816 290,376 LAKE PARK 418 21,765 4,550 34,557 60,872 17,120 17,120 77,992	111,462		111,462			30,292			30,292			81,170	5,063		38,056		38,051	639	HEIGHT OF LAND	
LAKE PARK 418 21,765 4,550 34,557 60,872 17,120 17,120 77,992	70,216		70,216									70,216	4,961		42,033	2,435	20,787	457	HOLMESVILLE	
	290,376		290,376	58,816	24,815	70,148			70,148			136,597	1,147		78,147	7,959	49,344	1,198	LAKE EUNICE	
LAKE VIEW 1,730 64,496 43,812 163,370 14,777 286,455 286,455	77,992		77,992			17,120			17,120			60,872			34,557	4,550	21,765	418	LAKE PARK	
	286,455		286,455									286,455	14,777		163,370	43,812	64,496	1,730	LAKE VIEW	
MAPLE GROVE 405 8,143 2,344 11,395 21,882 21,882 21,882	21,882		21,882									21,882			11,395	2,344	8,143	405	MAPLE GROVE	
OSAGE 774 36,839 5,557 42,992 85,388 44,301 44,301 129,689	00 136,189	6,500	129,689			44,301			44,301			85,388			42,992	5,557	36,839	774	OSAGE	
PINE POINT 419 8,062 2,676 6,852 5,885 23,475 23,475	23,475		23,475									23,475	5,885		6,852	2,676	8,062	419	PINE POINT	
RICEVILLE 103 10,491 1,729 25,464 74 37,758 483 6,216 6,699 44,457	44,457		44,457			6,699			6,216		483	37,758	74		25,464	1,729	10,491	103	RICEVILLE	
RICHWOOD 610 11,209 2,498 52,578 878 67,163 67,163	67,163		67,163									67,163	878		52,578	2,498	11,209	610	RICHWOOD	
ROUND LAKE 157 7,955 8,728 22,072 38,755 10,000 8,626 18,626 57,381	57,381		57,381			18,626			8,626	10,000		38,755			22,072	8,728	7,955	157	ROUND LAKE	
RUNEBERG 387 20,324 4,122 47,681 72,127 72,127	72,127		72,127									72,127			47,681	4,122	20,324	387	RUNEBERG	

				Cur	rent Expe	nditures	ł			Ca	apital Out	lay							Total
Na	ame of Town	Pop.	General Government	Fire	Road and Bridge	Water and Sewer	All Other*	Total Current Expenditures	General Government	Fire	Road and Bridge	Water and Sewer	All Other*	Total Capital Outlay	Principal Payments	Interest Payments	Total Expenditures	Transfers Out	Expenditures
SA	AVANNAH	162	9,486	1,143	16,616		300	27,545									27,545		27,545
SI	HELL LAKE	314	16,158	5,372	23,571		2,609	47,710			2,656			2,656			50,366		50,366
SI	ILVER LEAF	493	14,995	5,786	19,615		9,533	49,929									49,929		49,929
SI	PRING CREEK	120	6,462	1,650	64,267		1,927	74,306			10,193			10,193			84,499		84,499
SI	PRUCE GROVE	358	15,982	4,344	66,842		3,353	90,521			666			666			91,187		91,187
SU	UGAR BUSH	537	14,071	2,812	18,749		3,546	39,178			1,431			1,431			40,609		40,609
T	OAD LAKE	465	15,589	7,119	21,666		8,172	52,546									52,546		52,546
T	WO INLETS	237	29,997	2,362	21,702		8,597	62,658			19,088			19,088			81,746	20,000	101,746
W	VALWORTH	88	7,981	2,514	28,783		8,969	48,247			3,438			3,438			51,685		51,685
W	VHITE EARTH	799	8,086	3,356	26,808		1,288	39,538			4,127			4,127			43,665		43,665
W	VOLF LAKE	227	10,560	2,473	11,772		4,567	29,372			18,430			18,430	6,000	119	53,921		53,921
C	County Total	19,674	846,399	271,512	1,608,139		260,362	2,986,412	7,983	83,123	352,641			443,747	30,815	58,935	3,519,909	238,778	3,758,687
BELTRA	MI																		
	LASKA	197	9,209	2,970	19,992			32,171			5,818			5,818			37,989		37,989
-	ATTLE	60	300	703	1,878		1,634	4,515						·			4,515		4,515
B	EMIDJI	2,934	75,215	35,486	46,224			156,925	6,520					6,520			163,445		163,445
B	ENVILLE	65	4,728	1,644	7,707			14,079			7,405			7,405			21,484		21,484
Bl	BIRCH	116	6,763	1,525	1,472			9,760			4,923			4,923			14,683		14,683
	UZZLE	286	8,717	3,100	15,960			27,777			7,899			7,899	1,700	34	37,410	387	37,797
	CORMANT	207	6,664	2,657	4,270			13,591									13,591	3,000	16,591
	URAND	175	9,413	2,969	1,992		2,569	16,943			2,389			2,389			19,332		19,332
	CKLES	1,033	6,121	12,023	36,368		5,000	59,512			39,462			39,462			98,974		98,974
	ROHN	1,408	55,303	14,836	43,851		4,133	118,123			3,953			3,953			122,076		122,076
	RANT VALLEY	1,450	18,169	29,453	112,761		8,398	168,781									168,781		168,781
	IAGALI	319	5,599	3,732	15,162			24,493			5,005			5,005			29,498	5,000	34,498
	IAMRE	15	1,475	673	3,954		6,599	12,701					222	222			12,923		12,923
	IINES	674	12,310	8,497	15,721		4,260	40,788			1,503			1,503			42,291		42,291
	IORNET	227	8,435	3,174	10,758		5,924	28,291			1,963			1,963			30,254	24,000	54,254
	ONES	277	6,829	2,075	15,905		1,376	26,185			1,050			1,050			27,235		27,235
	ELLIHER	150	2,546	1,350	1,831			5,727			1,050			1,050			5,727		5,727
	AMMERS	492	22,038	7,900	39,063		31,417	100,418									100,418		100,418
	ANGOR	186	6,052	2,382	17,962		125	26,521			4,914			4,914			31,435		31,435
	.EE	36	3,351	880	5,876		3,534	13,641			4,914			4,914			13,641		13,641
	IBERTY	623	11,640	7,352	27,538		1,942	48,472			11,669			11,669			60,141		60,141
	IAPLE RIDGE	623 108	3,032	1,071	8,043		1,942	48,472			2,512			2,512			14,658		14,658
	IAPLE KIDGE IINNIE	108	3,614	514	8,043 8,106		1,022	13,256			2,312			2,312			14,038		13,256
М	100SE LAKE	205	7,130	2,371	25,552		1,227	36,280									36,280		36,280

				Cur	rent Expe	nditures				C	apital Out	lay							Total
	Name of Town	Pop.	General Government	Fire	Road and Bridge	Water and Sewer	All Other*	Total Current Expenditures	General Government	Fire	Road and Bridge	Water and Sewer	All Other*	Total Capital Outlay	Principal Payments	Interest Payments	Total Expenditures	Transfers Out	Expenditures and Transfers
	NEBISH	318	5,177	2,844	11,945		13,847	33,813									33,813		33,813
	NORTHERN	4,021	152,273	55,649	88,165	19,010	38,884	353,981	2,702		103,131	19,906		125,739			479,720		479,720
	OBRIEN	56	1,054	1,121	2,824			4,999									4,999		4,999
	PORT HOPE	590	19,125	6,620	10,227		5,705	41,677	7,954		3,370			11,324			53,001		53,001
	QUIRING	85	2,929	1,516	2,901		647	7,993									7,993		7,993
	ROOSEVELT	219	9,523	2,572	17,497		539	30,131			2,570			2,570			32,701		32,701
	SHOOKS	190	7,079	2,899	3,995		2,353	16,326	1,291				2,400	3,691		157	20,174		20,174
	SHOTLEY	54	4,941	2,222	6,562		13,374	27,099									27,099		27,099
	SPRUCE GROVE	63	2,382	731	4,000		153	7,266									7,266		7,266
	STEENERSON	28	7,421	656	9,631		2,085	19,793	350		2,185			2,535			22,328		22,328
	SUGAR BUSH	193	6,868	2,474	22,100			31,442			5,000			5,000			36,442		36,442
	SUMMIT	259	12,762	5,084	5,186		60	23,092					799	799	13,205		37,096		37,096
	TAYLOR	108	12,028	1,913	7,721			21,662			1,381			1,381			23,043		23,043
	TEN LAKE	1,005	26,183	11,384	55,475		3,720	96,762							12,056	3,370	112,188	10,953	123,141
	TURTLE LAKE	1,122	27,199	21,131	152,801		5,295	206,426									206,426	20,446	226,872
78	TURTLE RIVER	1,098	25,305	14,941	40,713		782	81,741			8,084			8,084			89,825	8,270	98,095
\sim	WASKISH	116	10,705	3,477	13,842		25,371	53,395			992		37,742	38,734			92,129		92,129
	WOODROW	74	9,821	1,636	1,671			13,128			1,140			1,140			14,268		14,268
	County Total	20,861	637,428	288,207	945,202	19,010	191,975	2,081,822	18,817		228,318	19,906	41,163	308,204	26,961	3,561	2,420,548	72,056	2,492,604
BEN	TON																		
DLI	ALBERTA	772	14,430	9,377	21,531		16,148	61,486	4,401					4,401			65,887		65,887
	GILMANTON	769	14,349	12,356	59,713			86,418									86,418		86,418
	GLENDORADO	785	18,595	12,330	32,532		242	61,691			14,320			14,320			76,011		76,011
	GRAHAM	567	17,033	6,119	22,909			46,061			3,512			3,512			49,573	6,000	55,573
	GRANITE LEDGE	685	13,592	5,691	37,423		3,450	60,156						5,512			60,156	0,000	60,156
	LANGOLA	916	18,158	37,203	60,974		5,450	116,335			15,365			15,365			131,700		131,700
	MAYHEW LAKE	804	14,250								15,505			13,303					
	MAYHEW LAKE MAYWOOD			5,164	86,561			105,975									105,975		105,975
		860	15,124	11,216	27,228			53,568									53,568		53,568
	MINDEN	1,790	42,145	1,400	100,002			143,547			40,367			40,367			183,914		183,914
	SAUK RAPIDS	723	10,823		13,568			24,391									24,391		24,391
	ST. GEORGE WATAB	924 2,920	19,848 59,550	200 22,302	28,571 27,405		839	49,458 109,257	240		24,041 126,106			24,041			73,499 235,603	15,626	89,125
		2,920	59,550	22,302	27,405			109,257	240		126,106			126,346			235,603		235,603
	County Total	12,515	257,897	121,350	518,417		20,679	918,343	4,641		223,711			228,352			1,146,695	21,626	1,168,321
BIG	STONE																		
	AKRON	196	10,449	2,000	92,375		398	105,222								182	105,404		105,404

			Cur	rent Expe	nditures				C	apital Out	lay							Total
Name of Town	Pop.	General Government	Fire	Road and Bridge	Water and Sewer	All Other*	Total Current Expenditures	General Government	Fire	Road and Bridge	Water and Sewer	All Other*	Total Capital Outlay	Principal Payments	Interest Payments	Total Expenditures	Transfers Out	Expenditures
ALMOND	190	1,500	2,199	9,000		3,000	15,699									15,699		15,699
ARTICHOKE	84	8,225	2,167	11,424		1,000	22,816			63,723			63,723		48	86,587		86,587
BIG STONE	251	12,565	1,447	18,356		2,081	34,449									34,449	15,000	49,449
BROWNS VALLEY	176	11,703	5,539	30,707		700	48,649			22,893			22,893			71,542		71,542
FOSTER	123	7,717	7,134	18,664		188	33,703			28,218			28,218			61,921		61,921
GRACEVILLE	205	10,475	1,651	25,216			37,342			8,000			8,000			45,342		45,342
MALTA	90	4,772	2,418	26,005			33,195			9,070			9,070			42,265		42,265
MOONSHINE	118	10,133	1,558	29,399		900	41,990									41,990		41,990
ODESSA	147	5,899	1,370	19,088			26,357									26,357		26,357
ORTONVILLE	131	5,229	707	6,137		2,513	14,586									14,586		14,586
OTREY	104	5,045	1,157	15,426		423	22,051			14,484			14,484			36,535		36,535
PRIOR	223	18,204	3,060	47,215			68,479			10,813			10,813			79,292		79,292
TOQUA	87	13,601	1,280	23,868		3,929	42,678									42,678		42,678
County Total	2,125	125,517	33,687	372,880		15,132	547,216			157,201			157,201		230	704,647	15,000	719,647
D BLUE EARTH																		
BEAUFORD	442	6,794	13,123	51,143		4,833	75,893									75,893		75,893
BUTTERNUT VALLEY	382	9,685	10,557	22,116			42,358		15,503	148			15,651			58,009		58,009
CAMBRIA	271	14,505	5,299	17,109		2,350	39,263									39,263		39,263
CERESCO	255	3,123	12,885	33,267		4,286	53,561									53,561		53,561
DANVILLE	262	6,740	2,811	53,500		9,883	72,934									72,934		72,934
DECORIA	922	24,444	11,108	54,762		18,665	108,979									108,979		108,979
GARDEN CITY	700	6,872	10,270	34,523		18,331	69,996		17,617	415		6,000	24,032	1,531	616	96,175	35,000	131,175
JAMESTOWN	628	4,885	23,489	26,702			55,076							12,200	2,684	69,960		69,960
JUDSON	591	13,644	10,270	50,097			74,011		18,258				18,258			92,269		92,269
LE RAY	846	23,646	20,432	57,007		10,266	111,351	3,536		6,459			9,995			121,346		121,346
LIME	1,314	12,294	14,251	103,272		304	130,121							8,419		138,540		138,540
LINCOLN	227	6,396	10,879	25,878		2,612	45,765		12,685				12,685			58,450		58,450
LYRA	378	9,923	18,783	83,103		6,789	118,598		2,500				2,500			121,098		121,098
MANKATO	1,833	72,447	39,659	100,470		34,442	247,018			54,327			54,327			301,345		301,345
MAPLETON	310	6,693	10,906	61,590		7,776	86,965								243	87,208		87,208
MCPHERSON	470	18,211	6,355	43,517		20,265	88,348			33,826			33,826			122,174		122,174
MEDO	374	15,589	5,928	49,826		11,190	82,533	200					200	19,623	2,226	104,582		104,582
PLEASANT MOUND	235	13,195	5,162	56,685			75,042							25,691	4,673	105,406		105,406
RAPIDAN	1,061	36,300	31,478	115,945		4,044	187,767	14,250		85,000			99,250	10,700	65	297,782		297,782
SHELBY	294	8,676	10,325	50,331			69,332									69,332		69,332
SOUTH BEND	1,491	27,482	27,976	67,285	60,057	3,916	186,716		54,200	58,260	29,827		142,287	12,000	23,238	364,241		364,241
STERLING	276	16,997	10,615	47,464		2,699	77,775									77,775		77,775

				Cur	rent Expe	nditures			_	C	apital Out	lay							Total
	Name of Town	Pop.	General Government	Fire	Road and Bridge	Water and Sewer	All Other*	Total Current Expenditures	General Government	Fire	Road and Bridge	Water and Sewer	All Other*	Total Capital Outlay	Principal Payments	Interest Payments I	Total Expenditures	Transfers Out	Expenditures
	VERNON CENTER	301	6,268	10,292	52,268		9,863	78,691			1,616			1,616			80,307		80,307
	County Total	13,863	364,809	322,853	1,257,860	60,057	172,514	2,178,093	17,986	120,763	240,051	29,827	6,000	414,627	90,164	33,745	2,716,629	35,000	2,751,629
BRO	WN																		
	ALBIN	329	18,100	3,500	53,500			75,100									75,100		75,100
	BASHAW	255	11,945	3,380	16,135			31,460			22,264			22,264			53,724		53,724
	BURNSTOWN	260	11,589	3,400	42,479			57,468									57,468		57,468
	COTTONWOOD	938	24,338	4,062	38,033	53,717		120,150	7,044					7,044	30,842	438	158,474	23,408	181,882
	EDEN	321	13,760	4,010	78,985			96,755			109,000			109,000			205,755		205,755
	HOME	800	17,247	3,978	92,245		5,927	119,397									119,397		119,397
	LAKE HANSKA	322	22,137	8,000	42,384		5,364	77,885									77,885		77,885
	LEAVENWORTH	336	11,899	2,772	54,683		2,732	72,086					27,755	27,755			99,841	28,000	127,841
	LINDEN	343	13,156	8,000	59,979		2,778	83,913		241				241			84,154		84,154
	MILFORD	793	18,679	5,098	82,759		5,986	112,522			583			583			113,105		113,105
08	MULLIGAN	245	15,487	2,663	41,721		2,802	62,673									62,673		62,673
\cup	NORTH STAR	325	10,018	3,602	39,732			53,352									53,352	16,000	69,352
	PRAIRIEVILLE	346	12,049	2,519	44,891		5,642	65,101									65,101		65,101
	SIGEL	432	22,145	2,509	16,722			41,376	14,053		17,852			31,905			73,281		73,281
	STARK	384	9,102	3,194	43,393		6,665	62,354									62,354		62,354
	STATELY	206	7,197	3,492	45,753			56,442			5,000			5,000			61,442		61,442
	County Total	6,635	238,848	64,179	793,394	53,717	37,896	1,188,034	21,097	241	154,699		27,755	203,792	30,842	438	1,423,106	67,408	1,490,514
CAR	LTON																		
CAR	ATKINSON	319	2,791	4,500	9,139			16,430									16,430	5,000	21,430
	AUTOMBA	137	3,096	6,355	9,139			20,108			6,655			6,655			26,763	3,000	26,763
	BARNUM	978	13,275	19,581	54,883			87,739			10,000			10,000			97,739	11,400	109,139
	BESEMAN	149	10,635	5,036	28,545			44,216			10,000			10,000			44,216		44,216
	BLACKHOOF	753	11,646	17,520	26,040		11,820	67,026		24,021				24,021			91,047	1,963	93,010
	EAGLE	565			26,040 24,394					24,021				24,021				1,903	
	HOLYOKE	179	6,725	10,117	, i		777	41,236		3,039				5,376	2,177	1,126	41,236		41,236
			10,216	13,504	6,576			31,073	2,337	,				· · · · ·	,	<i>,</i>	39,752		39,752
	KALEVALA	302	5,329	8,370	19,145	2 850	5,817	38,661									38,661		38,661
	LAKEVIEW	194	14,922	7,811	5,599	3,850	500	32,682									32,682		32,682
	MAHTOWA	494	8,241	32,607	14,966			55,814			23,914			23,914			79,728		79,728
	MOOSE LAKE	956	42,676		66,242			108,918	20,621					20,621			129,539		129,539
	PERCH LAKE	998	33,952	21,450	33,147		848	89,397	7,530					7,530			96,927		96,927
	SILVER	389	5,899	5,890	18,086			29,875									29,875		29,875
	SILVER BROOK	609	21,487	7,535	7,750			36,772	1,253		351,436			352,689			389,461		389,461

				Cur	rent Expe	nditures				C	apital Out	lay							Total
	Name of Town	Pop.	General Government	Fire	Road and Bridge	Water and Sewer	All Other*	Total Current Expenditures	General Government	Fire	Road and Bridge	Water and Sewer	All Other*	Total Capital Outlay	Principal Payments	Interest Payments	Total Expenditures	Transfers Out	Expenditures
	SKELTON	372	4,648	6,900	14,838		1,712	28,098					7,444	7,444			35,542		35,542
	SPLIT ROCK	124	7,941	6,565	15,497			30,003									30,003		30,003
	THOMSON	4,361	101,866	44,185	377,139	142,433	150,373	815,996		96,267	18,088	94,135	22,126	230,616	85,565	46,392	1,178,569	435,701	1,614,270
	TWIN LAKES	1,912	54,813	43,159	37,341	60,774	12,050	208,137		51,481	175,825	380,900		608,206	26,396	9,185	851,924	10,500	862,424
	WRENSHALL	326	7,299	3,449	9,991		341	21,080			3,180			3,180			24,260		24,260
	County Total	14,117	367,457	264,534	779,975	207,057	184,238	1,803,261	31,741	174,808	589,098	475,035	29,570	1,300,252	114,138	56,703	3,274,354	464,564	3,738,918
CAR	VER																		
	BENTON	939	33,801	40,350	85,402			159,553									159,553		159,553
	CAMDEN	955	34,402	40,409	139,101		3,519	217,431	2,024		812			2,836			220,267		220,267
	CHASKA	154	4,214				5,203	9,417						2,000			9,417		9,417
	DAHLGREN	1,453	28,756	44,787	193,588		5,877	273,008							3,000	1,268	277,276		277,276
	HANCOCK	367	9,909	9,960	46,618		1,722	68,209			15,223			15,223			83,432		83,432
	HOLLYWOOD	1,102	80,294	74,474	92,175		476	247,419			78,843			78,843		3,000	329,262		329,262
81	LAKETOWN	2,331	207,979	60,497	93,788	117,714	17,501	497,479	53,987		99,288			153,275	131,765	47,144	829,663	55,000	884,663
-	SAN FRANCISCO	888	22,107	28,313	46,030		3,938	100,388			<i>JJ</i> ,200					47,144	100,388		100,388
	WACONIA	1,284	33,710	42,692	100,364		1,253	178,019			151,322			151,322			329,341	77,961	407,302
	WATERTOWN	1,432	34,582	101,122	94,183		60,379	290,266									290,266	100,000	390,266
	YOUNG AMERICA	838	25,448	26,997	83,019		6,506	141,970									141,970		141,970
	County Total	11,743	515,202	469,601	974,268	117,714	106,374	2,183,159	56,011		345,488			401,499	134,765	51,412	2,770,835	232,961	3,003,796
CAS	s																		
CAS	ANSEL	101	9 702	050	10.614			20.175									20.175		20.175
	BARCLAY	516	8,703 12,867	858 7,955	10,614 8,262		2,484	20,175 31,568			11,309			11,309			20,175 42,877		20,175
	BECKER	485	12,867		8,202 13,561									80,897					42,877
	BEULAH	483		6,416 500			929	31,802			80,897						112,699		112,699
			4,261		18,197			22,958									22,958		22,958
	BIRCH LAKE BLIND LAKE	573 88	23,692	17,989	35,653		1,544	78,878			37,671			37,671			116,549		116,549
			6,911	1,476	2,141		4,837	15,365									15,365	8,000	23,365
	BOY LAKE BOY RIVER	132 100	12,682 2,121	3,575 500	21,760 5,477		3,800	41,817	741					741			42,558	2,782	45,340
								8,098									8,098		8,098
	BULL MOOSE	107	3,633	609	3,897		644	8,783			3,003			3,003			11,786		11,786
	BUNGO	111	6,816	1,520	5,307		358	14,001			5,489			5,489			19,490		19,490
	BYRON	118	8,802	1,735	25,477		500	36,514			1,462			1,462			37,976		37,976
	CROOKED LAKE	498	60,784	21,741	85,826		18,266	186,617	24,509	253	28,649			53,411			240,028	20,000	260,028
	DEERFIELD	154	1,267	2,942	1,995		10,258	16,462									16,462		16,462
	FAIRVIEW	567	13,982	26,254	24,408		1,316	65,960		166,169	11,851			178,020			243,980		243,980
	GOULD	249	3,177	1,760	4,985			9,922									9,922		9,922

			Cur	rent Expe	nditures				C	apital Out	lay							Total
Name of Town	Pop.	General Government	Fire	Road and Bridge	Water and Sewer	All Other*	Total Current Expenditures	General Government	Fire	Road and Bridge	Water and Sewer	All Other*	Total Capital Outlay	-	Interest Payments	Total Expenditures	Transfers Out	Expenditures and Transfers
HIRAM	334	18,048	17,444	34,673		994	71,159			32,151			32,151			103,310		103,310
HOME BROOK	191	7,532	2,277	11,456			21,265			16,165			16,165			37,430		37,430
INGUADONA	190	11,191	3,483	16,941			31,615									31,615		31,615
KEGO	465	18,309	11,680	24,881		12,309	67,179									67,179		67,179
LEECH LAKE	384	14,916	4,515	15,930		2,500	37,861			3,933			3,933			41,794		41,794
LIMA	111	4,219	726			650	5,595									5,595		5,595
LOON LAKE	376	10,350	5,681	55,884		3,168	75,083	9,098					9,098	7,407	515	92,103		92,103
MAPLE	291	11,894	1,653	57,395		3,650	74,592									74,592		74,592
MAY	730	12,604	8,549	72,704		3,589	97,446									97,446		97,446
MCKINLEY	130	9,983	841	18,171		1,044	30,039									30,039		30,039
MEADOW BROOK	183	8,231	2,667	56,133			67,031	1,138					1,138			68,169		68,169
MOOSE LAKE	142	9,020	2,491	50,331		1,347	63,189									63,189		63,189
OTTER TAIL PENINSULA	43	13,630	3,167	9,951		7,425	34,173	7,229		250			7,479	10,000	3,803	55,455	24,058	79,513
PIKE BAY	1,643	59,949	23,466	47,767		27,672	158,854	2,769					2,769			161,623		161,623
PINE LAKE	170	9,031	4,740	21,423		532	35,726									35,726		35,726
PINE RIVER	1,061	13,940	14,552	77,163			105,655			67,373			67,373	19,151		192,179	11,522	203,701
PONTO LAKE	530	16,907	19,550	29,364		2,226	68,047			10,788			10,788			78,835	122	78,957
POPLAR	173	3,837	2,114	18,415		593	24,959			7,525			7,525			32,484		32,484
POWERS	918	23,602	19,145	104,415		774	147,936									147,936	21,655	169,591
REMER	183	5,197	1,975	5,411		500	13,083			4,536			4,536			17,619		17,619
ROGERS	43	4,548	3,249	10,128		1,500	19,425							622	41	20,088	10,080	30,168
SALEM	78	6,628	644	411		683	8,366	104					104			8,470		8,470
SHINGOBEE	1,745	67,969	19,210	118,184		20,768	226,131			90,489			90,489	46,318	20,608	383,546	49,122	432,668
SLATER	249	4,930	3,090	5,766			13,786									13,786		13,786
SMOKEY HOLLOW	61	6,356	981	5,360		1,224	13,921									13,921		13,921
SYLVAN	1,965	63,641	12,745	189,395		7,681	273,462	3,417	7,949	172,706			184,072	3,891	620	462,045	72,574	534,619
THUNDER LAKE	262	14,676	14,360	30,234		2,500	61,770									61,770		61,770
TORREY	122	2,339	1,780	2,725			6,844									6,844		6,844
TRELIPE	174	9,866	4,030	22,550		6,175	42,621									42,621	13,069	55,690
TURTLE LAKE	699	20,958	14,105	38,188		13,351	86,602	426		5,020		1,291	6,737			93,339		93,339
WABEDO	375	22,992	15,110	53,969		6,098	98,169	2,523					2,523			100,692	19,162	119,854
WALDEN	405	10,839	6,348	22,052			39,239			2,410			2,410			41,649		41,649
WILKINSON	270	10,074	4,779	10,337			25,190			8,813			8,813			34,003		34,003
WILSON	551	19,548	7,735	22,281			49,564	1,371		13,715			15,086			64,650	5,000	69,650
WOODROW	667	26,668	31,434	87,612			145,714									145,714		145,714
County Total	19,770	755,016	386,146	1,615,160		173,889	2,930,211	53,325	174,371	616,205		1,291	845,192	87,389	25,587	3,888,379	257,146	4,145,525

				Cur	rent Expe	nditures				С	apital Out	lay							Tetal
	Name of Town	Pop.	General Government	Fire	Road and Bridge	Water and Sewer	All Other*	Total Current Expenditures	General Government	Fire	Road and Bridge	Water and Sewer	All Other*	Total Capital Outlay	Principal Payments	Interest Payments	Total Expenditures	Transfers Out	Total Expenditures and Transfers
CHII	PPEWA										. <u>.</u>								
	BIG BEND	257	13,157	2,610	52,122			67,889									67,889		67,889
	CRATE	247	9,728	9,062	57,212		1,273	77,275			15,039			15,039			92,314		92,314
	GRACE	134	10,485	3,722	64,846		971	80,024									80,024		80,024
	GRANITE FALLS	222	12,869	3,827	57,162			73,858			8,082			8,082			81,940		81,940
	HAVELOCK	189	18,796	4,678	55,853		560	79,887			7,976			7,976			87,863		87,863
	KRAGERO	164	9,816	5,358	39,129		5,670	59,973			31,832			31,832			91,805		91,805
	LEENTHROP	396	10,334	4,064	60,553		3,136	78,087									78,087		78,087
	LONE TREE	256	11,939	7,013	62,125			81,077		14,317				14,317			95,394		95,394
	LOURISTON	211	13,159	4,190	50,380		4,893	72,622									72,622		72,622
	MANDT	175	12,128	2,951	90,150		1,000	106,229									106,229		106,229
	RHEIDERLAND	328	9,772	8,301	48,089			66,162			22,635			22,635			88,797		88,797
	ROSEWOOD	303	9,142	3,186	64,002			76,330			2,848			2,848			79,178		79,178
	SPARTA	814	24,562	12,008	100,521		11,794	148,885							2,544	474	151,903	151,889	303,792
	STONEHAM	260	8,676	6,205	31,038		227	46,146									46,146		46,146
83	TUNSBERG	183	16,591	3,041	60,898			80,530									80,530		80,530
	WOODS	242	11,512	11,253	66,017			88,782									88,782		88,782
	County Total	4,381	202,666	91,469	960,097		29,524	1,283,756		14,317	88,412			102,729	2,544	474	1,389,503	151,889	1,541,392
CHI	SAGO																		
	AMADOR	744	33,118	69,365	71,585		10,245	184,313			12,200			12,200			196,513		196,513
	CHISAGO LAKE	3,276	48,114	77,482	275,558			401,154			25,260			25,260	110,000	4,056	540,470	15,325	555,795
	FISH LAKE	1,723	26,119	12,127	175,031			213,277									213,277		213,277
	FRANCONIA	1,128	85,929	39,607	43,519		4,396	173,451	1,625		10,251			11,876	18,300	2,074	205,701		205,701
	LENT	1,992	80,548	87,583	205,580		31,862	405,573	5,362	232,198	141,072			378,632	210,000	2,366	996,571		996,571
	NESSEL	1,765	38,013	41,658	143,967			223,638			23,828			23,828	35,000		282,466		282,466
	RUSHSEBA	769	26,351	11,088	85,229			122,668									122,668		122,668
	SHAFER	646	17,634	22,973	69,049		3,608	113,264	129,638		19,742			149,380	20,474	13,936	297,054		297,054
	SUNRISE	1,594	75,826	31,446	113,216		27,423	247,911	217				5,152	5,369			253,280		253,280
	WYOMING	4,379	79,762	117,563	386,969		165,401	749,695	6,943		394,057		40,134	441,134	56,083	12,493	1,259,405		1,259,405
	County Total	18,016	511,414	510,892	1,569,703		242,935	2,834,944	143,785	232,198	626,410		45,286	1,047,679	449,857	34,925	4,367,405	15,325	4,382,730
CLA	Y																		
	ALLIANCE	246	8,442	3,444	19,626		4,048	35,560									35,560		35,560
	BARNESVILLE	149	11,647	2,654	29,973			44,274			6,016			6,016			50,290	164,345	214,635
	CROMWELL	323	12,263	2,756	39,211		2,836	57,066									57,066		57,066
	EGLON	440	14,237	2,756	24,748														52,247

				Cur	rent Expe	nditures				C	apital Out	lay							
	Name of Town	Pop.	General Government	Fire	Road and Bridge	Water and Sewer	All Other*	Total Current Expenditures	General Government	Fire	Road and Bridge	Water and Sewer	All Other*	Total Capital Outlay	Principal Payments	Interest Payments	Total Expenditures	Transfers Out	Total Expenditures and Transfers
	ELKTON	283	13,080	3,873	15,919		626	33,498			7,340			7,340			40,838		40,838
	ELMWOOD	371	5,390	11,002	23,938		4,050	44,380									44,380		44,380
	FELTON	108	5,208	3,000	25,430			33,638									33,638		33,638
	FLOWING	97	8,893	3,000	16,608		178	28,679									28,679		28,679
	GEORGETOWN	188	5,821	3,000	30,921		5,592	45,334			2,663			2,663			47,997		47,997
	GLYNDON	281	9,747	4,670	14,855		2,078	31,350			2,800			2,800			34,150		34,150
	GOOSE PRAIRIE	199	9,035	3,431	31,787		6,225	50,478									50,478		50,478
	HAGEN	153	11,665	2,664	19,963		1,064	35,356									35,356		35,356
	HAWLEY	459	7,951	2,756	32,908		2,561	46,176			1,415			1,415			47,591		47,591
	HIGHLAND GROVE	304	11,348	4,015	40,942		7,098	63,403		300				300			63,703		63,703
	HOLY CROSS [1]	129																	
	HUMBOLDT	239	18,656	3,276	13,987			35,919			13,389			13,389			49,308	590	49,898
	KEENE	128	6,086	2,514	16,150		4,791	29,541									29,541		29,541
	KRAGNES	319	2,372	5,171	27,649		9,427	44,619			5,470			5,470			50,089		50,089
	KURTZ	288	10,982	7,205	30,485		3,915	52,587			4,502			4,502			57,089		57,089
84	MOLAND	340	5,309	4,670	16,579		3,986	30,544			21,933			21,933			52,477		52,477
	MOORHEAD	442	8,526	11,029	16,654		6,041	42,250									42,250		42,250
	MORKEN	203	12,770	4,206	35,439			52,415									52,415		52,415
	OAKPORT	1,689	43,125	24,199	59,030			126,354					144,685	144,685	170,000	197,995	639,034		639,034
	PARKE	450	12,128	4,283	34,839		6,945	58,195					4,384	4,384			62,579		62,579
	RIVERTON	462	13,159	4,670	19,283		885	37,997									37,997		37,997
	SKREE	166	9,649	2,637	25,112		1,281	38,679			17,595			17,595			56,274		56,274
	SPRING PRAIRIE	364	4,100	4,086	25,173		5,710	39,069									39,069		39,069
	TANSEM	222	18,468	1,145	24,809			44,422									44,422		44,422
	ULEN	163	5,953	2,814	59,527		3,694	71,988							5,384	64	77,436		77,436
	VIDING	124	48,269	3,500	13,871			65,640									65,640		65,640
	County Total	9,329	354,279	138,426	785,416		88,431	1,366,552		300	88,229		149,069	237,598	175,384	198,059	1,977,593	164,935	2,142,528
CLEA	ARWATER																		
	BEAR CREEK	107	5,289	3,778	6,876		1,129	17,072			10,852			10,852			27,924		27,924
	CLOVER	116	2,116	838	5,857		64	8,875	3,291					3,291			12,166		12,166
	COPLEY	859	6,152	12,068	9,001			27,221	19,900		26,510			46,410			73,631		73,631
	DUDLEY	365	6,672	3,521	15,112			25,305									25,305		25,305
	EDDY	322	5,806	2,381	30,041		159	38,387									38,387		38,387
	FALK	261	6,254	4,606	10,383		1,877	23,120			9,425			9,425			32,545		32,545
	GREENWOOD	96	4,912	1,532	9,582			16,026			7,302			7,302					23,328
	HANGAARD	8	2,668	1,313	1,500		1,099	6,580									6,580		6,580
	HOLST	316	8,999	3,223	27,674		1,057	40,953									40,953		40,953

Name of ITASCA LA PRA LEON MINER'		Pop.																	T.4.1
LA PRA LEON	٨	r op.	General Government	Fire	Road and Bridge	Water and Sewer	All Other*	Total Current Expenditures	General Government	Fire	Road and Bridge	Water and Sewer	All Other*	Total Capital Outlay	Principal Payments	Interest Payments	Total Expenditures	Transfers Out	Total Expenditures and Transfers
LEON	A	136	3,231	7,000	9,415		2,031	21,677		300	13,849			14,149			35,826		35,826
	AIRIE	371	5,569	2,857	2,742		2,400	13,568									13,568		13,568
MINER		345	17,044	17,238	52,688			86,970									86,970		86,970
	RVA	283	7,719	4,329	5,456		234	17,738									17,738		17,738
MOOSE	E CREEK	227	3,108	4,238	17,485		755	25,586									25,586		25,586
NORA		408	8,213	7,323	37,754		1,015	54,305									54,305		54,305
PINE LA	LAKE	324	14,610	8,460	29,500		604	53,174									53,174		53,174
POPPLI	LE	564	5,484	7,968	24,874		4,694	43,020									43,020		43,020
RICE		134	6,047	2,902	5,634		117	14,700			219			219			14,919		14,919
SHEVL	LIN	434	11,134	7,800	30,284			49,218									49,218		49,218
SINCLA	AIR	175	10,031	2,348	10,622		925	23,926			37,860			37,860			61,786		61,786
WINSO	OR	146	10,279	4,070	17,308			31,657			2,719			2,719			34,376		34,376
Coun	nty Total	5,997	151,337	109,793	359,788		18,160	639,078	23,191	300	108,736			132,227			771,305		771,305
° cook																			
LUTSEN	EN	360	34,156	40,652				74,808									74,808		74,808
SCHRO	DEDER	187	44,014	14,065	5,979		15,590	79,648			83,402			83,402			163,050	74,617	237,667
TOFTE	3	226	15,573	12,511	900		997	29,981		82,239				82,239	10,000		122,220		122,220
Coun	nty Total	773	93,743	67,228	6,879		16,587	184,437		82,239	83,402			165,641	10,000		360,078	74,617	434,695
COTTONWOO	DD																		
AMBOY		172	10,985	3,550	26,522		888	41,945	21,057					21,057	17,395		80,397		80,397
AMO		140	11,212	4,035	18,302		16,453	50,002							10,000		60,002		60,002
ANN [1]	11	191																	
CARSO		311	9,513	4,590	38,097		4,975	57,175			17,462			17,462			74,637		74,637
DALE [154																	
DELTO		146	5,270	3,050	42,469		1,651	52,440									52,440		52,440
	ANTOWN	224	8,817	3,625	27,222		1,490	41,154		847	4,260			5,107		7,250	53,511		53,511
GREAT		326	16,285	4,800	46,353		4,554	71,992			10,000			10,000			81,992	20,000	101,992
HIGHW		169	18,948	4,140	23,528		1,440	48,056									48,056		48,056
LAKES		255	5,603	4,140	23,528		3,852	43,030									43,030		43,030
MIDWA		255 297	8,983	3,675	32,335		1,340	45,089			8,173			8,173			43,089 54,506		43,089 54,506
	A I JTAIN LAKE	442	8,983 14,708	3,780	52,335		2,744	40,333 73,957			24,260			24,260			98,217		98,217
ROSEH		189	8,409	3,730	52,725		2,744	67,437			24,200			24,200					98,217 67,437
																	67,437 29,696		
SELMA		204	14,862	3,175	10,939		720 8 724	29,696									29,696		29,696
SOUTH	HBROOK	112 161	4,107 12,665	4,725 5,085	48,399 31,218		8,724 1,209	65,955 50,177			24,506			24,506			65,955 74,683		65,955 74,683

				Cur	rent Expe	nditures				C	apital Out	lay							T (1
	Name of Town	Pop.	General Government	Fire	Road and Bridge	Water and Sewer	All Other*	Total Current Expenditures	General Government	Fire	Road and Bridge	Water and Sewer	All Other*	Total Capital Outlay	Principal Payments	Interest Payments	Total Expenditures	Transfers Out	Total Expenditures and Transfers
	STORDEN	198	14,279	3,720	31,378		1,260	50,637			23,554			23,554			74,191		74,191
	WESTBROOK	302	11,477	3,630	45,439		1,620	62,166							4,100	798	67,064		67,064
	County Total	3,993	176,123	64,180	556,144		55,764	852,211	21,057	847	112,215			134,119	31,495	8,048	1,025,873	20,000	1,045,873
CRO	W WING																		
	BAY LAKE	923	19,015	37,738	115,924		3,534	176,211	1,221		22,327		215	23,763			199,974		199,974
	CENTER	808	32,453	16,325	48,586		1,025	98,389			666			666			99,055	18,000	117,055
	CROW WING	1,212	30,783	17,329	66,536		4,804	119,452	664				676	1,340	35,000	18,184	173,976	111,615	285,591
	DAGGETT BROOK	448	17,325	3,135	88,288			108,748									108,748		108,748
	DEERWOOD	1,244	25,709	26,735	56,296		8,586	117,326			64,264			64,264			181,590		181,590
	FAIRFIELD	275	18,510	7,125	16,321			41,956			3,500			3,500	20,082	8,017	73,555		73,555
	FORT RIPLEY	600	9,118	9,309	37,210		1,241	56,878			6,518			6,518	8,448	232	72,076		72,076
	GAIL LAKE	92	4,641	3,204	6,692		766	15,303									15,303		15,303
	GARRISON	796	72,765	18,718	14,629			106,112			27,187			27,187			133,299		133,299
98	IDEAL	950	61,684	52,381	105,109		69,533	288,707	32,165	4,328	176,388			212,881			501,588	170,814	672,402
÷.	IRONDALE	1,113	49,982	23,725	249,912		2,909	326,528			20,568			20,568			347,096		347,096
	JENKINS	425	8,056	12,030	82,371		480	102,937									102,937		102,937
	LAKE EDWARD	1,995	27,621	39,517	12,193		1,371	80,702			218,632			218,632			299,334		299,334
	LITTLE PINE	86	11,053	2,642	7,711		1,845	23,251			3,962			3,962			27,213		27,213
	LONG LAKE	1,025	15,273	16,065	40,539			71,877	4,873		49,944			54,817	19,731	4,396	150,821		150,821
	MAPLE GROVE	665	11,915	10,707	55,780		7,045	85,447									85,447		85,447
	MISSION	733	46,413	48,982	41,398		49,560	186,353	1,341	56,187	66,272			123,800			310,153	52,746	362,899
	NOKAY LAKE	681	18,914	10,447	47,727		3,516	80,604			53,143			53,143			133,747		133,747
	OAK LAWN	1,793	20,607	31,558	71,483			123,648			54,294			54,294			177,942		177,942
	PELICAN	400	24,722	20,459	16,266		29,826	91,273			26,718			26,718	53,000	5,012	176,003	92,601	268,604
	PERRY LAKE	237	3,710	5,976	16,806		450	26,942			18,500			18,500			45,442	4,571	50,013
	PLATTE LAKE	305	7,766	3,929	8,273		100	20,068			22,981			22,981			43,049		43,049
	RABBIT LAKE	348	9,036	7,317	45,157			61,510									61,510		61,510
	ROOSEVELT	534	37,825	11,030	55,930		8,809	113,594									113,594	20,000	133,594
	ROSS LAKE	134	16,538	5,690	27,370		2,933	52,531								30,483	83,014	10,500	93,514
	SIBLEY	855	124,618	18,040	13,794		1,200	157,652	83,750					83,750	70,000	3,382	314,784	60,358	375,142
	ST. MATHIAS	490	9,093	7,272	38,928		3,667	58,960			6,686			6,686			65,646		65,646
	TIMOTHY	147	10,074	6,446	10,461		2,213	29,194	1,251					1,251			30,445		30,445
	WOLFORD	326	17,546	5,191	35,235		10,702	68,674	922		735			1,657			70,331		70,331
	County Total	19,640	762,765	479,022	1,432,925		216,115	2,890,827	126,187	60,515	843,285		891	1,030,878	206,261	69,706	4,197,672	541,205	4,738,877

				Cur	rent Expe	nditures	5			C	apital Out	lay							T-4-1
	Name of Town	Pop.	General Government	Fire	Road and Bridge	Water and Sewer	All Other*	Total Current Expenditures	General Government	Fire	Road and Bridge	Water and Sewer	All Other*	Total Capital Outlay	Principal Payments		Total Expenditures	Transfers Out	Total Expenditures and Transfers
DA	КОТА										č							<u></u>	
	CASTLE ROCK	1,495	83,794	50,443	130,130		18,687	283,054			15,172		69,785	84,957	13,447	2,553	384,011		384,011
	DOUGLAS	760	71,455	19,779	121,564			212,798									212,798		212,798
	EMPIRE	1,638	214,894	30,683	175,201	302,283	92,776	815,837	4,456		10,000	5,933		20,389			836,226	10,944	847,170
	EUREKA	1,490	59,122	42,495	318,532		4,490	424,639			35,974			35,974			460,613		460,613
	GREENVALE	684	34,241	7,850	87,105		1,808	131,004									131,004		131,004
	HAMPTON	986	44,491	17,926	65,566		5,910	133,893							30,000	1,125	165,018		165,018
	MARSHAN	1,263	39,662	100,067	132,187		4,292	276,208							2,528	1,932	280,668		280,668
	NININGER	865	84,771	62,206	51,851		696	199,524			32,324			32,324			231,848		231,848
	RANDOLPH	536	31,397	12,565	15,813			59,775									59,775		59,775
	RAVENNA	2,355	40,956	126,215	187,423		61,944	416,538	365		237,685			238,050	26,843	5,504	686,935	36,330	723,265
	SCIOTA	285	50,982	5,300	26,695		1,182	84,159									84,159		84,159
	VERMILLION	1,243	47,149	95,249	121,150		567	264,115							4,134	882	269,131		269,131
	WATERFORD	517	54,120	11,733	34,827		1,050	101,730							26,879	813	129,422		129,422
87	County Total	14,117	857,034	582,511	1,468,044	302,283	193,402	3,403,274	4,821		331,155	5,933	69,785	411,694	103,831	12,809	3,931,608	47,274	3,978,882
DO	DGE																		
50	ASHLAND	367	10,228	6,647	62,686		1,053	80,614			2,017			2,017			82,631		82,631
	CANISTEO	662	39,018		56,523			95,541	530		5,554			6,084			101,625		101,625
	CLAREMONT	468	12,636	4,564	58,635			75,835		5,480	11,778		150	17,408	20,522		113,765		113,765
	CONCORD	587	21,071	10,305	85,803		10,198	127,377			650			650			128,027		128,027
	ELLINGTON	278	19,542	4,950	71,425		2,771	98,688			80,946			80,946	9,785	628	190,047		120,027
	HAYFIELD	445	12,139	4,320	43,321		1,970	61,750									61,750		61,750
	MANTORVILLE	1,610	13,605	29,197	68,846		37,697	149,345	114,824		4,140			118,964			268,309		268,309
	MILTON	692	34,699	14,300	108,780		50	149,343			4,140						157,829		157,829
	RIPLEY	212	20,052	4,602	36,955		1,470	63,079		2,560	8,371			10,931	19,500	187	93,697		93,697
	VERNON	567	26,576	4,320	57,482		3,283	91,661		2,500				10,751	5,037	3,963	100,661		100,661
	WASIOJA	963	18,390	21,138	86,959		235	126,722			5,378			5,378	17,095	1,160	150,355		150,355
	WESTFIELD	421	53,945	3,720	54,072		1,610	113,347			6,096		9,280	15,376	7,660		136,383		136,383
	County Total	7,272	281,901	108,063	791,487		60,337	1,241,788	115,354	8,040	124,930		9,430	257,754	79,599	5,938	1,585,079		1,585,079
DO																			
00	UGLAS	1.500	02.240	72 515	252 (14		1(7.0(2	505 400	2.652		70.000			00 (22			((0.000	50 000	710 072
	ALEXANDRIA	4,760	93,248	72,515	252,614		167,062	585,439	3,653		79,980			83,633			669,072	50,000	719,072
	BELLE RIVER	350	14,695	9,074	38,920		6,357	69,046			11,098			11,098			80,144	10,000	90,144
	BRANDON	641	21,646	14,500	16,795		20,833	73,774			43,266	4,122		47,388	25,000	125	,		146,287
	CARLOS	1,912	31,641	37,298	98,358	50,934	16,785	235,016			54,158			54,158			289,174		289,174
	EVANSVILLE	244	9,720	7,255	21,166			38,141			21,425			21,425			59,566		59,566

				Cur	rent Expe	nditures	5		_	С	apital Ou	tlay							Total
	Name of Town	Pop.	General Government	Fire	Road and Bridge	Water and Sewer	All Other*	Total Current Expenditures	General Government	Fire	Road and Bridge	Water and Sewer	All Other*	Total Capital Outlay	Principal Payments		Total Expenditures	Transfers Out	Expenditures
	HOLMES CITY	737	23,545	14,296	65,407			103,248			51,395			51,395			154,643		154,643
	HUDSON	686	22,502	28,191	60,909	1,981		113,583			2,150			2,150			115,733		115,733
	IDA	1,057	168,204	27,260	87,686		2,420	285,570	191			6,522,972		6,523,163	25,970		6,834,703	780,527	7,615,230
	LA GRAND	4,056	76,744	59,593	268,161		192,287	596,785	1,486		4,772			6,258	10,692		613,735		613,735
	LAKE MARY	997	42,551	20,260	45,025			107,836			64,806	107,447		172,253	340,521	30,876	651,486		651,486
	LEAF VALLEY	484	26,981	31,092	67,782		1,023	126,878			43,738			43,738			170,616		170,616
	LUND	355	14,998	7,899	34,433			57,330			12,557			12,557			69,887		69,887
	MILLERVILLE	350	12,157	7,650	60,724		2,982	83,513			4,721			4,721			88,234		88,234
	MILTONA	814	26,813	24,933	88,927		374	141,047									141,047		141,047
	MOE	683	39,626	16,500	67,466		5,295	128,887			42,500			42,500		605	171,992		171,992
	ORANGE	324	10,139	5,900	12,100		18,778	46,917									46,917		46,917
	OSAKIS	584	23,623	11,952	70,800		224	106,599			41,533			41,533			148,132		148,132
	SOLEM	239	4,954	5,164	27,508		2,290	39,916									39,916		39,916
	SPRUCE HILL	395	10,921	5,241	40,750		1,122	58,034			600			600		881	59,515		59,515
	URNESS	266	13,964	6,227	43,373		18	63,582	6,663		61,690			68,353			131,935	60,739	192,674
88	County Total	19,934	688,672	412,800	1,468,904	52,915	437,850	3,061,141	11,993		540,389	6,634,541		7,186,923	402,183	32,487	10,682,734	901,266	11,584,000
FAR	IBAULT																		
	BARBER	278	4,389	7,674	65,568		7,793	85,424									85,424		85,424
	BLUE EARTH CITY	454	9,598	2,044	102,058		2,336	116,036		5,834	28,821			34,655			150,691		150,691
	BRUSH CREEK	241	8,469	3,897	59,004			71,370									71,370		71,370
	CLARK	459	14,070	4,320	62,803		1,857	83,050									83,050		83,050
	DELAVAN	275	14,721	3,684	79,971		977	99,353			2,430			2,430			101,783		101,783
	DUNBAR	312	7,686	4,320	119,342		25,471	156,819			3,445			3,445			160,264		160,264
	ELMORE	203	7,068	6,650	59,871		830	74,419			814			814			75,233		75,233
	EMERALD	228	11,381	1,260	51,638		1,719	65,998			16,826			16,826			82,824		82,824
	FOSTER	314	8,714	6,035	69,536		1,250	85,535									85,535		85,535
	JO DAVIESS	281	13,073	10,922	73,622			97,617									97,617		97,617
	KIESTER	320	7,065	8,600	57,370		1,500	74,535									74,535		74,535
	LURA	217	9,569	6,281	53,529			69,379			10,299			10,299			79,678		79,678
	MINNESOTA LAKE	237	9,786	3,487	57,078		2,560	72,911									72,911		72,911
	PILOT GROVE	182	7,319	12,093	58,482			77,894			4,629			4,629			82,523		82,523
	PRESCOTT	222	8,011	4,029	57,452		27,169	96,661		3,033				3,033			99,694		99,694
	ROME	172	7,697	8,418	47,843		4,008	67,966									67,966		67,966
	SEELY	210	10,694	3,000	64,067			77,761									77,761		77,761
	VERONA	391	9,708	6,251	80,258		735	96,952									96,952		96,952
	WALNUT LAKE	251	7,101	4,867	68,781			80,749		1,433				1,433	7,000	29			89,211
	WILLIOT LAKE	201	/,101	4,007	00,701			00,749		1,455				1,455	7,000	29	07,211		07,211

88

				Cur	rent Expe	enditures				C	apital Out	lay							T ()
	Name of Town	Pop.	General Government	Fire	Road and Bridge	Water and Sewer	All Other*	Total Current Expenditures	General Government	Fire	Road and Bridge	Water and Sewer	All Other*	Total Capital Outlay	Principal Payments	Interest Payments	Total Expenditures	Transfers Out	Total Expenditures and Transfers
	WINNEBAGO	221	5,096	4,140	65,843		2,901	77,980			1,289			1,289			79,269		79,269
	County Total	5,468	181,215	111,972	1,354,116		81,106	1,728,409		10,300	68,553			78,853	7,000	29	1,814,291		1,814,291
FIL	LMORE																		
	AMHERST	405	16,155	8,574	47,935		2,857	75,521			7,585			7,585	14,757	2,605	100,468		100,468
	ARENDAHL	333	15,513	4,871	53,516		2,129	76,029			3,593			3,593	31,413		111,035		111,035
	BEAVER	243	17,428	3,755	104,464		1,062	126,709									126,709		126,709
	BLOOMFIELD	414	5,572	3,270	80,932		11,148	100,922		12,183	1,970			14,153			115,075		115,075
	BRISTOL	499	44,499	18,282	54,707		4,106	121,594			4,778			4,778			126,372	45,000	171,372
	CANTON	684	2,196	4,906	33,171		1,803	42,076									42,076		42,076
	CARIMONA	272	15,536	8,104	79,746		3,423	106,809			18,009			18,009			124,818	122,400	247,218
	CARROLTON	321	17,778	6,425	75,813		2,874	102,890			62,936			62,936			165,826		165,826
	CHATFIELD	489	6,035	3,840	84,662		7,540	102,077									102,077		102,077
	FILLMORE	485	30,834	5,700	49,358		7,953	93,845			1,306			1,306			95,151		95,151
68	FORESTVILLE	386	12,296	11,002	18,775		1,075	43,148			54,229			54,229			97,377		97,377
•	FOUNTAIN	316	10,527	7,426	81,034		1,977	100,964			4,398			4,398	9,100	216	114,678		114,678
	HARMONY	396	10,528	9,682	71,922		945	93,077	225		8,025			8,250			101,327		101,327
	HOLT	307	21,697	3,404	71,993		1,848	98,942			15,765			15,765			114,707		114,707
	JORDAN	412	7,787	4,185	66,965		2,620	81,557			15,617			15,617			97,174		97,174
	NEWBURG	444	41,697		60,262			101,959			3,897			3,897	10,229		116,085		116,085
	NORWAY	335	11,336	5,363	66,902		2,485	86,086									86,086		86,086
	PILOT MOUND	364	20,016	4,876	41,879		3,034	69,805			2,891			2,891	10,901	3,902	87,499		87,499
	PREBLE	272	12,139	2,146	122,547		911	137,743							15,017	5,079	157,839		157,839
	PRESTON	374	14,749	8,103	28,073		2,618	53,543									53,543		53,543
	SPRING VALLEY	590	17,912	9,093	74,348		4,088	105,441		28,801	50,058			78,859			184,300		184,300
	SUMNER	436	19,355	7,423	115,767		1,890	144,435		11,108	15,673			26,781			171,216		171,216
	YORK	409	16,294	3,376	80,150		1,564	101,384			30,486			30,486	26,423		158,293	1,495	159,788
	County Total	9,186	387,879	143,806	1,564,921		69,950	2,166,556	225	52,092	301,216			353,533	117,840	11,802	2,649,731	168,895	2,818,626
FRE	EBORN																		
	ALBERT LEA	808	20,671	15,239	53,490		1,280	90,680	3,153	3,000	4,103			10,256			100,936	15,000	115,936
	ALDEN	338	6,276	7,559	58,137		1,523	73,495			8,151			8,151			81,646		81,646
	BANCROFT	1,065	10,309	25,456	109,406			145,171									145,171		145,171
	BATH	479	28,664	12,704	32,688		912	74,968			22,761			22,761	5,000	978	103,707		103,707
	CARLSTON	332	15,909	8,991	53,552		1,859	80,311									80,311		80,311
	FREEBORN	327	11,766	8,019	62,893		5,633	88,311	14,556					14,556	14,926		117,793		117,793
	FREEMAN	528	8,204	9,992	23,058			41,254			7,081			7,081			48,335		48,335

			Cur	rent Expe	nditures				C	apital Out	lay							T ()
Name of Town	Pop.	General Government	Fire	Road and Bridge	Water and Sewer	All Other*	Total Current Expenditures	General Government	Fire	Road and Bridge	Water and Sewer	All Other*	Total Capital Outlay	Principal Payments	Interest Payments	Total Expenditures	Transfers Out	Total Expenditure and Transfers
GENEVA	439	11,419	8,850	58,368		1,650	80,287			17,366			17,366			97,653		97,653
HARTLAND	298	14,833	8,232	44,953		725	68,743			21,461			21,461			90,204		90,204
HAYWARD	438	7,342	11,069	83,454			101,865			15,000			15,000			116,865		116,865
LONDON	334	15,113	13,256	34,573			62,942			11,168			11,168			74,110		74,110
MANCHESTER	469	108	9,882	23,081		32,180	65,251			2,540			2,540	10,000	527	78,318		78,318
MANSFIELD	289	3,683	7,486	55,511		217	66,897							17,754	9,931	94,582		94,582
MOSCOW	605	17,188	8,831	58,307		56	84,382			65,038			65,038			149,420		149,420
NEWRY	500	15,713	5,622	65,188			86,523									86,523		86,523
NUNDA	318	10,929	8,019	56,713			75,661									75,661		75,661
OAKLAND	430	21,037	10,762	95,820		133	127,752									127,752		127,752
PICKEREL LAKE	746	27,400	17,104	22,326			66,830	5,425		3,163			8,588	5,000	81	80,499		80,499
RICELAND	489	10,378	10,751	80,504		30	101,663									101,663		101,663
SHELL ROCK	430	17,520	9,162	35,845		650	63,177			428		500	928			64,105		64,105
County Total	9,662	274,462	216,986	1,107,867		46,848	1,646,163	23,134	3,000	178,260		500	204,894	52,680	11,517	1,915,254	15,000	1,930,254
DHUE																		
BELLE CREEK	437	14,196	5,819	111,237		2,015	133,267			6,183			6,183			139,450		139,450
BELVIDERE	458	8,781	5,720	77,784		1,190	93,475									93,475		93,475
CANNON FALLS	1,236	33,451	20,636	182,618		1,463	238,168			23,560		624	24,184			262,352		262,352
CHERRY GROVE	430	10,296	5,046	59,470		660	75,472	25,498		7,043			32,541	23,713		131,726		131,726
FEATHERSTONE	785	22,271	13,577	108,240		5,000	149,088			5,000			5,000	22,486	5,513	182,087		182,087
FLORENCE	1,450	32,835	24,571	142,333			199,739	180		23,629			23,809			223,548		223,548
GOODHUE	530	22,389	6,840	81,371		1,915	112,515			23,536			23,536			136,051		136,051
HAY CREEK	862	22,626	7,640	90,849		2,662	123,777			39,995			39,995			163,772		163,772
HOLDEN	457	19,520	10,956	75,623		38,926	145,025							24,000	3,541	172,566		172,566
KENYON	437	22,887	9,636	119,695		400	152,618			3,913			3,913			156,531		156,531
LEON	942	23,511	2,255	96,518			122,284			158,246			158,246			280,530	95,000	375,530
MINNEOLA	657	15,620	9,443	137,700			162,763									162,763		162,763
PINE ISLAND	628	12,294	14,508	109,161		3,085	139,048			55,016			55,016			194,064		194,064
ROSCOE	784	14,269	7,162	118,720		5,983	146,134		3,300	42,041			45,341			191,475	35,000	226,475
STANTON	1,080	31,126	18,500	62,593		8,067	120,286			18,471			18,471			138,757		138,757
VASA	872	11,990	10,887	104,410		16,391	143,678			3,896			3,896			147,574		147,574
WACOUTA	410	33,201		27,756			60,957			6,300			6,300			67,257		67,257
WANAMINGO	504	42,496	4,598	48,089			95,183									95,183		95,183
WARSAW	603	16,394	10,043	196,194		9,587	232,218			37,867		4,697	42,564			274,782		274,782
WARSAW	005					,,	202,210			51,001		1,077	.2,001					

				Cur	rent Expe	nditures	5			C	apital Out	lay							Total
	Name of Town	Pop.	General Government	Fire	Road and Bridge	Water and Sewer	All Other*	Total Current Expenditures	General Government	Fire	Road and Bridge	Water and Sewer	All Other*	Total Capital Outlay	Principal Payments	Interest Payments	Total Expenditures	Transfers Out	Expenditures
	ZUMBROTA	591	11,752	12,434	241,019		3,035	268,240									268,240		268,240
	County Total	14,850	437,432	223,472	2,245,178		114,771	3,020,853	25,678	3,300	482,882		5,321	517,181	70,199	9,054	3,617,287	130,000	3,747,287
GRA	NT																		
	DELAWARE	119	4,310	2,650	18,084		415	25,459			3,635			3,635			29,094		29,094
	ELBOW LAKE	157	9,036	2,872	14,284		247	26,439			7,064			7,064			33,503	3,000	36,503
	ELK LAKE	298	9,283	3,205	34,403		795	47,686									47,686		47,686
	ERDAHL	343	8,741	4,556	28,696		268	42,261									42,261		42,261
	GORTON	64	7,381	2,128	32,673		1,867	44,049			3,899			3,899			47,948		47,948
	LAND	244	7,549	4,069	21,663		140	33,421			6,148			6,148			39,569		39,569
	LAWRENCE	96	6,086	1,800	25,517		1,100	34,503									34,503		34,503
	LIEN	117	6,812	3,811	14,835		387	25,845									25,845		25,845
	LOGAN	115	7,594	2,226	29,620			39,440									39,440		39,440
	MACSVILLE	128	4,964	2,070	17,156		250	24,440			1,012			1,012			25,452		25,452
91	NORTH OTTAWA	69	7,363	1,650	22,320		1,300	32,633			3,152			3,152			35,785		35,785
	PELICAN LAKE	425	10,795	3,951	34,268		130	49,144			24,746			24,746			73,890		73,890
	POMME DE TERRE	165	9,947	5,709	21,274		746	37,676			6,499			6,499			44,175		44,175
	ROSEVILLE	154	4,517	2,655	22,821			29,993			27,221			27,221	6,776	84	64,074		64,074
	SANFORD	169	5,901	3,825	17,536			27,262			8,294			8,294			35,556		35,556
	STONY BROOK	164	7,528	1,600	24,937			34,065			1,287			1,287			35,352		35,352
	County Total	2,827	117,807	48,777	380,087		7,645	554,316			92,957			92,957	6,776	84	654,133	3,000	657,133
HEN	NEPIN																		
_	HASSAN	2,463	329,414	83,494	293,718		28,599	735,225			732,036		29,853	761,889	230,000	94,308	1,821,422	265,000	2,086,422
	County Total	2,463	329,414	83,494	293,718		28,599	735,225			732,036		29,853	761,889	230,000	94,308	1,821,422	265,000	2,086,422
HOU	STON																		
	BLACK HAMMER	326	8,758	6,670	81,757		4,232	101,417			12,074			12,074			113,491		113,491
	BROWNSVILLE	462	11,117	5,471	71,705		17,678	105,971			12,046			12,046			118,017		118,017
	CALEDONIA	625	14,019	10,607	111,181		10,176	145,983									145,983		145,983
	CROOKED CREEK	323	11,697	5,860	49,832		2,238	69,627									69,627	13	69,640
	НОКАН	545	20,826	4,588	75,444		13,813	114,671									114,671		114,671
	HOUSTON	438	10,174	8,705	49,049		10,182	78,110			28,980			28,980			107,090		107,090
	JEFFERSON	129	2,529	2,420	20,704		4,034	29,687									29,687		29,687
	LA CRESCENT	1,487	138,890	37,350	34,375			210,615			22,387			22,387			233,002		233,002
	MAYVILLE	427	7,862	7,237	77,775		9,471	102,345									102,345		102,345

				Cur	rent Expe	nditures				Ca	apital Out	lay							Total
	Name of Town	Pop.	General Government	Fire	Road and Bridge	Water and Sewer	All Other*	Total Current Expenditures	General Government	Fire	Road and Bridge	Water and Sewer	All Other*	Total Capital Outlay	Principal Payments	Interest Payments	Total Expenditures	Transfers Out	Expenditures
	MONEY CREEK	547	21,365	4,414	61,032		7,362	94,173	1,550		1,242			2,792	18,212	1,788	116,965		116,965
	MOUND PRAIRIE	661	9,578	7,581	45,824	5,400	3,260	71,643				52,175		52,175			123,818		123,818
	SHELDON	289	10,160	7,759	39,895		4,222	62,036									62,036		62,036
	SPRING GROVE	422	9,442	10,656	120,238		7,947	148,283			12,645			12,645			160,928	306	161,234
	UNION	385	6,211	4,307	27,295		7,539	45,352			3,593			3,593			48,945		48,945
	WILMINGTON	472	19,228	12,647	64,431		13,212	109,518			40,393			40,393			149,911		149,911
	WINNEBAGO	257	7,307	8,737	73,065		9,550	98,659									98,659		98,659
	YUCATAN	351	29,883	6,051	82,040		5,240	123,214	14,152		2,000			16,152			139,366		139,366
	County Total	8,146	339,046	151,060	1,085,642	5,400	130,156	1,711,304	15,702		135,360	52,175		203,237	18,212	1,788	1,934,541	319	1,934,860
HUE	BBARD																		
	AKELEY	481	27,026	12,244	27,949		951	68,170		4,750	13,763			18,513			86,683		86,683
	ARAGO	586	16,537	8,086	39,101		82	63,806							24,506	884	89,196		89,196
	BADOURA	101	11,429	6,601	11,817		1,233	31,080		10,822				10,822			41,902		41,902
92	CLAY	49	10,203	1,741	4,570		650	17,164			1,537			1,537			18,701		18,701
2	CLOVER	134	10,795	1,987	17,745		561	31,088									31,088		31,088
	CROW WING LAKE	266	26,389	3,910	24,062		4,354	58,715			3,673			3,673			62,388		62,388
	FARDEN	994	31,476	11,228	119,889		7,056	169,649	17,282					17,282			186,931		186,931
	FERN	209	8,980	2,613	16,483		1,314	29,390			6,751			6,751			36,141		36,141
	GUTHRIE	436	14,352	4,783	28,094		132	47,361			3,847			3,847			51,208		51,208
	HART LAKE	466	10,659	2,102	9,167		65	21,993									21,993		21,993
	HELGA	1,109	36,137	15,054	81,866			133,057	4,001		23,230			27,231			160,288		160,288
	HENDRICKSON	229	11,487	4,083	5,107		691	21,368	4,001		3,750			3,750	5,633		30,751		30,751
	HENRIETTA	1,582	47,724	10,159	143,327		19,318	220,528			5,750			5,750	5,055		220,528	1,000	221,528
	HUBBARD	786	52,637	10,776	77,215		12,917	153,545									153,545		153,545
	LAKE ALICE	87	3,745	2,472	3,760			9,977									9,977		9,977
	LAKE EMMA	900	25,014	16,892	25,916		3,940	71,762	1,235		74,686			75,921	48,105	12,589	208,377		208,377
	LAKE GEORGE	383	17,977	10,733	20,923		2,475	52,108			480			480	40,105		52,588		52,588
	LAKE HATTIE	130	6,519	1,991	5,833		1,071	15,414			6,654			6,654			22,068		22,068
	LAKEPORT	744	29,371	37,127	23,076			94,635			10,774			10,774			105,409	3,000	
	MANTRAP	454	35,150		18,363		5,061	94,635 65,876			31,309		2,962		11,033	564	105,409		108,409
				11,173			1,190							34,445					111,918
	NEVIS	875	31,793	12,460	51,032		6,288	101,573			50,267			50,267	17,888		169,728	24,288	194,016
	ROCKWOOD	469	15,255	6,992	18,310		7,221	47,778									47,778	6,099	53,877
	SCHOOLCRAFT	106	5,492	1,575	1,193		100	8,360			4,800			4,800			13,160		13,160
	STEAMBOAT RIVER	123	5,620	2,750	3,352		6,688	18,410									18,410	9,647	28,057
	STRAIGHT RIVER	662	33,504	4,686	54,816		2,475	95,481			3,733			3,733	5,390		104,604		104,604
	THORPE	37	14,408	1,271	5,255			20,934									20,934		20,934
	TODD	1,422	83,973	8,423	59,825		4,270	156,491							14,410		170,901		170,901

				Cur	rent Expe	nditures	1		_	Ca	apital Out	lay							Total
	Name of Town	Pop.	General Government	Fire	Road and Bridge	Water and Sewer	All Other*	Total Current Expenditures	General Government	Fire	Road and Bridge	Water and Sewer	All Other*	Total Capital Outlay	Principal Payments	Interest Payments I	Total Expenditures	Transfers Out	Expenditures
	WHITE OAK	359	13,947	9,118	47,020		8,263	78,348					228	228			78,576		78,576
	County Total	14,179	637,599	223,030	945,066		98,366	1,904,061	22,692	15,572	239,254		3,190	280,708	126,965	14,037	2,325,771	44,034	2,369,805
ISAN	TI																		
	ATHENS	2,322	55,183	37,851	162,625			255,659			25,418			25,418			281,077	43,636	324,713
	BRADFORD	3,472	40,441	46,240	70,769		15,820	173,270			242,382			242,382			415,652		415,652
	CAMBRIDGE	2,413	18,311	19,568	134,010		1,734	173,623			108,477			108,477			282,100		282,100
	DALBO	634	17,521	19,511	44,470		80	81,582	3,490	5,000	1,381			9,871			91,453		91,453
	ISANTI	2,364	82,750	14,388	84,405		365	181,908			57,058			57,058	1,711		240,677		240,677
	MAPLE RIDGE	737	18,456	12,418	43,144		1,067	75,085		4,500				4,500			79,585		79,585
	NORTH BRANCH	1,654	20,463	13,018	175,339			208,820			49,016			49,016			257,836		257,836
	OXFORD	799	12,739	5,156	38,852			56,747			77,405			77,405			134,152	10,000	144,152
	SPENCER BROOK	1,495	43,510	15,982	373,590		6,722	439,804			4,351			4,351			444,155		444,155
	SPRINGVALE	1,384	17,556	19,056	72,656		3,537	112,805									112,805		112,805
93	STANCHFIELD	1,120	14,117	11,730	71,548		2,425	99,820		2,274	181			2,455			102,275		102,275
	STANFORD	2,075	47,525	14,379	194,335		2,453	258,692	674		8,503			9,177			267,869	62,113	329,982
	WYANETT	1,698	23,222	28,135	116,232		2,874	170,463	2,546		52,707		424	55,677	18,486		244,626		244,626
	County Total	22,167	411,794	257,432	1,581,975		37,077	2,288,278	6,710	11,774	626,879		424	645,787	20,197		2,954,262	115,749	3,070,011
ITAS	CA.																		
IIAS	ALVWOOD	74	2 955		1,350		4 214	9,419									9,419		0.410
		898	3,855	0.224			4,214							21.927					9,419
	ARBO ARDENHURST	898 172	85,993 12,207	9,324	27,801			123,118			31,827			31,827			154,945		154,945
	BALSAM	553	12,207	2,846 39,056	6,895		13,138 11,494	35,086 72,884	1,181		 9,938		10,363	21,482			35,086 94,366	5,920	35,086 100,286
	BEARVILLE	202	20,142	11,402	5,288 3,052		4,740	39,336	2,632	3,963	9,938		426	7,021			94,300 46,357	3,920	46,357
	BIGFORK	311	15,011	3,574	16,417		4,740	35,002	2,032	5,905	300		420	300			35,302	500	35,802
	BLACKBERRY	717	30,976	15,579	56,542		31,603	134,700									134,700		134,700
	BOWSTRING	242	4,418	7,998	8,827		5,585	26,828									26,828		26,828
		242	29,739	4,044	2,270														
	CARPENTER			14,535				36,053									36,053		36,053
	DEER RIVER	691 327	15,593		9,235		330	39,693			63,275			63,275			102,968	5,200	102,968
	FEELEY		15,625	14,703	5,716		7,095	43,139									43,139	,	48,339
	GOOD HOPE	79 406	5,295	996	10,869			17,160						45 472			17,160		17,160
	GOODLAND	496	17,978	10,272	7,895		24,063	60,208			45,473			45,473			105,681		105,681
	GRAND RAPIDS	3,378	231,868	61,378	157,648		216,976	667,870	19,704		5,604		15,009	40,317			708,187	65,000	773,187
	GRATTAN	44	1,928				1,083	3,011									3,011		3,011
	GREENWAY	940	102,638	24,960	65,610		17,854	211,062			89,440			89,440			300,502		300,502
	HARRIS	3,328	82,314	51,483	41,697		155,751	331,245			212,030			212,030			543,275		543,275

				Cur	rent Expe	nditures				Ca	apital Out	lay							Total
	Name of Town	Pop.	General Government	Fire	Road and Bridge	Water and Sewer	All Other*	Total Current Expenditures	General Government	Fire	Road and Bridge	Water and Sewer	All Other*	Total Capital Outlay	Principal Payments		Total Expenditures	Transfers Out	Expenditures
	IRON RANGE	336	65,350	8,895	30,276		167,763	272,284			2,970			2,970			275,254	10,000	285,254
	KINGHURST	131	10,102	1,497	525		550	12,674									12,674		12,674
	LAKE JESSIE	335	7,945		15,074		2,720	25,739									25,739		25,739
	LAWRENCE	441	23,105	9,000	7,342		63,266	102,713									102,713		102,713
	LIBERTY	91	3,744	686	2,144		50	6,624									6,624		6,624
	LONE PINE	526	18,993	3,731	788		3,165	26,677									26,677	14,500	41,177
	MARCELL	394	221,120	14,350	35,369			270,839							7,000		277,839		277,839
	MAX	156	5,968	1,500	8,290			15,758									15,758	1,077	16,835
	MOOSE PARK	80	3,747	506	5,646		251	10,150									10,150		10,150
	MORSE	605	23,504	22,721	34,290		29,647	110,162							39,300	1,090	150,552	21,100	171,652
	NASHWAUK	731	125,409	15,804	138,930		14,720	294,863	5,227		29,430			34,657			329,520	100,622	430,142
	NORE	55	1,163	906	1,705		300	4,074									4,074		4,074
	OTENEAGEN	246	3,069	2,312	1,238			6,619									6,619		6,619
	POMROY	33	2,671	346	4,589		627	8,233									8,233		8,233
	SAGO	205	5,088	7,302	3,325		11,110	26,825		2,500				2,500			29,325	5,750	35,075
2	SAND LAKE	128	16,227	3,897	7,474			27,598									27,598		27,598
_	SPANG	262	9,947	4,839	29,358			44,144									44,144		44,144
	SPLITHAND	256	8,127	2,071	1,816			12,014									12,014		12,014
	STOKES	259	7,443		17,162		300	24,905			6,966			6,966			31,871		31,871
	THIRD RIVER	65	3,232	614	13,122		527	17,495			470			470			17,965		17,965
	TROUT LAKE	951	39,277	16,044	58,188		3,060	116,569	18,234				2,450	20,684			137,253		137,253
	WABANA	487	38,109	14,151	25,767		9,255	87,282									87,282	24,000	111,282
	WAWINA	110	15,763	2,145	22,485		17,906	58,299	222				156	378			58,677		58,677
	WILDWOOD	193	12,948	2,622	3,577			19,147									19,147		19,147
	WIRT	94	3,388		1,400		11,578	16,366									16,366		16,366
	County Total	19,830	1,368,065	408,089	896,992		830,721	3,503,867	47,200	6,463	497,723		28,404	579,790	46,300	1,090	4,131,047	253,669	4,384,716
JACK	SON																		
	ALBA	200	20,937	4,778	24,161		6,672	56,548			20,890			20,890			77,438		77,438
	BELMONT	223	8,583	5,230	40,094		1,161	55,068			7,535			7,535			62,603	31,316	93,919
	CHRISTIANIA	331	8,857	5,798	44,158		5,055	63,868			33,771			33,771			97,639		97,639
	DELAFIELD	281	10,144	5,325	43,340		3,374	62,183			136,955			136,955			199,138		199,138
	DES MOINES	273	12,030	4,575	34,429			51,034			14,714			14,714			65,748		65,748
	ENTERPRISE	204	8,443	4,650	50,164		1,050	64,307									64,307		64,307
	EWINGTON	233	9,064	4,430	26,727		3,077	43,298									43,298		43,298
	HERON LAKE	401	16,403	5,040	49,404		2,489	73,336			9,947			9,947			83,283		83,283
	HUNTER	258	12,820	8,039	37,667		1,959	60,485	4,116		2,013			6,129			66,614		66,614

94

Name of Town Pape General General General Pridg Name Pridg Name Pridg	Total Capital Outlay 472 6,630 942 22,401 1,189 892	Capital Outlay 472 6,630 942 22,401 1,189 	Principal Payments 	Interest Payments 	50,752 105,642 58,204 79,864		Total Expenditures * and Transfers 50,752 105,642 58,204
MIDDLETOWN 243 19,234 5,400 79,697 1,311 105,642 <	 6,630 942 22,401 1,189 	 6,630 942 22,401 1,189 	 		105,642 58,204 79,864		105,642
MINNEOTA 285 8,31 5,070 35,158 2,815 51,574 6,630 PETERSBURG 290 7,956 4,840 64,594 1,532 78,922 942 ROST 290 5,359 4,920 22,188 5,694 38,161 22,401 ROST 290 5,319 4,450 47,661 2,218 69,386 1,189	6,630 942 22,401 1,189 	6,630 942 22,401 1,189			58,204 79,864		
PETERSBURG 209 7,956 4,840 64,594 1,532 78,922 942 ROST 250 5,359 4,920 22,188 5,694 38,161 1,189 1,189 1,189 1,189 1,189 <	942 22,401 1,189 	942 22,401 1,189			79,864		58,204
ROST 250 5,359 4,920 22,188 5,694 38,161 22,401 ROUND LAKE 202 15,112 4,455 47,601 2,218 69386 1,189	22,401 1,189 	22,401 1,189					
ROUND LAKE 202 15,112 4,455 47,601 2,218 69,386 1,189 SIOUX VALLEY 270 9,930 4,660 23,126 8,511 45,627	1,189 	1,189			(0.5()		79,864
SIOUX VALLEY 270 9.930 4.060 23.126 8.511 45.627 <					60,562		60,562
WEIMER 172 9,017 4,480 12,617 7,470 33,584					- 70,575		70,575
WEST HERON LAKE 202 14,388 3,603 9,512 12,645 40,148 .					45,627	3,000	48,627
WISCONSIN 263 13,277 4,462 34,983 30,079 82,801 892					33,584		33,584
County Total 4,898 227,319 98,598 762,642 102,153 1,190,712 5,480 256,987 KANABEC S ARTHUR 1,905 12,970 13,208 2,320 40,581 <	892				40,148		40,148
KANABEC OC ANN LAKE 377 8,608 3,947 25,706 2,320 40,581 <td></td> <td>892</td> <td></td> <td></td> <td> 83,693</td> <td></td> <td>83,693</td>		892			83,693		83,693
Solution ANN LAKE 377 8,608 3,947 25,706 2,320 40,581 <	262,467	262,467			1,453,179	34,316	1,487,495
S ARTHUR 1,905 12,970 13,208 1,590 27,768 <td></td> <td></td> <td></td> <td></td> <td></td> <td></td> <td></td>							
BRUNSWICK 1,263 17,980 11,386 59,541 4,519 93,426					- 40,581		40,581
BRUNSWICK 1,263 17,980 11,386 59,541 4,519 93,426					27,768		27,768
FORD 177 4,657 2,534 16,123 23,314 2,060 2,060 2,060					93,426		93,426
GRASS LAKE 928 34,616 8,790 50,616 467 94,489 1,296 40,339 2,060 HILLMAN 384 7,824 4,512 26,707 1,296 40,339 2,060 KANABEC 853 15,748 5,663 22,264 43,675 5,482 5,482 5,482 5,482 5,482 5,482	10,298	10,298			70,860		70,860
HAY BROOK 218 12,501 2,117 19,494 34,112 2,060 HILLMAN 384 7,824 4,512 26,707 1,296 40,339 58,512 58,788 8,788 PO PO 90 8,152 3,483 42,649 54,284 <					- 23,314		23,314
HILLMAN 384 7,824 4,512 26,707 1,296 40,339 43,675 5,482 5,482 5,633 22,264 58,512 5,482 58,512 5,482 58,512 5,482 58,512 5,482 50,482 58,512 38,857 8,788 90 90 8,152 3,483 42,649					94,489		94,489
KANABEC 853 15,748 5,663 22,264 43,675 24,284	2,060	2,060			36,172		36,172
KNIFE LAKE 1,049 19,210 12,591 26,711 58,512 5,482 KROSCHEL 218 16,486 3,038 15,526 3,807 38,857 8,788 PEACE 963 19,135 10,189 72,981 102,305 102,305					40,339		40,339
KROSCHEL 218 16,486 3,038 15,526 3,807 38,857 8,788 PEACE 963 19,135 10,189 72,981 102,305 8,788 POMROY 390 8,152 3,483 42,649 54,284 2,499 SOUTHFORK 662 15,839 5,731 53,086 74,656 2,499 </td <td></td> <td></td> <td></td> <td></td> <td> 43,675</td> <td></td> <td>43,675</td>					43,675		43,675
PEACE 963 19,135 10,189 72,981 102,305 102,305 102,305 2,499 S4,284 2,499 S0UTHFORK 662 15,839 5,731 53,086 74,656 102,305 2,499 74,656	5,482	5,482			63,994		63,994
POMROY 390 8,152 3,483 42,649 54,284 2,499 SOUTHFORK 662 15,839 5,731 53,086 74,656 <t< td=""><td>8,788</td><td>8,788</td><td></td><td></td><td> 47,645</td><td></td><td>47,645</td></t<>	8,788	8,788			47,645		47,645
SOUTHFORK 662 15,839 5,731 53,086 74,656					102,305		102,305
WHITED 808 14,362 7,525 28,992 351 51,230	2,499	2,499			56,783		56,783
					74,656		74,656
County Total 11,126 223,160 92,391 504,309 18,250 838,110 2,411 26,716					- 51,230		51,230
	29,127	29,127			867,237		867,237
KANDIYOHI							
ARCTANDER 401 12,868 5,410 39,735 58,013 1,258	1,258	1,258			- 59,271		59,271
BURBANK [1] 510							
COLFAX 557 14,839 8,026 35,877 58,742			22,400	1,19	2 82,334		82,334
DOVRE 1,968 29,376 50,309 54,809 2,056 136,550 125,725	125,725	125,725			262,275	51,772	314,047
EAST LAKE LILLIAN 225 5,661 5,519 35,207 336 46,723					46,723		46,723
EDWARDS 304 9,001 6,628 56,735 1,582 73,946 21,288		21,288			95,234		95,234

				Cur	rent Expe	nditures				C	apital Out	lay							
	Name of Town	Pop.	General Government	Fire	Road and Bridge	Water and Sewer	All Other*	Total Current Expenditures	General Government	Fire	Road and Bridge	Water and Sewer	All Other*	Total Capital Outlay	Principal Payments	Interest Payments	Total Expenditures	Transfers Out	Total Expenditures and Transfers
	FAHLUN	412	11,338	9,224	25,587		1,460	47,609			5,000			5,000			52,609		52,609
	GENNESSEE	458	11,228	11,549	39,179		3,774	65,730									65,730		65,730
	GREEN LAKE	1,473	21,697	40,373	75,558		7,264	144,892			110,488			110,488			255,380		255,380
	HARRISON	665	17,899	14,233	32,566			64,698			17,071			17,071			81,769		81,769
	HOLLAND	369	18,997	18,560	51,078		6,553	95,188		9,159				9,159	2,242	10,320	116,909		116,909
	IRVING	787	14,428	19,227	57,436		8,010	99,101			17,577			17,577			116,678		116,678
	KANDIYOHI	600	9,650	27,131	62,612		312	99,705									99,705		99,705
	LAKE ANDREW	1,051	29,371	13,735	135,479			178,585		1,078	18,173			19,251			197,836		197,836
	LAKE ELIZABETH	277	6,725	4,858	54,182		400	66,165									66,165		66,165
	LAKE LILLIAN	221	8,498	4,391	34,136		2,507	49,532									49,532		49,532
	MAMRE	384	11,763	8,408	51,642			71,813									71,813		71,813
	NEW LONDON	3,057	84,442	35,771	60,538		11,726	192,477			165,217			165,217			357,694		357,694
	NORWAY LAKE	284	9,910	1,773	32,265		3,481	47,429	291	760			160	1,211			48,640		48,640
	ROSELAND	477	11,237	4,942	52,218		2,767	71,164			11,362			11,362			82,526		82,526
	ROSEVILLE	570	20,660	10,132	52,319		5,031	88,142									88,142		88,142
96	ST. JOHNS	386	12,567	9,193	46,574			68,334		10,321				10,321			78,655		78,655
0,	WHITEFIELD [1]	571																	
	WILLMAR	661	14,133	28,029	69,992			112,154							28,000	767	140,921		140,921
	County Total	16,668	386,288	337,421	1,155,724		57,259	1,936,692	291	42,606	471,871		160	514,928	52,642	12,279	2,516,541	51,772	2,568,313
KIT	TSON																		
i.i.i	ARVESON	100	4,697	762	13,270		1,920	20,649									20,649		20,649
	CANNON	22	3,248	231	5,365		75	8,919									8,919		8,919
	CARIBOU	48	689	428	10,741		957	12,815									12,815		12,815
	CLOW	37	3,355	3,300	27,909		3,434	37,998									37,998		37,998
	DAVIS	48	3,970	2,900	63,854		5,454	70,724									70,724		70,724
	DEERWOOD	186	5,887	2,500	28,273		2,152	38,883									38,883		38,883
	GRANVILLE	104	5,986	1,000	44,120		2,132 9,496	60,602			1,010			1,010			61,612		61,612
	HALLOCK	104	2,620	2,235	25,813		4,394	35,062			1,010			1,010			35,062		35,062
	HAMPDEN	51	3,911	2,235	52,198		500	58,826			3,830			3,830			62,656		62,656
	HAZELTON	99	4,925	1,298	22,737		328	29,288			5,850			5,850			29,288		29,288
	HILL						528 10,007												
	JUPITER	18 136	6,059 4,449	2,075 2,517	11,805 26,286		354	29,946 33,606			5,408			5,408			35,354 33,606		35,354 33,606
		136						33,606											33,606
	NORTH RED RIVER [1]	3 94	 7,649	 844	30,968		2.025												
	NORWAY	94 61	,		,		3,035	42,496						5.017			42,496		42,496
	PELAN	48	5,973	750	16,097		234	23,054			5,917			5,917			28,971		28,971
	PERCY DODDLETON		3,367	465	7,369		438	11,639							5,000	511	17,150		17,150
	POPPLETON	123	5,146	557	33,296		2,176	41,175									41,175		41,175

96

				Cur	rent Expe	nditures				C	apital Out	lay							T. ()
	Name of Town	Pop.	General Government	Fire	Road and Bridge	Water and Sewer	All Other*	Total Current Expenditures	General Government	Fire	Road and Bridge	Water and Sewer	All Other*	Total Capital Outlay	Principal Payments	Interest Payments	Total Expenditures	Transfers Out	Total Expenditures and Transfers
	RICHARDVILLE	110	5,794	813	32,706		600	39,913									39,913		39,913
	SKANE	65	5,489	3,200	39,547		500	48,736			47,219			47,219			95,955		95,955
	SOUTH RED RIVER	23	2,650	1,595	20,190		4,923	29,358									29,358		29,358
	SPRING BROOK	74	10,429	3,464	20,773		833	35,499			38,895			38,895			74,394		74,394
	ST. JOSEPH	57	3,376	442	19,966		2,029	25,813									25,813		25,813
	ST. VINCENT	74	11,930	1,500	52,915		1,500	67,845					694	694			68,539		68,539
	SVEA	60	3,060	2,350	25,880		1,000	32,290									32,290		32,290
	TEGNER	67	3,933	3,200	32,621			39,754							6,000	110	45,864		45,864
	TEIEN	85	6,055	1,000	32,352		1,000	40,407			10,046			10,046			50,453		50,453
	THOMPSON	178	5,383	2,945	60,383		500	69,211			25,603			25,603			94,814		94,814
	County Total	2,079	130,030	44,659	757,434		52,385	984,508			137,928		694	138,622	11,000	621	1,134,751		1,134,751
LAC	C QUI PARLE																		
	AGASSIZ	104	6,347	1,528	27,123		296	35,294									35,294		35,294
97	ARENA	153	18,911	2,580	28,137			49,628			2,210			2,210			51,838		51,838
-	AUGUSTA	119	2,794	1,650	50,265		2,323	57,032			8,749			8,749	12,000	272	78,053		78,053
	BAXTER	209	14,113	2,148	57,807		31,730	105,798		1,290				1,290			107,088		107,088
	CAMP RELEASE	293	9,399	4,100	40,329		1,162	54,990			9,480			9,480			64,470		64,470
	CERRO GORDO	256	8,837	4,286	52,994		2,319	68,436			2,669			2,669			71,105		71,105
	FREELAND	127	8,726	3,218	29,672		326	41,942									41,942		41,942
	GARFIELD	187	1,710	2,026	66,778			70,514			15,000			15,000			85,514		85,514
	HAMLIN	185	11,913	3,437	42,040		525	57,915									57,915		57,915
	HANTHO	154	3,603	3,363	27,858		3,956	38,780			5,996			5,996			44,776		44,776
	LAC QUI PARLE	183	9,809	4,128	36,163		2,359	52,459									52,459		52,459
	LAKE SHORE	239	16,856	3,082	62,117		1,846	83,901									83,901		83,901
	MADISON	251	13,548	2,800	59,629			75,977									75,977		75,977
	MANFRED	111	11,288	1,100	34,909		87	47,384			1,150			1,150			48,534		48,534
	MAXWELL	206	14,526	3,427	42,703		4,390	65,046			3,556			3,556			68,602		68,602
	MEHURIN	103	11,319	1,650	48,229		630	61,828			487			487	4,000	44	66,359		66,359
	PERRY	137	8,648	2,366	40,308		798	52,120									52,120	510	52,630
	PROVIDENCE	186	12,485	4,080	44,978		465	62,008			11,260			11,260			73,268	5,000	78,268
	RIVERSIDE	301	17,515	4,314	46,866		2,271	70,966							2,000	9	72,975		72,975
	TEN MILE LAKE	195	6,015	1,800	39,907		1,693	49,415		10,710	3,984			14,694			64,109		64,109
	WALTER	186	10,858	1,657	19,446		393	32,354			4,732			4,732			37,086		37,086
	YELLOW BANK	177	8,816	1,612	37,337		431	48,196			6,621			6,621			54,817		54,817
	County Total	4,062	228,036	60,352	935,595		58,000	1,281,983		12,000	75,894			87,894	18,000	325	1,388,202	5,510	1,393,712

				Cur	rent Expe	nditures				C	apital Out	lay							Total
	Name of Town	Pop.	General Government	Fire	Road and Bridge	Water and Sewer	All Other*	Total Current Expenditures	General Government	Fire	Road and Bridge	Water and Sewer	All Other*	Total Capital Outlay	Principal Payments	Interest Payments	Total Expenditures	Transfers Out	Expenditures
LAK	Æ				č.						č								
	BEAVER BAY	582	14,001	21,000	19,678		5,500	60,179	5,000					5,000			65,179	1,946	67,125
	CRYSTAL BAY	607	17,071	28,234	47,201		9,459	101,965	1,620					1,620			103,585		103,585
	FALL LAKE	584	33,671	26,716	22,324		18,085	100,796			45,953			45,953			146,749		146,749
	SILVER CREEK	1,178	38,940	17,069	121,266	24,748	13,267	215,290	1,561		50,478	339,718		391,757	98,882	11,495	717,424		717,424
	STONY RIVER	179	11,130	7,568	7,725		31,193	57,616									57,616		57,616
	County Total	3,130	114,813	100,587	218,194	24,748	77,504	535,846	8,181		96,431	339,718		444,330	98,882	11,495	1,090,553	1,946	1,092,499
LE S	SUEUR																		
	CLEVELAND	615	18,717	6,739	48,673		1,540	75,669			12,047		6,077	18,124		2,064	95,857		95,857
	CORDOVA	517	11,366	11,598	29,906		9,275	62,145	1,440	3,739	7,928			13,107			75,252		75,252
	DERRYNANE	549	10,788	12,510	37,456		4,591	65,345									65,345		65,345
	ELYSIAN	985	19,327	18,366	91,240			128,933		5,626	132,260			137,886	81,004		347,823		347,823
	KASOTA	1,487	41,772	21,453	84,550		44	147,819							6,942		154,761		154,761
86	KILKENNY	393	16,436	14,490	21,809		2,501	55,236									55,236		55,236
	LANESBURGH	2,074	41,871	29,600	44,140		24,199	139,810			173,746		1,322	175,068	116,321	7,523	438,722		438,722
	LEXINGTON	763	13,861	18,141	36,253		5,632	73,887									73,887		73,887
	MONTGOMERY	745	28,829	17,419	42,427			88,675									88,675		88,675
	OTTAWA	290	9,123	10,623	17,979		2,352	40,077	1,732					1,732			41,809	22,287	64,096
	SHARON	658	8,142	11,462	39,809		33,904	93,317			17,263			17,263			110,580		110,580
	TYRONE	564	14,103	15,776	24,188		15,614	69,681			1,130			1,130			70,811		70,811
	WASHINGTON	797	17,918	9,360	34,743			62,021		3,968	8,787			12,755	31,698		106,474		106,474
	WATERVILLE	742	21,886	9,699	39,780		2,880	74,245	10,014		19,095			29,109	19,942		123,296	20,000	143,296
	County Total	11,179	274,139	207,236	592,953		102,532	1,176,860	13,186	13,333	372,256		7,399	406,174	255,907	9,587	1,848,528	42,287	1,890,815
LING	COLN																		
	ALTA VISTA	212	9,257	3,318	25,236		263	38,074			8,459			8,459			46,533		46,533
	ASH LAKE	177	7,499	4,314	39,702		107	51,622									51,622		51,622
	DIAMOND LAKE	231	5,234	2,173	28,749		3,419	39,575	1,800		700			2,500			42,075		42,075
	DRAMMEN	141	5,105	1,448	22,332		2,150	31,035			8,901			8,901			39,936		39,936
	HANSONVILLE	122	9,223	4,427	15,422			29,072			15,576			15,576			44,648		44,648
	HENDRICKS	220	10,081	3,600	39,759			53,440									53,440		53,440
	HOPE	292	13,257	4,886	26,752			44,895			4,066			4,066			48,961		48,961
	LAKE BENTON	244	4,174	5,581	52,206		12,945	74,906			2,484			2,484	10,000	600			87,990
	LAKE STAY	143	10,645	4,119	32,158		161	47,083			11,735			11,735			58,818		58,818
	LIMESTONE	159	8,334	5,454	20,328		100	34,216			12,603			12,603			46,819		46,819
	MARBLE	195	12,193	3,858	24,954			- , •			,			,			.,		.,

				Cur	rent Expe	nditures				C	apital Out	lay							Total
	Name of Town	Pop.	General Government	Fire	Road and Bridge	Water and Sewer	All Other*	Total Current Expenditures	General Government	Fire	Road and Bridge	Water and Sewer	All Other*	Total Capital Outlay	Principal Payments	Interest Payments	Total Expenditures	Transfers Out	Expenditures and Transfers
	MARSHFIELD	231	9,571	4,383	26,848		245	41,047			20,630			20,630			61,677		61,677
	ROYAL	205	5,799	5,971	29,295		4,198	45,263			12,104			12,104			57,367		57,367
	SHAOKATAN	192	5,518	4,230	26,088		6,420	42,256			21,696		325	22,021			64,277		64,277
	VERDI	240	13,789	1,650	32,176		3,000	50,615									50,615		50,615
	County Total	3,004	129,679	59,412	442,005		33,008	664,104	1,800		118,954		325	121,079	10,000	600	795,783	2,444	798,227
LYON	N																		
	AMIRET	230	10,327	4,485	43,515		900	59,227									59,227		59,227
	CLIFTON	288	15,050	4,170	40,205		3,254	62,679			1,622			1,622			64,301		64,301
	COON CREEK	282	11,626	4,235	41,366			57,227						-,			57,227		57,227
	CUSTER	220	11,699	3,831	38,212		1,929	55,671									55,671		55,671
	EIDSVOLD	223	8,114	2,993	29,008		859	40,974									40,974		40,974
	FAIRVIEW	485	7,400	4,830	37,721		108	50,059									50,059		50,059
	GRANDVIEW	317	6,501	4,200	30,568			41,269									41,269		41,269
99	ISLAND LAKE	208	18,668	3,784	20,250			42,702									42,702		42,702
Ð	LAKE MARSHALL	517	5,321	4,421	25,125		7,982	42,849									42,849		42,849
	LUCAS	260	6,987	6,183	25,823		1,325	40,318			486			486			40,804		40,804
	LYND	471	8,197	5,040	33,529		625	47,391									47,391		47,391
	LYONS	208	3,144	3,420	29,851		2,914	39,329			621			621			39,950		39,950
	MONROE	242	13,305	4,219	28,194		5,300	51,018			44,080			44,080			95,098		95,098
	NORDLAND	251	8,677	3,240	27,459		874	40,250			14,968			14,968			55,218		55,218
	ROCK LAKE	282	22,093	5,760	24,809			52,662									52,662		52,662
	SHELBURNE	180	11,653	4,664	22,295			38,612									38,612		38,612
	SODUS	282	7,453	4,800	28,662		540	41,455									41,455		41,455
	STANLEY	254	6,180	3,648	20,222		2,520	32,570									32,570		32,570
	VALLERS	243	6,341	6,359	27,581		1,423	41,704			278			278			41,982		41,982
	WESTERHEIM	286	6,875	3,240	31,680		3,127	44,922									44,922		44,922
	County Total	5,729	195,611	87,522	606,075		33,680	922,888			62,055			62,055			984,943		984,943
MAH	NOMEN																		
	BEAULIEU	108	7,936	2,886	18,366		660	29,848			2,704			2,704			32,552		32,552
	BEJOU	98	3,968	1,778	20,410		1,739	27,895		824				824			28,719		28,719
	CHIEF	132	4,974	2,617	31,332		152	39,075									39,075		39,075
	CLOVER	123	4,383	250	7,210		1,252	13,095									13,095		13,095
	GREGORY	97	4,339	2,174	23,453			29,966									29,966		29,966
	HEIER	154	7,453	3,334	27,111		711	38,609									38,609		38,609
	ISLAND LAKE	218	16,144	5,873	32,973		19,084	74,074			4,176			4,176			78,250		78,250

				Cur	rent Expe	nditures				C	apital Out	lay							Total
	Name of Town	Pop.	General Government	Fire	Road and Bridge	Water and Sewer	All Other*	Total Current Expenditures	General Government	Fire	Road and Bridge	Water and Sewer	All Other*	Total Capital Outlay	Principal Payments	Interest Payments	Total Expenditures	Transfers Out	Expenditures
	LA GARDE	137	4,939	1,172	14,398		283	20,792									20,792		20,792
	LAKE GROVE	203	4,815	3,300	20,910		860	29,885			31,286			31,286			61,171		61,171
	MARSH CREEK	128	6,321	4,000	10,581		3,036	23,938			9,809			9,809			33,747		33,747
	OAKLAND	260	13,891	1,500	16,530		25	31,946		1,800				1,800			33,746		33,746
	PEMBINA	471	9,629	8,420	54,732		3,077	75,858									75,858		75,858
	POPPLE GROVE	154	9,018	3,300	18,990			31,308									31,308		31,308
	ROSEDALE	136	3,732	2,389	18,380		1,648	26,149			10,725			10,725			36,874		36,874
	TWIN LAKES	847	3,519	500	466			4,485									4,485		4,485
	County Total	3,266	105,061	43,493	315,842		32,527	496,923		2,624	58,700			61,324			- 558,247		558,247
MAR	SHALL																		
	AGDER	108	7,640	2,974	13,066		80	23,760	1,800		23,279			25,079			48,839		48,839
	ALMA	94	4,725	1,191	19,154		5,345	30,415									30,415		30,415
	AUGSBURG	98	13,661	1,000	56,075		1,000	71,736			6,754			6,754			78,490		78,490
10	BIG WOODS	79	13,849	4,707	3,696			22,252			49,467			49,467	7,600		79,319		79,319
00	BLOOMER	92	6,096	1,246	33,997		1,250	42,589						·					42,589
	BOXVILLE	31	3,100	475	10,674			14,249											14,249
	CEDAR	94	7,694	1,500	15,532		2,060	26,786	3,500					3,500					30,286
	СОМО	52	5,909	1,233	9,687		3,277	20,106									20,106		20,106
	COMSTOCK	135	23,535	2,367	13,115			39,017											39,017
	DONNELLY	28	3,158	1,000	46,052			50,210			20,140			20,140					70,350
	EAGLE POINT	33	8,029	1,450	25,102			34,581			·			·					34,581
	EAST PARK	19	3,831		5,787			9,618											9,618
	EAST VALLEY	45	4,769	1,058	5,925			11,752											11,752
	ECKVOLL	104	3,249	1,465	8,818		1,470	15,002											15,002
	ESPELIE	58	4,759	2,073	13,638			20,470											20,470
	EXCEL	280	9,875	4,300	37,185			51,360		30,000				30,000					81,360
	FOLDAHL	94	6,908	1,170	13,882		1,756	23,716			4,725			4,725					28,441
	FORK	14	6,922	667	29,354		1,653	38,596			2,325			2,325					40,921
	GRAND PLAIN	55	7,914	2,097	12,192		1,070	23,273			_,			-,					23,273
	HOLT	147	9,593	1,677	28,091		3,704	43,065											43,065
	HUNTLY	68	2,839	1,384	7,798		360	12,381											12,381
	LINCOLN	124	6,352	1,874	25,920		572	34,718											34,718
	LINSELL	36	2,249	825	19,117		200	22,391											22,391
	MARSH GROVE	145	8,294	1,080	21,506		3,923	34,803		2,617				2,617					37,420
	MCCREA	250	11,036	2,367	36,567		9,372	59,342		2,017				2,017					59,342
	MIDDLE RIVER	102	5,647	1,678	25,057		580	32,962			11,854			11,854			· · · · ·		44,816
	MOOSE RIVER	28	5,266	880	23,037 9,767		1,306	17,219					483	483					17,702
	WOODE KIVEK	28	5,200	660	2,707		1,500	17,219					405	485			17,702		17,702

				Cur	rent Expe	nditures				C	apital Out	lay							T (1
	Name of Town	Pop.	General Government	Fire	Road and Bridge	Water and Sewer	All Other*	Total Current Expenditures	General Government	Fire	Road and Bridge	Water and Sewer	All Other*	Total Capital Outlay	Principal Payments	Interest Payments	Total Expenditures	Transfers Out	Total Expenditures and Transfers
	MOYLAN	128	7,214	2,662	30,898		6,836	47,610			2,083			2,083			49,693		49,693
	NELSON PARK	158	9,061	2,126	24,040		1,562	36,789									36,789		36,789
	NEW FOLDEN	197	7,933	3,714	17,650		11,300	40,597									40,597		40,597
	NEW MAINE	194	7,526	4,929	34,311		11,299	58,065									58,065		58,065
	NEW SOLUM	313	10,811	4,718	22,945		12,631	51,105			2,641			2,641			53,746		53,746
	OAK PARK	165	8,251	2,614	39,518		2,820	53,203									53,203		53,203
	PARKER	57	16,989	2,453	60,662		3,000	83,104			16,182			16,182			99,286		99,286
	ROLLIS	141	4,373	2,599	16,125		4,994	28,091									28,091		28,091
	SINNOTT	52	9,750	1,000	31,730		3,668	46,148									46,148		46,148
	SPRUCE VALLEY	238	10,286	2,028	28,228		10,374	50,916			604			604			51,520		51,520
	TAMARAC	94	7,439	1,061	27,780		399	36,679									36,679		36,679
	THIEF LAKE	48	3,459	1,290	8,048		1,985	14,782									14,782		14,782
	VALLEY	164	7,032	2,940	26,667		530	37,169			6,203			6,203			43,372		43,372
	VEGA	155	8,381	2,058	50,478		800	61,717									61,717		61,717
	VELDT	56	6,567	1,756	18,326		3,758	30,407			375			375			30,782		30,782
101	VIKING	145	10,635	1,874	24,847		4,835	42,191			1,698			1,698			43,889	1,500	45,389
$\underline{)}$	WANGER	95	8,038	1,095	50,640			59,773									59,773		59,773
	WARRENTON	93	20,285	1,895	37,522		2,531	62,233									62,233	12,000	74,233
	WEST VALLEY	147	11,375	4,057	31,192		4,975	51,599			24,085			24,085			75,684		75,684
	WHITEFORD	38	3,740	823	13,246		3,567	21,376									21,376		21,376
	WRIGHT	126	10,045	1,105	21,838		1,127	34,115		310	444			754			34,869		34,869
	County Total	5,217	386,089	92,535	1,163,445		131,969	1,774,038	5,300	32,927	172,859		483	211,569	7,600		1,993,207	13,500	2,006,707
MAI	RTIN																		
	CEDAR	260	14,128	2,340	50,868			67,336			4,500			4,500			71,836		71,836
	CENTER CREEK	269	27,671	4,550	14,861		575	47,657	21,065		100,000			121,065			168,722		168,722
	EAST CHAIN	345	2,781	5,400	36,883		15,979	61,043									61,043		61,043
	ELM CREEK	209	12,002	4,680	42,638		53	59,373			9,000			9,000	1,500	17	69,890		69,890
	FAIRMONT	298	19,844	3,300	35,415		2,349	60,908			658			658			61,566		61,566
	FOX LAKE	289	9,432	3,570	42,264			55,266		4,900			8,415	13,315	13,324		81,905		81,905
	FRASER	316	10,010	6,473	29,115			45,598			3,427			3,427	60,000	2,223	111,248		111,248
	GALENA	237	12,302	1,200	46,687			60,189									60,189		60,189
	JAY	269	7,531	5,660	27,287			40,478			7,909			7,909			48,387		48,387
	LAKE BELT	237	8,077	10,000	26,389		4,239	48,705									48,705		48,705
	LAKE FREMONT	175	29,387	10,835	32,399		8,275	80,896		5,000	2,428			7,428	12,000	4,320		91,319	195,963
	MANYASKA	337	12,629	11,165	40,281			64,075							46,147	657	110,879		110,879
	NASHVILLE	234	15,954	3,060	28,917			47,931							12,000	600	60,531	2,500	63,031
	PLEASANT PRAIRIE	273	10,913	5,400	29,893			46,206									46,206		46,206

[1] Failed to report in time for this publication.

				Cur	rent Expe	nditures			_	Ca	apital Out	lay							Total
	Name of Town	Pop.	General Government	Fire	Road and Bridge	Water and Sewer	All Other*	Total Current Expenditures	General Government	Fire	Road and Bridge	Water and Sewer	All Other*	Total Capital Outlay	Principal Payments	Interest Payments	Total Expenditures	Transfers Out	Expenditures
	ROLLING GREEN	309	26,092	4,140	44,802		6	75,040			3,117			3,117			78,157		78,157
	RUTLAND	472	12,270	5,516	56,471		931	75,188	12,806					12,806			87,994		87,994
	SILVER LAKE	494	19,542	5,400	35,686			60,628							10,000	1,438	72,066		72,066
	TENHASSEN	253	9,864	10,000	38,205		2,262	60,331			18,229			18,229			78,560		78,560
	WAVERLY	245	14,034	2,025	48,752		2,546	67,357					3,247	3,247	8,976		79,580		79,580
	WESTFORD	331	14,489	1,870	11,091			27,450			21,592			21,592			49,042		49,042
	County Total	5,852	288,952	106,584	718,904		37,215	1,151,655	33,871	9,900	170,860		11,662	226,293	163,947	9,255	1,551,150	93,819	1,644,969
MCL	LEOD																		
	ACOMA	1,185	24,768	21,434	36,039			82,241			32,326			32,326	81,204		195,771		195,771
	BERGEN	881	25,965	17,630	61,175			104,770		16,737				16,737			121,507		121,507
	COLLINS	476	13,628	16,368	61,311			91,307									91,307		91,307
	GLENCOE	565	15,936	10,655	34,244		2,253	63,088		17,099				17,099			80,187		80,187
	HALE	957	20,773	13,000	40,274		5,000	79,047			38,605			38,605			117,652		117,652
	HASSAN VALLEY	832	20,975	17,737	25,182		11,655	75,549			19,372			19,372			94,921		94,921
2	HELEN	835	16,042	58,466	54,507		10,554	139,569							17,709	2,917	160,195		160,195
	HUTCHINSON	1,120	25,527	23,016	47,231		2,452	98,226									98,226		98,226
	LYNN	604	17,004	12,032	63,939			92,975			20,886			20,886			113,861		113,861
	PENN	309	13,739	9,112	27,928			50,779	745					745			51,524		51,524
	RICH VALLEY	727	137,712	10,166	79,442		3,549	230,869									230,869		230,869
	ROUND GROVE	276	10,925	8,809	37,544		7,959	65,237									65,237		65,237
	SUMTER	558	13,885	18,584	46,157			78,626									78,626		78,626
	WINSTED	987	27,543	36,926	59,405		9,434	133,308									133,308		133,308
	County Total	10,312	384,422	273,935	674,378		52,856	1,385,591	745	33,836	111,189			145,770	98,913	2,917	1,633,191		1,633,191
MEE	CKER																		
	ACTON	381	6,706	3,630	42,014		2,214	54,564		11,375				11,375			65,939		65,939
	CEDAR MILLS	499	19,284	8,480	45,312		5,394	78,470			29,686			29,686			108,156		108,156
	COLLINWOOD	1,037	38,978	14,898	84,128		2,275	140,279							78,218	8,656	227,153		227,153
	COSMOS	229	9,443	6,125	40,232		5,809	61,609									61,609		61,609
	DANIELSON	327	7,150	4,997	48,760			60,907		7,267				7,267			68,174		68,174
	DARWIN	713	13,981	16,584	171,465		268	202,298	720					720			203,018		203,018
	DASSEL	1,361	33,474	18,450	62,431			114,355			33,613			33,613	48,935	3,936	200,839		200,839
	ELLSWORTH	854	28,475	20,671	46,880		2,915	98,941			263,209			263,209	10,480	1,246	373,876		373,876
	FOREST CITY	666	65,754	11,497	129,682			206,933									206,933		206,933
	FOREST PRAIRIE	869	22,843	58,524	28,657		41,511	151,535			190,000			190,000			341,535		341,535
	GREENLEAF	726	19,430	24,959	39,153		2,725	· · · ·			· · · ·			· · · ·			,		,

				Cur	rent Expe	nditures				C	apital Out	lay							Total
	Name of Town	Pop.	General Government	Fire	Road and Bridge	Water and Sewer	All Other*	Total Current Expenditures	General Government	Fire	Road and Bridge	Water and Sewer	All Other*	Total Capital Outlay	Principal Payments	Interest Payments	Total Expenditures	Transfers Out	Expenditures
	HARVEY	445	7,441	6,846	21,374		6,058	41,719			68,709			68,709			110,428		110,428
	KINGSTON	1,266	19,231	27,730	101,807			148,768			243,425			243,425	20,096	5,386	417,675	93,037	510,712
	LITCHFIELD	808	16,754	23,269	40,168			80,191			35,746			35,746	5,200	685	121,822		121,822
	MANANNAH	610	26,572	19,218	85,623		1,561	132,974			20,511			20,511			153,485	24,086	177,571
	SWEDE GROVE	414	15,819	3,586	60,330			79,735									79,735		79,735
	UNION GROVE	625	12,772	11,076	48,119			71,967			62,963			62,963			134,930		134,930
	County Total	11,830	364,107	280,540	1,096,135		70,730	1,811,512	720	18,642	1,030,230			1,049,592	162,929	19,909	3,043,942	117,123	3,161,065
MILL	LE LACS																		
	BOGUS BROOK	1,038	12,840	14,426	35,972		30,342	93,580									93,580		93,580
	BORGHOLM	1,140	35,554	10,444	101,930			147,928									147,928		147,928
	BRADBURY	203	4,043	2,507	10,249			16,799									16,799		16,799
	DAILEY	246	5,470	6,032	5,470			16,972			18,749			18,749			35,721		35,721
	EAST SIDE	731	19,809	17,075	13,391		5,486	55,761			24,645			24,645			80,406		80,406
	GREENBUSH	1,135	44,528	24,040	61,847		4,648	135,063			34,293			34,293			169,356		169,356
	HAYLAND	490	9,154	4,707	30,050		200	44,111			·						44,111	1.083	45,194
	ISLE HARBOR	590	12,270	6,608	26,544			45,422									45,422	·	45,422
	KATHIO	1,309	31,330	4,883	54,226		4,691	95,130			47,326			47,326			142,456		142,456
	LEWIS	51	5,757	829	3,286		·	9,872			4,712			4,712			14,584		14,584
	MILACA	1,189	14,560	10,921	42,527		149,343	217,351			9,280			9,280			226,631		226,631
	MILO	1,076	12,027	7,975	66,566		3,826	90,394			15,938			15,938		973			107,305
	MUDGETT	85	1,470	923	6,718		1,064	10,175			2,682			2,682			12,857		12,857
	ONAMIA	583	4,981	5,255	24,169		5,905	40,310									40,310		40,310
	PAGE	600	17,832	6,383	45,415			69,630									69,630		69,630
	PRINCETON	1,947	96,521	22,320	50,805		26,407	196,053			150,692			150,692			346,745		346,745
	SOUTH HARBOR	885	30,279	24,007	84,974		320	139,580					15,591	15,591			155,171		155,171
	County Total	13,298	358,425	169,335	664,139		232,232	1,424,131			308,317		15,591	323,908		973	1,749,012	1,083	1,750,095
MOR	RISON																		
	AGRAM	534	6,965	4,697	26,845		1,317	39,824			49,105			49,105	27,400	411	116,740	36,821	153,561
	BELLE PRAIRIE	1,647	21,780	23,545	117,397		14,447	177,169									177,169		177,169
	BELLEVUE	1,115	23,548	25,615	48,214		12,738	110,115									110,115		110,115
	BUCKMAN	717	14,262	7,892	78,682			100,836			18,307			18,307			119,143		119,143
	BUH	572	15,452	4,088	55,772		4,044	79,356			23,615			23,615	2,000	16			104,987
	CULDRUM	505	19,180	6,415	25,643		3,504	54,742	2,950		54,926			57,876			112,618		112,618
	CUSHING	632	13,656	11,713	36,111		2,635	64,115			62,758			62,758			126,873		126,873
	DARLING	600	15,787	9,661	49,301		7,507	82,256			. ,			. ,			82,256		82,256

Numerical Name					Cur	rent Expe	nditures				C	apital Out	lay							Total
OBANIK 480 AUD 2,99 2,147 - 990 7,430 - - 7,122 - - 6,450 6,450		Name of Town	Pop.		Fire	and	and		Current		Fire	and	and		Capital	-				Expenditures
OLTAP FAURE 66 8.203 8.133 2.2016 <td></td> <td>ELMDALE</td> <td>904</td> <td>10,845</td> <td>11,520</td> <td>54,426</td> <td></td> <td>35,125</td> <td>111,916</td> <td></td> <td></td> <td>9,216</td> <td></td> <td></td> <td>9,216</td> <td></td> <td></td> <td>121,132</td> <td></td> <td>121,132</td>		ELMDALE	904	10,845	11,520	54,426		35,125	111,916			9,216			9,216			121,132		121,132
Display 164 1380 1.98 1.98 1.99 <		GRANITE	480	6,027	2,789	23,657		950	33,423			31,242			31,242			64,665		64,665
DATE AUX AUX <td></td> <td>GREEN PRAIRIE</td> <td>665</td> <td>20,920</td> <td>8,135</td> <td>26,016</td> <td></td> <td></td> <td>55,071</td> <td></td> <td></td> <td></td> <td></td> <td></td> <td></td> <td></td> <td></td> <td>55,071</td> <td></td> <td>55,071</td>		GREEN PRAIRIE	665	20,920	8,135	26,016			55,071									55,071		55,071
IDGUI 192 5.73 1.73 1.73 1.148 2.22% </td <td></td> <td>HILLMAN</td> <td>164</td> <td>4,309</td> <td>1,561</td> <td>13,951</td> <td></td> <td></td> <td>19,821</td> <td></td> <td></td> <td></td> <td></td> <td></td> <td></td> <td></td> <td></td> <td>19,821</td> <td></td> <td>19,821</td>		HILLMAN	164	4,309	1,561	13,951			19,821									19,821		19,821
Description 1.024 27.95 27.95 1.039 1.039 1.039 1.0333 1.03		LAKIN	409	12,114	4,500	40,964			57,578			40,753		4,878	45,631	381		103,590		103,590
MORNILL 69 5.845 5.03 3.80 5425 7.95 7.92 7.92 7.92 7.92 7.92 <th7.92< th=""> <th7.92< th=""> <th7.92< th=""></th7.92<></th7.92<></th7.92<>		LEIGH	192	3,778	1,792	17,238		1,468	24,276									24,276		24,276
MOTLEY 205 5.235 5.44 1.730 15.4 10.731 6.206 16.98 16.98 16.98 16.98 16.98 16.93 <t< td=""><td></td><td>LITTLE FALLS</td><td>1,624</td><td>27,945</td><td>22,726</td><td>116,525</td><td></td><td>1,108</td><td>168,304</td><td></td><td></td><td></td><td></td><td></td><td></td><td></td><td></td><td>168,304</td><td></td><td>168,304</td></t<>		LITTLE FALLS	1,624	27,945	22,726	116,525		1,108	168,304									168,304		168,304
MONTMORES 9 2.59 1.30 8.37 12,06 <t< td=""><td></td><td>MORRILL</td><td>650</td><td>8,845</td><td>5,449</td><td>36,370</td><td></td><td>3,861</td><td>54,525</td><td></td><td></td><td>7,936</td><td></td><td></td><td>7,936</td><td></td><td></td><td>62,461</td><td></td><td>62,461</td></t<>		MORRILL	650	8,845	5,449	36,370		3,861	54,525			7,936			7,936			62,461		62,461
PARER 49 7.42 8.69 9.175 1.69 7.26 9.197 9.197 9.197 <		MOTLEY	205	5,245	3,614	1,730		154	10,743			6,206			6,206			16,949		16,949
pHEZ 513 6.918 4.078 53.59 1.099 65.944 <		MOUNT MORRIS	90	2,519	1,740	8,377			12,636									12,636		12,636
PKE CREEK 932 32,420 12,402 49,33 15,10 109,459 21,429 12,429 17,593 922 14,943 149,433 PLATE 329 10,939 212 36,065 330 30,202		PARKER	469	7,942	8,680	9,175		1,629	27,426			91,197			91,197			118,623		118,623
PLATTE 329 10,393 2,512 36,965 359 50,20		PIERZ	513	6,918	4,078	53,539		1,409	65,944									65,944		65,944
P0LASKI 340 8,191 4,322 31,79 233 44,853 19,957 64,422 10,00 74,44 RALL PRAIRIN 133 9,354 5,821 3,963 346 19,444 34,237 34,237 34,237 34,237 34,237 34,237 34,237 34,237 34,237 34,238 .		PIKE CREEK	932	32,420	12,692	49,237		15,110	109,459			21,429			21,429	17,593	952	149,433		149,433
PAIL PRAIRIE 143 9,354 5,821 3,963		PLATTE	329	10,393	2,512	36,965		350	50,220									50,220		50,220
KICHARDSON 485 10.858 7.759 62.047 31.263 111927 </td <td></td> <td>PULASKI</td> <td>340</td> <td>8,191</td> <td>4,322</td> <td>31,719</td> <td></td> <td>253</td> <td>44,485</td> <td></td> <td></td> <td>19,957</td> <td></td> <td></td> <td>19,957</td> <td></td> <td></td> <td>64,442</td> <td>10,000</td> <td>74,442</td>		PULASKI	340	8,191	4,322	31,719		253	44,485			19,957			19,957			64,442	10,000	74,442
RULEADSIN 403 10,93 10,93 10,93 10,93 11,92 11,92 11,92 11,123 11,123 11,123 11,124 11,123 11,124 <t< td=""><td>10</td><td>RAIL PRAIRIE</td><td>143</td><td>9,354</td><td>5,821</td><td>3,963</td><td></td><td>346</td><td>19,484</td><td></td><td></td><td>14,813</td><td></td><td></td><td>14,813</td><td></td><td></td><td>34,297</td><td></td><td>34,297</td></t<>	10	RAIL PRAIRIE	143	9,354	5,821	3,963		346	19,484			14,813			14,813			34,297		34,297
ROSING 135 9,904 1,893 11,687 23,484 <	4	RICHARDSON	485	10,858	7,759	62,047		31,263	111,927									111,927	387	112,314
SCANDIA VALLEY 1.074 42,118 32,027 122,613 23,150 223,508 3,614 16,963 89,768 9,638 119,933 34,49 14,798 358,28 SWAN RIVER 755 9,761 12,287 53,249 755 753,372 17,328 17,328 94,295 17,328 94,295 94,295 94,295 94,295 94,295 94,295 94,295 94,295 94,295 19,961 94,961 94,961 94,961 94,961 94,963 19,492 94,961 94,961 94,961 19,426 19,426 14,961 14,961 <td< td=""><td></td><td>RIPLEY</td><td>692</td><td>15,949</td><td>5,509</td><td>52,328</td><td></td><td>599</td><td>74,385</td><td></td><td></td><td>39,839</td><td></td><td></td><td>39,839</td><td></td><td></td><td>114,224</td><td></td><td>114,224</td></td<>		RIPLEY	692	15,949	5,509	52,328		599	74,385			39,839			39,839			114,224		114,224
SWAN RIVER 755 9,761 12,287 53,249 75 75,372 17,328 14,340 14,460 17,371 13,387 76,562 14,367 76,562 14,367 74,4605 74,46		ROSING	135	9,904	1,893	11,687			23,484									23,484		23,484
SWANVILLE 544 12,395 6,499 20,291 16,130 55,315 94,295 94,295 94,295 94,295 149,610 94,733 94,733 94,295 13,872 26,968 4,658 94,733 94,733		SCANDIA VALLEY	1,074	42,118	32,627	125,613		23,150	223,508	3,614	16,963	89,768		9,638	119,983			343,491	14,798	358,289
TWO RIVERS 582 17,932 7,852 21,997 1,454 49,235 13,872 13,872 2,698 4,688 94,733 94,733 County Total 18,688 427,312 26,983 1,309,29 18,626 2,186,590 6,564 16,963 76,620 14,516 744,695 74,405 <		SWAN RIVER	755	9,761	12,287	53,249		75	75,372			17,328			17,328			92,700		92,700
County Total 18,688 427,312 269,983 1,309,029 180,626 2,186,950 6,564 16,963 706,562 14,516 74,4605 74,4605 74,405		SWANVILLE	534	12,395	6,499	20,291		16,130	55,315			94,295			94,295			149,610		149,610
ADAMS 475 20.11 7.451 7.852 12.271 17.971 17.971 140.52 14.260 17.971 17.971 17.971 144.260 144.260		TWO RIVERS	582	17,932	7,852	21,997		1,454	49,235			13,872			13,872	26,968	4,658	94,733		94,733
ADAMS 475 20,11 7,451 78,552 16,457 122,571 17,971 17,971 140,542 140,		County Total	18,688	427,312	269,983	1,309,029		180,626	2,186,950	6,564	16,963	706,562		14,516	744,605	74,342	6,037	3,011,934	62,006	3,073,940
AUSTIN 1,396 28,926 42,271 73,063 144,260	моч	WER																		
BENNINGTON 178 12,739 8,926 116,593 5,026 143,284 2,730 5 146,019 22,469 168,484 CLAYTON 178 16,571 6,640 80,477 4,299 107,987 107,987 107,987 DEXTER 289 17,177 8,178 80,530 24,789 130,674 9,578 562 140,914 414 141,224 FRANKFORD 358 14,095 5,927 89,424 2,287 111,733 33,477 10,909 27,754 72,140 113,847 113,847 113,847 113,847 113,847 113,847 113,847 113,847 113,847 113,847 113,847 113,847 113,847		ADAMS	475	20,111	7,451	78,552		16,457	122,571			17,971			17,971			140,542		140,542
CLAYTON 178 16,571 6,640 80,477 4,299 107,987 107,987 107,987 DEXTER 289 17,177 8,178 80,530 24,789 130,674 9,578 562 140,814 414 141,223 FRANKFORD 358 14,095 5,927 89,424 2,287 111,733 33,477 10,909 27,754 72,140 113,847 113,847 GRAND MEADOW 344 15,545 5,945 90,632 1,725 113,847 72,140 113,847 113,847 113,847 113,847 113,847 113,847 113,847 113,847 113,847 113,847		AUSTIN	1,396	28,926	42,271	73,063			144,260									144,260		144,260
DEXTER 289 17,177 8,178 80,530 24,789 130,674 9,578 562 140,814 414 141,22 FRANKFORD 358 14,095 5,927 89,424 2,287 111,733 33,477 10,909 27,754 72,140 183,873 183,873 183,873 183,873 113,847 72,140 183,873 183,873 183,873 113,847 72,140 113,847 113,847 113,847 113,847 113,847 113,847 113,847 13,847 13,847 13,847 13,847 13,847 </td <td></td> <td>BENNINGTON</td> <td>178</td> <td>12,739</td> <td>8,926</td> <td>116,593</td> <td></td> <td>5,026</td> <td>143,284</td> <td></td> <td></td> <td></td> <td></td> <td></td> <td></td> <td>2,730</td> <td>5</td> <td>146,019</td> <td>22,469</td> <td>168,488</td>		BENNINGTON	178	12,739	8,926	116,593		5,026	143,284							2,730	5	146,019	22,469	168,488
FRANKFORD 358 14,095 5,927 89,424 2,287 111,733 33,477 10,909 27,754 72,140 183,873 183,873 183,873 183,873 183,873 183,873 183,873 183,873 183,873 183,873 183,873 183,873 183,873 183,873 183,873 183,873 113,847 <th< td=""><td></td><td>CLAYTON</td><td>178</td><td>16,571</td><td>6,640</td><td>80,477</td><td></td><td>4,299</td><td>107,987</td><td></td><td></td><td></td><td></td><td></td><td></td><td></td><td></td><td>107,987</td><td></td><td>107,987</td></th<>		CLAYTON	178	16,571	6,640	80,477		4,299	107,987									107,987		107,987
GRAND MEADOW 344 15,545 5,945 90,632 17,25 113,847 113,847 1142,459 <th< td=""><td></td><td>DEXTER</td><td>289</td><td>17,177</td><td>8,178</td><td>80,530</td><td></td><td>24,789</td><td>130,674</td><td></td><td></td><td></td><td></td><td></td><td></td><td>9,578</td><td>562</td><td>140,814</td><td>414</td><td>141,228</td></th<>		DEXTER	289	17,177	8,178	80,530		24,789	130,674							9,578	562	140,814	414	141,228
LANSING 1,292 25,533 44,693 148,314 32,967 1,234 252,741 22,564 42,196 64,760 317,501 314,455 12,796 142,459 142,459 117,506 12,796 12,796 117		FRANKFORD	358	14,095	5,927	89,424		2,287	111,733	33,477	10,909	27,754			72,140			183,873		183,873
LE ROY 396 12,471 8,250 109,173 9,113 139,007 3,452 3,452 142,459 -		GRAND MEADOW	344	15,545	5,945	90,632		1,725	113,847									113,847		113,847
LODI 249 55,067 7,531 97,582 2,088 162,268 12,796 12,796 175,064 175,064 175,064 158,306		LANSING	1,292	25,533	44,693	148,314	32,967	1,234	252,741	22,564		42,196			64,760			317,501		317,501
LYLE 402 30,958 6,804 89,801 127,563 10,743 10,743 20,000 158,306 158,306		LE ROY	396	12,471	8,250	109,173		9,113	139,007	3,452					3,452			142,459		142,459
		LODI	249	55,067	7,531	97,582		2,088	162,268			12,796			12,796			175,064		175,064
		LYLE	402	30,958	6,804	89,801			127,563			10,743			10,743	20,000		158,306		158,306
		MARSHALL	382	13,155	6,412	92,216		3,659	115,442			22,524			22,524			137,966		137,966

[1] Failed to report in time for this publication.

				Cur	rent Expe	nditures				С	apital Out	lay							Total
	Name of Town	Pop.	General Government	Fire	Road and Bridge	Water and Sewer	All Other*	Total Current Expenditures	General Government	Fire	Road and Bridge	Water and Sewer	All Other*	Total Capital Outlay	Principal Payments	Interest Payments	Total Expenditures	Transfers Out	Expenditure
	NEVADA	353	18,494	4,684	120,027		249	143,454			7,361			7,361	12,658	2,676	166,149		166,149
	PLEASANT VALLEY	308	16,116	4,966	54,711		7,529	83,322			4,853			4,853			88,175		88,175
	RACINE	445	21,606	8,039	131,157		12,449	173,251									173,251		173,251
	RED ROCK	715	36,332	8,560	76,546		57,334	178,772									178,772		178,772
	SARGEANT	316	18,728	4,320	55,704		7,896	86,648							14,790		101,438		101,438
	UDOLPHO	458	26,416	3,087	69,300		21,673	120,476			11,912			11,912			132,388		132,388
	WALTHAM	416	30,170	4,778	70,975		3,805	109,728	1,361		6,457			7,818			117,546		117,546
	WINDOM	640	20,134	6,688	78,347			105,169			1,222			1,222			106,391		106,391
	County Total	9,590	450,344	204,150	1,803,124	32,967	181,612	2,672,197	60,854	10,909	165,789			237,552	59,756	3,243	2,972,748	22,883	2,995,63
MUR	RAY																		
	BELFAST	195	8,178	4,320	22,904		1,620	37,022			17,722			17,722			54,744		54,744
	BONDIN	335	11,418	4,200	50,211		1,629	67,458			2,928			2,928			70,386		70,386
	CAMERON	151	12,406	4,443	34,913		80	51,842									51,842		51,842
	CHANARAMBIE	223	7,005	4,495	26,987		53	38,540			2,022			2,022			40,562		40,562
	DES MOINES RIVER	182	15,040	3,580	58,147		1,739	78,506									78,506		78,506
	DOVRAY	167	13,288	3,620	54,212		10,459	81,579			10,588			10,588			92,167	10,000	102,167
	ELLSBOROUGH	198	7,785	4,118	44,249		110	56,262									56,262		56,262
	FENTON	209	6,942	4,375	38,500			49,817									49,817		49,817
	HOLLY	172	33,831	3,837	21,625		1,080	60,373			2,590			2,590	45,891	6,636	115,490		115,490
	IONA	195	10,114	3,670	41,055		360	55,199									55,199		55,199
	LAKE SARAH	348	14,944	2,885	41,234		15,140	74,203			687			687			74,890		74,890
	LEEDS	238	6,091	4,500	38,709		3,296	52,596									52,596		52,596
	LIME LAKE	225	9,315	3,826	69,735		225	83,101			1,552			1,552			84,653		84,653
	LOWVILLE	175	6,772	4,692	42,395		700	54,559			14,156			14,156			68,715		68,715
	MASON	284	12,356	1,710	45,394		3,271	62,731									62,731		62,731
	MOULTON	242	6,119	4,229	21,250		1,096	32,694			4,991			4,991			37,685		37,685
	MURRAY	204	13,037	3,420	38,658			55,115							17,725	243	73,083		73,083
	SHETEK	313	19,876	3,985	51,709		2,010	77,580			3,600			3,600			81,180		81,180
	SKANDIA	173	4,669	5,760	38,630		1,350	50,409									50,409		50,409
	SLAYTON	343	11,074		37,596		903	49,573			13,526			13,526			63,099		63,099
	County Total	4,572	230,260	75,665	818,113		45,121	1,169,159			74,362			74,362	63,616	6,879	1,314,016	10,000	1,324,01
NICO	LLET																		
	BELGRADE	1,033	20,886	146,359	44,316			211,561			31,762			31,762	186,042	29,467	458,832		458,832
	BERNADOTTE	346	10,871	4,510	22,729		9,200	47,310			126,730			126,730	27,731		201,771		201,771
	BRIGHTON	169	7,323	3,453	18,763		4,380	33,919									33,919	7,000	40,919

				Cur	rent Expe	nditures				Ca	apital Out	lay							
Nan	ne of Town	Pop.	General Government	Fire	Road and Bridge	Water and Sewer	All Other*	Total Current Expenditures	General Government	Fire	Road and Bridge	Water and Sewer	All Other*	Total Capital Outlay	Principal Payments	Interest Payments	Total Expenditures	Transfers Out	Total Expenditur and Transfers
CO	URTLAND	715	9,686	11,993	41,919		100	63,698			60,945			60,945			124,643		124,643
GR	ANBY	259	8,921	4,131	35,491		11,094	59,637		50,976				50,976	10,000	43	120,656		120,656
LA	FAYETTE	724	27,808	6,930	73,267		1,666	109,671			95,710			95,710			205,381		205,381
LA	KE PRAIRIE	652	13,913	23,761	77,290		3,962	118,926	350		24,441			24,791			143,717		143,717
NE	W SWEDEN	326	6,656	4,175	41,774		393	52,998		33,984				33,984			86,982		86,982
NIC	COLLET	511	4,527		66,183		9,778	80,488		92,847				92,847	13,254	1,137	187,726		187,726
OS	HAWA	525	14,066	10,838	63,200		1,066	89,170		48,768	6,013			54,781	6,456	430	150,837		150,837
RII	DGELY	126	9,196	1,105	26,945			37,246									37,246		37,246
TR	AVERSE	367	6,728	11,880	11,849			30,457									30,457		30,457
WE	EST NEWTON	517	20,066	4,874	44,152		3,406	72,498	775					775	16,623		89,896		89,896
Co	ounty Total	6,270	160,647	234,009	567,878		45,045	1,007,579	1,125	226,575	345,601			573,301	260,106	31,077	1,872,063	7,000	1,879,06
BLES																			
BIC	GELOW	384	55,163	6,062	27,420			88,645							10,316		98,961	419	99,380
BL	OOM	213	7,345	4,500	26,987		806	39,638			3,585			3,585	5,100	2,400	50,723		50,723
DE	WALD	291	15,693	5,541	34,660		200	56,094			5,584			5,584			61,678		61,678
ELI	K	284	9,249	4,406	45,980			59,635			2,432			2,432			62,067		62,067
GR	AHAM LAKES	251	9,513	4,240	36,211		810	50,774			2,750			2,750			53,524		53,524
GR	AND PRAIRIE	227	13,996	4,054	40,409			58,459			3,265			3,265			61,724		61,724
HE	RSEY	257	6,545	4,288	32,109		20	42,962									42,962		42,962
INI	DIAN LAKE	259	11,048	4,500	44,848			60,396			12,094			12,094			72,490		72,490
LA	RKIN	218	5,737	3,137	44,532			53,406			30,813			30,813			84,219		84,219
LE	OTA	463	9,986	4,626	48,583		16,719	79,914			7,396			7,396			87,310		87,310
	MORE	232	11,826	4,365	47,131		·	63,322			3,405			3,405			66,727		66,727
LIT	TLE ROCK	260	25,195	4,440	45,678		240	75,553			11,058			11,058			86,611		86,611
	RAIN	278	11,324	8,182	42,056		1,050	62,612			5,402			5,402			68,014		68,014
	NEY	232	9,315	4,860	30,289			44,464			2,774			2,774	7,991	452	55,681		55,681
	NSOM	271	17,518	4,635	20,868			43,021			161			161			43,182		43,182
	WARD	259	9,793	4,320	49,080		1,620	64,813			12,652			12,652			77,465		77,465
	MMIT LAKE	368	9,218	2,204	47,269			58,691			19,266			19,266	6,000	250	84,207		84,207
	ESTSIDE	258	15,439	4,500	57,020			76,959			29,972			29,972			106,931	111,500	218,431
	LMONT	238	9,219	4,374	34,968			48,561			39,376			39,376			87,937		87,937
	DRTHINGTON	316	14,538	7,012	34,610		1,670	57,830									57,830		57,830
Co	ounty Total	5,549	277,660	94,246	790,708		23,135	1,185,749			191,985			191,985	29,407	3,102	1,410,243	111,919	1,522,16
RMAN																			
AN	THONY	85	4,509	3,047	30,102		3,782	41,440									41,440		41,440

[1] Failed to report in time for this publication.

				Cur	rent Expe	nditures				C	apital Out	lay							Total
	Name of Town	Pop.	General Government	Fire	Road and Bridge	Water and Sewer	All Other*	Total Current Expenditures	General Government	Fire	Road and Bridge	Water and Sewer	All Other*	Total Capital Outlay	Principal Payments	Interest Payments	Total Expenditures	Transfers Out	Expenditures and Transfers
	BEAR PARK	209	6,741	1,456	39,350		2,419	49,966									49,966		49,966
	FLOM	226	10,103	2,500	24,353		6,229	43,185			12,254			12,254			55,439		55,439
	FOSSUM	187	6,602	2,500	22,695		4,850	36,647									36,647		36,647
	GOOD HOPE	44	6,847	1,700	15,369		2,157	26,073							2,500	135	28,708		28,708
	GREEN MEADOW	114	7,695	2,266	20,442		162	30,565									30,565	4,500	35,065
	HALSTAD	142	5,165	5,551	30,078		302	41,096							5,000	48	46,144		46,144
	HEGNE	48	4,538	3,398	11,739			19,675			937			937			20,612		20,612
	HENDRUM	118	8,724	4,500	19,855		5,114	38,193			2,424			2,424			40,617		40,617
	HOME LAKE	184	8,256	2,500	28,084		580	39,420									39,420		39,420
	LAKE IDA [1]	164																	
	LEE	159	7,258	4,733	39,011		18,519	69,521									69,521		69,521
	LOCKHART	63	3,457	2,830	10,035		2,969	19,291	5,000					5,000			24,291		24,291
	MARY	102	10,612	1,667	18,702		1,914	32,895									32,895		32,895
	MCDONALDSVILLE	186	3,328	7,827	20,762		3,980	35,897			5,261			5,261			41,158		41,158
	PLEASANT VIEW	140	4,977	3,991	15,204		3,547	27,719									27,719	10,000	37,719
$\overline{\mathbf{i}}$	ROCKWELL	78	4,946	2,070	14,728		1,497	23,241			5,040			5,040			28,281		28,281
107	SHELLY	129	4,841	2,300	21,153		1,667	29,961									29,961		29,961
	SPRING CREEK	83	6,423	597	24,419		2,299	33,738									33,738		33,738
	STRAND	129	1,369	2,300	4,308		5,193	13,170			245			245			13,415		13,415
	SUNDAL	145	7,850	1,255	20,619		2,025	31,749									31,749	2,000	33,749
	WAUKON	147	5,239	1,800	21,967		3,575	32,581			9,387			9,387			41,968		41,968
	WILD RICE	334	6,561	2,500	23,080		8,240	40,381									40,381		40,381
	WINCHESTER	74	4,362	1,667	21,163		1,113	28,305									28,305		28,305
	County Total	3,290	140,403	64,955	497,218		82,133	784,709	5,000		35,548			40,548	7,500	183	832,940	16,500	849,440
OLA	ASTED																		
OLN	CASCADE	3,183	44,960	107,403	173,965		290	326,618			220,795			220,795			547,413		547,413
	DOVER	440	15,214	14,924	69,606		14,542	114,286			220,795			220,795			114,286		114,286
	ELMIRA	352	13,214	8,544	64,947		5,201	89,841	1,148					1,148			,		90,989
	EYOTA	552 448	15,835	8,344 8,464	77,391		5,201	101,690	1,148	86,043	14,208			1,148			201,941		90,989 201,941
	FARMINGTON										<i>,</i>				20,000				
		516	18,965	9,817	84,414		982	114,178							,	632			134,810
	HAVERHILL	1,601	18,895	60,207	100,595		5,070	184,767			32,732			32,732	23,766	1,495			242,760
	HIGH FOREST	1,085	18,395	17,754	75,740		5,086	116,975									116,975		116,975
	KALMAR	1,196	38,935	34,876	58,098		2,698	134,607			33,658			33,658	8,158		176,423		176,423
	MARION	6,159	41,504	147,478	123,289			312,271			158,138			158,138			470,409		470,409
	NEW HAVEN	1,205	42,467	11,920	82,862		5,665	142,914			14,092			14,092			157,006		157,006
	ORION	614	14,838	3,888	37,803		3,115	59,644									59,644		59,644
	ORONOCO	2,239	24,575	25,927	101,038			151,540			6,138			6,138	12,690	330	170,698		170,698

107

				Cur	rent Expe	nditures				C	apital Out	lay							Total
	Name of Town	Pop.	General Government	Fire	Road and Bridge	Water and Sewer	All Other*	Total Current Expenditures	General Government	Fire	Road and Bridge	Water and Sewer	All Other*	Total Capital Outlay	Principal Payments	Interest Payments	Total Expenditures	Transfers Out	Expenditures and Transfers
	PLEASANT GROVE	787	14,824	10,785	60,058		826	86,493									86,493		86,493
	QUINCY	356	7,484	7,591	47,782			62,857							29,666	1,044	93,567		93,567
	ROCHESTER	2,916	73,444	119,960	209,872			403,276			155,619			155,619			558,895		558,895
	ROCK DELL	627	30,891	8,683	28,120		1,905	69,599									69,599		69,599
	SALEM	1,061	20,944	22,362	85,358		4,515	133,179		14,300	1,861			16,161			149,340		149,340
	VIOLA	555	9,065	13,346	66,999		9,078	98,488			15,041			15,041			113,529		113,529
	County Total	25,340	462,384	633,929	1,547,937		58,973	2,703,223	1,148	100,343	652,282			753,773	94,280	3,501	3,554,777		3,554,777
ΟΤΤ	ER TAIL																		
	AASTAD	187	13,945	2,311	31,359			47,615			19,714			19,714			67,329		67,329
	AMOR	558	43,635	15,872	4,411		32,560	96,478			77,982			77,982			174,460	20,000	194,460
	AURDAL	1,362	16,712	19,072	58,751		1,325	95,860			116,700			116,700			212,560		212,560
	BLOWERS	319	7,929	2,514	25,589		119	36,151		24,991	5,556			30,547			66,698		66,698
	BLUFFTON	474	7,207	4,000	32,767		387	44,361									44,361		44,361
10	BUSE	690	10,839	11,265	18,206		84	40,394									40,394	38,076	78,470
80	BUTLER	315	4,949	5,409	30,924			41,282									41,282		41,282
	CANDOR	534	15,170	8,000	85,950		428	109,548	547		3,420			3,967			113,515		113,515
	CARLISLE	219	8,441	1,225	20,759			30,425			889			889			31,314		31,314
	CLITHERALL	549	13,029	8,122	188,774			209,925									209,925		209,925
	COMPTON	799	12,924	10,366	43,476			66,766			5,729			5,729			72,495		72,495
	CORLISS	462	6,764	7,971	31,609		1,574	47,918									47,918		47,918
	DANE PRAIRIE	892	14,146	2,404	24,780		5,268	46,598		922	7,981			8,903			55,501		55,501
	DEAD LAKE	452	22,550	5,450	58,403			86,403									86,403	28,600	115,003
	DEER CREEK	348	9,912	5,739	11,195		9,029	35,875									35,875		35,875
	DORA	726	17,530	11,550	70,245		475	99,800			48,759			48,759			148,559		148,559
	DUNN	855	33,763	11,748	65,261			110,772			57,577			57,577			168,349		168,349
	EAGLE LAKE	367	17,175	3,617	41,024		2,460	64,276			39,434			39,434	33,000	4,185	140,895		140,895
	EASTERN	256	9,997	3,052	38,723		3,914	55,686			969			969			56,655		56,655
	EDNA	921	20,972	8,300	125,340		2,397	157,009			218,825			218,825			375,834		375,834
	EFFINGTON	297	13,415	3,418	24,766		1,476	43,075			54,262			54,262			97,337		97,337
	ELIZABETH	722	12,885	3,696	65,084		4,467	86,132			54,406			54,406	60,711	6,279	207,528	279	207,807
	ELMO	344	7,401	3,589	28,990		8,178	48,158									48,158	15,000	63,158
	ERHARDS GROVE	467	11,363	4,899	45,038		5,294	66,594							17,500	500	84,594		84,594
	EVERTS	407 774	10,518	14,889	61,668		1,000	88,075	10,678		15,425			26,103			114,178		114,178
	FERGUS FALLS	1,051	13,281	16,729	49,273		6,335	85,618			25,485		12,286	37,771			123,389		123,389
	FOLDEN	265	8,285	1,847	36,838		2,647	49,617			22,776			22,776			72,393		72,393
	FRIBERG	774	22,585	2,965	28,059		108	53,717			3,468			3,468			57,185		57,185
	GIRARD	697	22,383	14,319	28,039 98,010		8,790	142,082			98,329			98,329	117,235	17,700	375,346		375,346
	UIKAKD	09/	20,905	14,519	96,010		6,790	142,082			96,529			96,529	117,255	17,700	575,540		575,540

			rent Expe			C	apital Out	lay							Total				
	Name of Town	Pop.	General Government	Fire	Road and Bridge	Water and Sewer	All Other*	Total Current Expenditures	General Government	Fire	Road and Bridge	Water and Sewer	All Other*	Total Capital Outlay	Principal Payments	Interest Payments	Total Expenditures	Transfers Out	Expenditures and Transfers
	GORMAN	398	6,813	11,896	58,788		9,541	87,038			20,969			20,969			108,007		108,007
	HENNING	426	7,600	3,918	59,708		7,362	78,588									78,588		78,588
	HOBART	733	12,298	10,557	73,624			96,479			151,439			151,439			247,918		247,918
	HOMESTEAD	371	7,331	5,822	59,033		574	72,760									72,760		72,760
	INMAN	352	13,642	5,985	36,687		2,758	59,072									59,072		59,072
	LEAF LAKE	467	8,794	6,855	49,173		1,001	65,823		965	9,196		2,715	12,876			78,699		78,699
	LEAF MOUNTAIN	309	15,406	5,006	24,071		4,812	49,295			2,475			2,475			51,770		51,770
	LIDA	697	26,327	4,892	58,537		8,964	98,720			2,780			2,780			101,500		101,500
	MAINE	686	20,664	8,453	71,104			100,221							9,000		109,221		109,221
	MAPLEWOOD	333	15,481	496	17,663		2,591	36,231	7,245		30,000			37,245			73,476		73,476
	NEWTON	751	9,363	13,232	51,291		1,882	75,768			28,688			28,688			104,456		104,456
	NIDAROS [1]	317																	
	NORWEGIAN GROVE	349	14,140	1,400	45,906		2,565	64,011			25,823		108	25,931			89,942		89,942
	OAK VALLEY	362	9,238	4,819	39,137			53,194									53,194		53,194
	ORWELL	173	5,772	2,736	25,378		333	34,219									34,219		34,219
109	OSCAR	218	7,343	2,728	18,033		167	28,271			11,400			11,400			39,671		39,671
õ	OTTERTAIL	556	127,726	10,861	43,438		5,634	187,659									187,659		187,659
	OTTO	526	12,544	10,675	62,963		4,833	91,015			1,847			1,847			92,862		92,862
	PADDOCK	323	9,800	13,525	47,443		675	71,443									71,443		71,443
	PARKERS PRAIRIE	345	9,098	5,076	43,208		2,095	59,477			17,856			17,856			77,333		77,333
	PELICAN	831	21,853	1,685	54,323		5,449	83,310									83,310		83,310
	PERHAM	931	10,347	15,056	54,612		3,450	83,465		6,575	23,705			30,280			113,745		113,745
	PINE LAKE	656	15,297	18,758	90,779		15,175	140,009			14,224		273	14,497			154,506		154,506
	RUSH LAKE	966	9,990	23,784	92,338		24,690	150,802									150,802		150,802
	SCAMBLER	504	23,367	2,789	40,710		11,987	78,853	870		10,772			11,642			90,495		90,495
	ST. OLAF	332	11,656	4,467	24,825		4,855	45,803			9,452			9,452			55,255		55,255
	STAR LAKE	410	21,829	5,450	54,490		440	82,209	3,792					3,792			86,001		86,001
	SVERDRUP	577	13,318	2,808	74,551		534	91,211			106,862			106,862	13,654	1,723	213,450		213,450
	TORDENSKJOLD	550	10,126	3,310	25,924		375	39,735			4,288			4,288			44,023		44,023
	TRONDHJEM	171	6,340	1,516	48,376		1,912	58,144									58,144		58,144
	TUMULI	434	16,705	4,986	38,197			59,888			9,428			9,428			69,316	33,200	102,516
	WESTERN	142	8,286	1,800	29,169		4,348	43,603									43,603		43,603
	WOODSIDE	293	12,454	4,266	31,868		524	49,112									49,112		49,112
	County Total	32,165	949,233	433,945	2,990,619		227,841	4,601,638	23,132	33,453	1,358,890		15,382	1,430,857	251,100	30,387	6,313,982	135,155	6,449,137
PEN	NINGTON																		
	BLACK RIVER	98	2,720	1,280	5,165		8	9,173									9,173		9,173
	BRAY	73	4,115	1,605	4,825		542	11,087									11,087		11,087

[1] Failed to report in time for this publication.

[*] Includes All Other Public Safety

				Cur	rent Expe	nditures				C	apital Out	lay							Total
	Name of Town	Pop.	General Government	Fire	Road and Bridge	Water and Sewer	All Other*	Total Current Expenditures	General Government	Fire	Road and Bridge	Water and Sewer	All Other*	Total Capital Outlay	Principal Payments	Interest Payments	Total Expenditures	Transfers Out	Expenditures and Transfers
	CLOVER LEAF	70	3,089	2,439	3,383		3,767	12,678									12,678		12,678
	DEER PARK	130	4,821	522	3,758		100	9,201			1,836			1,836			11,037		11,037
	GOODRIDGE	54	3,506	2,065	7,651			13,222			4,534			4,534			17,756		17,756
	HICKORY	83	4,562	745	5,916			11,223			2,870			2,870			14,093		14,093
	HIGHLANDING	192	7,201	2,959	10,163			20,323									20,323		20,323
	KRATKA	139	5,812	6,465	10,145			22,422									22,422		22,422
	MAYFIELD	76	8,709	1,506	8,822		449	19,486									19,486		19,486
	NORDEN	385	8,252	4,344	14,571			27,167			225			225			27,392		27,392
	NORTH	726	15,639	7,295	10,250			33,184	4,675		13,150			17,825	9,214	3,392	63,615		63,615
	NUMEDAL	91	12,006	1,420	9,664		110	23,200			3,811			3,811			27,011		27,011
	POLK CENTRE	79	4,336	952	4,269		135	9,692									9,692		9,692
	REINER	94	8,370	1,967	3,014			13,351			3,340			3,340					16,691
	RIVER FALLS	194	6,885	3,101	8,243			18,229						·					18,229
	ROCKSBURY	1,077	20,070	11,533	31,068			62,671		25,708				25,708	59,601	4,189			152,169
	SANDERS	285	7,403	2,802	10,354		415	20,974			4,260			4,260					25,234
<u> </u>	SILVERTON	182	8,856	2,818	5,843			17,517	2,879					2,879					20,396
10	SMILEY	528	7,613	4,787	16,136			28,536	_,					_,					28,536
	STAR	147	5,099	1,965	11,374		275	18,713		1,000	3,034			4,034				1,250	23,997
	WYANDOTTE	101	3,159	994	4,970			9,123											9,123
	WIANDOITE	101	5,157	<u> </u>	4,770			9,125									9,125		9,125
	County Total	4,804	152,223	63,564	189,584		5,801	411,172	7,554	26,708	37,060			71,322	68,815	7,581	558,890	1,250	560,140
PINE	2																		
	ARLONE	345	8,172	4,450	36,662		500	49,784									49,784		49,784
	ARNA	86	11,545	3,562	11,193		1,352	27,652			26,585			26,585		1,897	56,134	10,000	66,134
	BARRY	587	9,249	11,589	16,332		445	37,615									37,615		37,615
	BIRCH CREEK	217	13,721	5,465	28,679		75	47,940			4,318			4,318			52,258		52,258
	BREMEN	246	12,597	3,557	16,344			32,498			55,750			55,750			88,248		88,248
	BROOK PARK	495	12,856	4,000	25,133			41,989			1,063			1,063			43,052		43,052
	BRUNO	179	6,476	3,000	2,694			12,170									12,170		12,170
	CHENGWATANA	809	39,206	8,608	35,218		646	83,678			17,595			17,595	27,728	7,560	136,561		136,561
	CLOVER	316	15,644	3,549	29,986		1,390	50,569											50,569
	CROSBY	97	6,396	985	2,873			10,254											10,254
	DANFORTH	84	4,663	2,060	6,494			13,217			2,228			2,228					15,445
	DELL GROVE	699	13,336	8,785	68,776		1,838	92,735			-,			-,					92,735
	FINLAYSON	506	19,347	4,921	22,863		10,585	57,716			10,992			10,992					68,708
	FLEMING	115	5,086		3,411			8,497	1,547		24,562			26,109					34,606
	HINCKLEY	820	23,884	9,760	78,221			111,865	1,547		44,491			44,491					156,356
	KERRICK	272	7,148	6,300	17,837			31,285			44,471			44,491					31,285
	ALAMUA	212	/,140	0,500	17,057			51,203									51,285		51,205

[1] Failed to report in time for this publication.

				Cur	rent Expe	enditures				С	apital Out	lay							
	Name of Town	Pop.	General Government	Fire	Road and Bridge	Water and Sewer	All Other*	Total Current Expenditures	General Government	Fire	Road and Bridge	Water and Sewer	All Other*	Total Capital Outlay	Principal Payments	Interest Payments	Total Expenditures	Transfers Out	Total Expenditures and Transfers
	KETTLE RIVER	491	28,345	5,779	32,425		3,357	69,906							18,458	646	89,010		89,010
	MISSION CREEK	590	13,485	4,271	28,968			46,724			25,000			25,000			71,724		71,724
	MUNCH	222	14,858	2,583	34,091			51,532			5,710			5,710			57,242		57,242
	NEW DOSEY	74	15,970	3,500	32,300		315	52,085			12,041			12,041			64,126	49,000	113,126
	NICKERSON	154	7,327	4,620	7,877		1,199	21,023			10,668			10,668			31,691		31,691
	NORMAN	247	45,188	2,851	36,498			84,537									84,537		84,537
	OGEMA	298	6,999	1,800	10,649		117	19,565			11,341			11,341			30,906		30,906
	PARK	37	5,055	1,820	10,763			17,638			240			240			17,878		17,878
	PARTRIDGE	518	10,741	3,960	11,740			26,441			27,565			27,565			54,006	8,000	62,006
	PINE CITY	1,249	64,734		95,658		18,528	178,920			24,792			24,792			203,712	17,000	220,712
	PINE LAKE	576	45,689	13,310	52,583			111,582			2,818			2,818			114,400	25,722	140,122
	POKEGAMA	2,570	130,618	27,106	120,922	120,826	570	400,042	4,217		47,147			51,364	100,821	55,348	607,575	4,400	611,975
	ROYALTON	976	20,195	8,995	47,982		16,939	94,111									94,111	32,635	126,746
	SANDSTONE	1,614	10,389	7,250	37,876			55,515			3,543			3,543	9,859	168	69,085		69,085
	STURGEON LAKE	409	14,769	4,900	36,326		17,706	73,701									73,701		73,701
11	WILMA	137	12,031	1,274	16,459			29,764							3,319	162	33,245		33,245
	WINDEMERE	1,489	54,939	41,045	77,316		4,000	177,300			60,425			60,425	60,845	9,155	307,725		307,725
	County Total	17,524	710,658	215,655	1,093,149	120,826	79,562	2,219,850	5,764		418,874			424,638	221,030	74,936	2,940,454	146,757	3,087,211
PIPES	STONE																		
	AETNA	201	6,335	3,790	25,998			36,123									36,123		36,123
	ALTONA	192	12,103	1,839	14,735		345	29,022			11,353			11,353			40,375		40,375
	BURKE	246	7,639	3,697	30,154			41,490									41,490		41,490
	EDEN	294	13,299	5,400	33,254			51,953									51,953		51,953
	ELMER	275	9,916	3,714	25,055		1,623	40,308			16,194			16,194			56,502		56,502
	FOUNTAIN PRAIRIE	199		2,061	16,146			18,207									18,207		18,207
	GRANGE	244	7,144	3,458	38,263			48,865									48,865		48,865
	GRAY	234	9,463	5,885	28,819		1,662	45,829									45,829		45,829
	OSBORNE	324	8,018	3,879	34,254		7,000	53,151					1,747	1,747			54,898		54,898
	ROCK	184	7,691	3,220	27,614		200	38,725			4,734			4,734			43,459		43,459
	SWEET	448	9,885	8,671	29,096			47,652									47,652		47,652
	TROY	318	12,653	7,000	16,500		3,500	39,653									39,653		39,653
	County Total	3,159	104,146	52,614	319,888		14,330	490,978			32,281		1,747	34,028			525,006		525,006
POLI	Σ.																		
	ANDOVER	154	10,829	4,126	50,366		3,587	68,908			12,988			12,988			81,896		81,896
	ANGUS	112	9,210	1,894	22,180			33,284									33,284		33,284

			Cur	rent Expe	nditures				C	apital Out	lay							
Name of Town	Pop.	General Government	Fire	Road and Bridge	Water and Sewer	All Other*	Total Current Expenditures	General Government	Fire	Road and Bridge	Water and Sewer	All Other*	Total Capital Outlay	Principal Payments	Interest Payments	Total Expenditures	Transfers Out	Total Expenditures and Transfers
BADGER	166	12,442	3,219	25,571		1,682	42,914			14,100			14,100			57,014		57,014
BELGIUM	111	6,831	1,363	31,630		2,237	42,061									42,061		42,061
BRANDSVOLD	241	8,032	5,719	48,896			62,647									62,647		62,647
BRANDT	62	2,974	1,895	11,200		2,500	18,569			7,886			7,886			26,455		26,455
BRISLET	52	5,932	1,420	19,638		130	27,120	1,775		162			1,937			29,057		29,057
BYGLAND	297	5,054	1,190	30,414		5,465	42,123									42,123		42,123
CHESTER	79	7,269	3,823	14,342			25,434									25,434		25,434
COLUMBIA	429	13,987	3,332	63,748		3,922	84,989		1,445	6,926			8,371			93,360		93,360
CROOKSTON	554	29,520	2,936	14,412		9,673	56,541									56,541	252	56,793
EDEN	215	4,218	3,509	32,320		2,753	42,800			5,588			5,588			48,388		48,388
ESTHER	158	10,740	560	24,894		737	36,931			8,832			8,832	1,944	1,235	48,942	660	49,602
EUCLID	149	8,532	3,392	51,415		1,981	65,320			951			951			66,271		66,271
FAIRFAX	213	9,824	3,419	38,850		6,603	58,696									58,696		58,696
FANNY	105	9,713	3,296	44,582			57,591			4,140			4,140			61,731		61,731
FARLEY	50	6,962	1,420	19,856			28,238							6,500	696	35,434		35,434
FISHER	219	11,999	3,850	42,314			58,163			100			100			58,263		58,263
GARDEN	227	16,849	1,256	45,106		960	64,171									64,171		64,171
GARFIELD	391	13,354	2,192	41,717		605	57,868			10,340			10,340			68,208		68,208
GENTILLY	319	7,496	1,356	40,755		952	50,559									50,559		50,559
GODFREY	327	19,420	3,955	30,937			54,312			37,298			37,298			91,610		91,610
GRAND FORKS	231	6,136	897	19,901			26,934									26,934		26,934
GROVE PARK-TILDEN	311	11,441	7,000	48,364			66,805									66,805		66,805
GULLY	99	10,557	5,602	42,148		538	58,845									58,845	500	59,345
HAMMOND	57	9,060	2,860	48,762			60,682			15,520			15,520			76,202		76,202
HELGELAND	52	9,272		15,139			24,411	1,420					1,420			25,831		25,831
HIGDEM	99	19,139	2,917	14,315		13,802	50,173									50,173		50,173
HILL RIVER	162	9,310	4,306	23,787		11,562	48,965			14,481			14,481			63,446		63,446
HUBBARD	83	5,328	3,700	45,147		4,519	58,694									58,694		58,694
HUNTSVILLE	586	27,184	2,082	50,915			80,181									80,181		80,181
JOHNSON	62	8,604	1,801	18,631		297	29,333									29,333		29,333
KERTSONVILLE	105	5,453	1,245	20,625			27,323									27,323		27,323
KEYSTONE	100	9,275	1,520	18,090			28,885			7,757			7,757			36,642		36,642
KING	195	8,661	4,270	25,311		1,686	39,928			2,498			2,498			42,426		42,426
KNUTE	496	14,526	8,593	46,356		1,656	71,131									71,131		71,131
LESSOR	197	4,949	4,270	32,512		2,445	44,176			1,176			1,176			45,352		45,352
LIBERTY	144	13,549	1,395	27,065			42,009			25,846			25,846			67,855		67,855
LOWELL	183	8,598	3,580	31,228		1,217	44,623									44,623		44,623
NESBIT	130	8,520	1,476	41,436			51,432			328			328			51,760		51,760
NORTHLAND	196	9,131	2,176	74,139		5,542	90,988							6,958	3,977	101,923		101,923
		,				,	,							,		, -		,

				Cur	rent Expe	nditures				C	apital Out	lay							Total
	Name of Town	Pop.	General Government	Fire	Road and Bridge	Water and Sewer	All Other*	Total Current Expenditures	General Government	Fire	Road and Bridge	Water and Sewer	All Other*	Total Capital Outlay	Principal Payments	Interest Payments	Total Expenditures	Transfers Out	Expenditures
	ONSTAD	70	10,719	1,013	17,278		267	29,277			1,629			1,629			30,906		30,906
	PARNELL	87	5,403	1,639	36,039		65	43,146									43,146		43,146
	QUEEN	198	14,007	2,924	43,049		2,926	62,906	100	1,008	2,138			3,246			66,152		66,152
	REIS	74	11,925	2,000	15,900		1,157	30,982			10,272			10,272			41,254		41,254
	RHINEHART [1]	91																	
	ROOME	185	5,274	9,032	47,478		180	61,964									61,964		61,964
	ROSEBUD	343	10,563	4,969	22,764		8,665	46,961			6,639			6,639			53,600		53,600
	RUSSIA	33	4,932	2,390	22,658		14,176	44,156	207					207			44,363		44,363
	SANDSVILLE	58	1,640	1,380	39,200		4,126	46,346							8,000	2,000	56,346		56,346
	SCANDIA	86	5,669	5,000	18,056			28,725									28,725		28,725
	SLETTEN	140	7,329	5,719	45,160		6,854	65,062			18,500			18,500			83,562		83,562
	SULLIVAN	174	4,970	1,588	35,265		2,551	44,374									44,374		44,374
	TABOR	122	25,066	1,895	38,497		1,090	66,548			14,385			14,385			80,933		80,933
	TYNSID	58	2,956	1,680	9,802			14,438									14,438	1,884	16,322
	VINELAND	133	8,023	1,800	44,814		2,266	56,903			6,545			6,545			63,448		63,448
<u> </u>	WINGER	177	9,563	4,000	38,417		40	52,020									52,020		52,020
ω	WOODSIDE	514	24,974	14,728	83,443		665	123,810			96,239			96,239	9,000	39	229,088		229,088
	County Total	10,661	582,893	180,569	1,946,834		132,079	2,842,375	3,502	2,453	333,264			339,219	32,402	7,947	3,221,943	3,296	3,225,239
POPE																			
TOLE	BANGOR	217	6,488	5,909	36,487		426	49,310									49,310		49,310
	BARSNESS	138	5,348	5,729	25,919		420	36,996									36,996		36,996
	BARSNESS BEN WADE	252	5,548 9,288	6,387	39,412			55,087									55,087		55,087
	BLUE MOUNDS	232	5,883	5,683	29,895		1,050	42,511	3,776		5,655			9,431			51,942		51,942
	CHIPPEWA FALLS	207	5,885 9,584	7,227	29,893		1,030	42,311	5,770		5,055			9,431			43,878		43,878
	GILCHRIST	231	9,384	4,999	30,806		3,521	43,878	3,777		14,556			18,333			43,878 69,705		43,878 69,705
	GLENWOOD	1,004	29,407		45,977		1,344	113,365									113,365		113,365
				36,637						1,086	7,759								
	GROVE LAKE HOFF	268 195	11,185	6,126	31,881		4,601	53,793		, i i i i i i i i i i i i i i i i i i i	<i>,</i>			8,845			62,638		62,638
			9,700	3,563	44,996		392	58,651									58,651	6,000	64,651
	LAKE JOHANNA	151	6,843	4,765	22,185		952	34,745									34,745		34,745
	LANGHEI	217	12,481	2,100	24,784		3,301	42,666			8,543			8,543			51,209		51,209
	LEVEN	528	17,419	9,617	33,168		3,360	63,564			5,000			5,000			68,564		68,564
	MINNEWASKA	504	13,297	7,791	39,501		434	61,023									61,023		61,023
	NEW PRAIRIE	252	13,075	3,914	47,745		773	65,507			3,116			3,116			68,623	21,700	90,323
	NORA	207	7,041	5,757	37,304		862	50,964			2,441			2,441			53,405		53,405
	RENO	355	12,491	8,248	32,819		241	53,799			18,037			18,037			71,836	1,347	73,183
	ROLLING FORKS	160	11,657	4,213	47,623		50	63,543			3,890			3,890	1,383		68,816		68,816
	WALDEN	201	9,795	4,360	39,028		800	53,983							10,000	53	64,036		64,036

113

WEST WHITT Cour RAMSEY WHITT Cour RED LAKE BROW	e of Town STPORT ITE BEAR LAKE unty Total ITE BEAR unty Total	Pop. 279 440 6,045 11,293 11,293	General Government 12,473 4,015 219,516 590,249 590,249	Fire 3,800 8,161 144,986 178,567	Road and Bridge 23,513 33,192 691,860	Water and Sewer 	All Other* 80 24,940 48,569	Total Current Expenditures 39,866 70,308 1,104,931	General Government 7,553	Fire 1,086	Road and Bridge 22,000	Water and Sewer 	All Other* 	Total Capital Outlay 22,000		333	Total Expenditures 61,866 85,641	Transfers Out 	Total Expenditures and Transfers 61,866 85,641
WHITE Cour RAMSEY WHITE Cour RED LAKE BROW EMAR	ITE BEAR LAKE unty Total ITE BEAR unty Total	440 6,045 11,293	4,015 219,516 590,249	8,161 144,986 178,567	33,192 691,860		24,940	70,308						,		333	85,641		
Cour RAMSEY WHITT Cour RED LAKE BROW EMAR	unty Total ITE BEAR unty Total	6,045 11,293	219,516 590,249	144,986 178,567	691,860										15,000				85,641
RAMSEY WHITI Cour RED LAKE BROW EMAR	TE BEAR unty Total	11,293	590,249	178,567			48,569	1,104,931	7,553	1.086									
WHITT Cour red lake brow emar	unty Total				352.711					1,000	90,997			99,636	26,383	386	1,231,336	29,047	1,260,383
Cour red lake brow emar	unty Total				352,711														
RED LAKE BROW EMAR	·	11,293	590,249				1,122,898	2,244,425	16,097		2,560,171		635,188	3,211,456	1,390,000	365,026	7,210,907	993,486	8,204,393
BROW EMAR	WNS CREEK			178,567	352,711		1,122,898	2,244,425	16,097		2,560,171		635,188	3,211,456	1,390,000	365,026	7,210,907	993,486	8,204,393
BROW EMAR	WNS CREEK																		
EMAR		58	6,039	1,338	3,430		551	11,358	250					250			11,608		11,608
	ARDVILLE	217	12,335	7,774	11,363			31,472									31,472		31,472
		123	7,519	3,586	15,834			26,939									26,939		26,939
GARN		174	7,150	3,359	17,526		3,359	31,394									31,394		31,394
		250	31,957	2,884	13,710		14,996	63,547									63,547		63,547
7	E PLEASANT	126	6,430	3,645	11,099		1,564	22,738									22,738		22,738
LAMB		154	8,760	1,666	16,359			26,785									26,785		26,785
	ISVILLE	192	6,067	3,843	15,649		1,945	27,504									27,504		27,504
	LAR RIVER	125	10,409	1,017	6,858			18,284									18,284		18,284
	LAKE FALLS	206	7,252	4,652	13,437		3,337	28,678									28,678		28,678
RIVER		65	1,372	73	1,107		2,128	4,680									4,680		4,680
	REBONNE	140	14,305	3,914	21,842			40,061									40,061		40,061
WYLI		72	3,691	1,196	2,845		758	8,490									8,490		8,490
Cou	unty Total	1,902	123,286	38,947	151,059		28,638	341,930	250					250			342,180		342,180
REDWOOD																			
	OKVILLE	258	12,642	3,236	58,222		2,265	76,365									76,365		76,365
	RLESTOWN	217	7,613	3,383	37,633		1,750	50,379									50,379		50,379
DELH		298	11,538	6,678	42,999			61,215									61,215		61,215
GALE		144	8,159	3,948	18,406		2,654	33,167	265	1,175	8,392			9,832			42,999		42,999
	NITE ROCK	241	9,419	3,654	67,060		400	80,533									80,533	20,367	100,900
HONN		86	7,522	3,134	5,855			16,511			313			313			16,824		16,824
	NSONVILLE	166	16,995	4,600	39,300			60,895			10,200			10,200			71,095		71,095
KINTI		214	7,759	5,472	41,890		4,330	59,451									59,451		59,451
	IBERTON	235	9,990	4,025	42,729		2,270	59,014									59,014		59,014
MORG		305	7,103	2,800	47,680		3,453	61,036									61,036		61,036
NEW		242	12,685	3,753	42,178		-,	01,000									51,050		,000

			Cur	rent Expe	nditures				C	apital Out	lay							Total
Name of Town	Pop.	General Government	Fire	Road and Bridge	Water and Sewer	All Other*	Total Current Expenditures	General Government	Fire	Road and Bridge	Water and Sewer	All Other*	Total Capital Outlay	Principal Payments	Interest Payments	Total Expenditures	Transfers Out	Expenditures
NORTH HERO	172	15,380	3,217	33,800		21,800	74,197		575	3,260		1,135	4,970			79,167		79,167
PAXTON	577	10,292	9,013	46,867		9,588	75,760							5,000	11	80,771		80,771
REDWOOD FALLS	256	516	2,322	38,792		7,802	49,432			366			366		178	49,976		49,976
SHERIDAN	253	7,871	4,655	47,377		2,401	62,304			27,807			27,807			90,111		90,111
SHERMAN	301	10,642	2,690	33,185			46,517			1,442			1,442			47,959		47,959
SPRINGDALE	215	13,230	5,327	32,267			50,824							10,000	521	61,345		61,345
SUNDOWN	242	9,447	4,652	43,184			57,283									57,283		57,283
SWEDES FOREST	121	5,750	2,888	16,705		3,687	29,030			1,346			1,346			30,376		30,376
THREE LAKES	185	11,353	2,701	38,542		301	52,897		765	438			1,203			54,100		54,100
UNDERWOOD	215	8,129	3,170	47,533		347	59,179		345	1,960			2,305			61,484		61,484
VAIL	310	8,278	4,327	48,858			61,463			16,572			16,572			78,035		78,035
VESTA	206	10,400	3,600	63,398		44	77,442									77,442	29,588	107,030
WATERBURY	221	9,622	4,428	48,857		1,230	64,137			4,186			4,186			68,323		68,323
WESTLINE	203	10,850	3,850	38,609		977	54,286			595			595			54,881		54,881
WILLOW LAKE	247	4,085	4,320	44,153		2,904	55,462		400	1,130			1,530			56,992		56,992
County Total	6,130	247,270	105,843	1,066,079		70,264	1,489,456	265	3,260	99,120		1,135	103,780	15,000	710	1,608,946	49,955	1,658,901
RENVILLE																		
BANDON	202	29,574	4,254	17,102			50,930			1,373		5,900	7,273	60,000	1,812	120,015		120,015
BEAVER FALLS	331	7,281	4,618	33,685		2,721	48,305									48,305		48,305
BIRCH COOLEY	257	4,830	5,819	38,193		4,450	53,292									53,292		53,292
BIRD ISLAND	269	13,658	4,500	53,359		175	71,692		900				900			72,592		72,592
BOON LAKE	400	15,788	8,223	39,766		750	64,527			31,761			31,761			96,288		96,288
BROOKFIELD	163	12,379	5,400	18,597		21,353	57,729									57,729		57,729
CAIRO	271	11,242	2,209	33,640		36	47,127			14,337			14,337			61,464		61,464
CAMP	207	38,262	3,055	11,952		737	54,006			30,000			30,000			84,006		84,006
CROOKS	213	9,419	11,632	53,115		1,000	75,166			240			240			75,406		75,406
EMMET	259	8,026	3,040	50,951		2,052	64,069		7,742				7,742			71,811		71,811
ERICSON	253	11,282	9,283	50,836		1,799	73,200						·			73,200		73,200
FLORA	245	11,868	3,674	36,260		500	52,302		11,223	16,432			27,655			79,957		79,957
HAWK CREEK	227	11,243	2,538	50,295			64,076		·	1,597			1,597			65,673		65,673
HECTOR	248	9,920	5,540	45,840		25,231	86,531			21,154			21,154			107,685		107,685
HENRYVILLE	236	11,983	4,402	38,201		25,162	79,748			554			554			80,302		80,302
KINGMAN	250	10,519	4,500	56,066		20,102	71,109	368					368			71,477	25,000	96,477
MARTINSBURG	215	10,759	5,078	25,828		770	42,435									42,435		42,435
MELVILLE [1]	242																	
NORFOLK	242	7,070	4,635	57,436		400	69,541		1,000	12,484			13,484			83,025		83,025
OSCEOLA	219	6,150	5,400	46,813		10,147	68,510						15,464			68,510	40,000	108,510
OBCEOLA	219	0,150	5,400	40,015		10,147	00,510									08,310	40,000	100,510

				Cur	rent Expe	nditures				C	apital Out	lay							Total
	Name of Town	Pop.	General Government	Fire	Road and Bridge	Water and Sewer	All Other*	Total Current Expenditures	General Government	Fire	Road and Bridge	Water and Sewer	All Other*	Total Capital Outlay	Principal Payments	Interest Payments	Total Expenditures	Transfers Out	Total Expenditures and Transfers
	PALMYRA	215	15,521	5,400	44,898		678	66,497			8,476			8,476			74,973		74,973
	PRESTON LAKE	293	8,521	7,071	52,708		8,160	76,460									76,460	5,000	81,460
	SACRED HEART	277	10,916	5,070	68,598			84,584		26,825	9,020			35,845			120,429		120,429
	TROY	325	11,353	3,600	61,695			76,648									76,648		76,648
	WANG	299	17,045	3,571	53,547		808	74,971			4,113			4,113			79,084		79,084
	WELLINGTON	242	15,425	2,209	56,326		3,011	76,971									76,971		76,971
	WINFIELD [1]	252																	
	County Total	6,819	320,034	124,721	1,095,707		109,964	1,650,426	368	47,690	151,541		5,900	205,499	60,000	1,812	1,917,737	70,000	1,987,737
RICE	Ξ																		
	BRIDGEWATER	1,898	1,145	18,200	61,822		93,046	174,213			86,129			86,129			260,342		260,342
	CANNON CITY	1,212	10,955	25,078	78,900		1,844	116,777							9,000	3,291	129,068		129,068
	ERIN	797	13,613	10,020	57,402			81,035									81,035		81,035
	FOREST	1,136	15,722	17,131	56,520	9,088	2,756	101,217			27,467	115,866		143,333	9,446	29,293	283,289	922	284,211
_	MORRISTOWN	665	13,766	10,855	76,621			101,242				115,000					101,242		101,242
116	NORTHFIELD	780	25,869	8,700	117,529		6,411	158,509			19,407			19,407			177,916		177,916
	RICHLAND	471	17,047	11,910	61,209		7,000	97,166			1,766			1,766			98,932		98,932
	SHIELDSVILLE	1,153	16,209	19,843	47,773		250	84,075			111,146			111,146			195,221		195,221
	WALCOTT	984	7,995	26,922	83,688			118,605									118,605		118,605
	WARSAW	1,433	13,294	27,701	68,791			109,786			153,765			153,765	6,326	2,364	272,241		272,241
	WEBSTER	1,455	47,000	32,380	165,854		520	245,754							10,000	2,504	255,754		255,754
	WELLS	1,823	22,110		256,458														
	WHEATLAND	1,743	18,426	27,047	,			305,615	1,629					1,629			305,615	10,500	305,615
	WHEELING	541	16,038	20,909 9,384	98,056 69,203		6,052	143,443 94,625	1,398		15,134			1,629	42,174	 694	145,072 154,025	4,047	155,572 158,072
		341	10,038	9,384	09,203			94,023	1,398		13,134			10,332	42,174	094	154,025	4,047	158,072
	County Total	15,996	239,189	266,080	1,299,826	9,088	117,879	1,932,062	3,027		414,814	115,866		533,707	76,946	35,642	2,578,357	15,469	2,593,826
ROC	K																		
	BATTLE PLAIN	233	7,726	3,811	31,994		2,450	45,981			7,556			7,556			53,537		53,537
	BEAVER CREEK	391	17,308	9,120	101,119			127,547			8,582			8,582			136,129		136,129
	CLINTON	292	11,075	10,407	54,616		500	76,598			600			600	15,457	381	93,036		93,036
	DENVER	212	7,091	4,281	52,670			64,042									64,042		64,042
	KANARANZI	286	13,619	6,531	34,220			54,370			5,139			5,139			59,509		59,509
	LUVERNE	493	8,593	10,140	34,914			53,647			20,429			20,429			74,076		74,076
	MAGNOLIA	250	18,473	4,282	36,579		5,269	64,603							11,709	131	76,443		76,443
	MARTIN	451	8,519	8,355	59,310			76,184			5,400			5,400	44,724		126,308		126,308
	MOUND	257	9,805	8,079	39,443		116	57,443			1,669			1,669			59,112		59,112
	ROSE DELL	214	31,929	5,776	38,256			75,961	17,360					17,360			93,321		93,321

				Cur	rent Expe	nditures				Ca	apital Out	lay							Total
	Name of Town	Pop.	General Government	Fire	Road and Bridge	Water and Sewer	All Other*	Total Current Expenditures	General Government	Fire	Road and Bridge	Water and Sewer	All Other*	Total Capital Outlay	Principal Payments	Interest Payments	Total Expenditures	Transfers Out	Expenditures and Transfers
	SPRINGWATER	266	22,160	7,690	62,863			92,713			4,988			4,988			97,701		97,701
	VIENNA	183	2,213	5,422	18,987			26,622			12,731			12,731			39,353		39,353
	County Total	3,528	158,511	83,894	564,971		8,335	815,711	17,360		67,094			84,454	71,890	512	972,567		972,567
ROSI	EAU																		
	BARNETT	169	5,203	1,000	16,725		845	23,773		3,418	4,203			7,621			31,394		31,394
	BARTO	142	6,433	4,050	24,861		640	35,984									35,984		35,984
	BEAVER	103	4,399	924	6,061		660	12,044									12,044	1,600	13,644
	CEDARBEND [1]	230																	
	DEER	92	3,278	1,000	12,813		3,400	20,491									20,491		20,491
	DEWEY [1]	114																	
	DIETER	162	4,237	1,797	23,030		1,163	30,227		6,000				6,000			36,227		36,227
	ENSTROM	580	5,935	1,463	20,862			28,260									28,260		28,260
	FALUN	226	14,632	1,217	22,129		808	38,786	240					240			39,026		39,026
11	GOLDEN VALLEY	190	5,535	924	14,250		100	20,809									20,809		20,809
17	GRIMSTAD	190	3,916	1,186	10,378		8,674	24,154			22,721			22,721			46,875		46,875
	HEREIM	248	2,400	5,715	28,662		5,431	42,208			7,636			7,636			49,844		49,844
	HUSS	145	5,977	1,000	12,415		3,416	22,808		2,475	890			3,365			26,173		26,173
	JADIS	564	8,212	6,160	55,091		751	70,214									70,214		70,214
	LAKE	2,087	50,256	21,420	34,894		25,850	132,420			4,000			4,000	50,000		186,420	121,199	307,619
	LAONA	578	8,537	3,287	24,947			36,771			1,119			1,119			37,890		37,890
	LIND	58	4,473	521	2,946			7,940			1,150			1,150			9,090		9,090
	MALUNG	427	4,106	2,079	38,964			45,149									45,149		45,149
	MICKINOCK	302	5,910	1,648	33,435			40,993									40,993		40,993
	MOOSE	134	5,617	955	16,251		669	23,492		10,000				10,000			33,492		33,492
	MORANVILLE [1]	940																	
	NERESON	69	3,195	791	19,502			23,488			900			900			24,388		24,388
	PALMVILLE	55	3,832	924	11,251			16,007									16,007		16,007
	POHLITZ	36	3,364	4,000	1,917		168	9,449									9,449		9,449
	POLONIA	38	4,905	2,525	14,507		481	22,418			15,666			15,666			38,084		38,084
	POPLAR GROVE	80	5,061	416	5,875		2,457	13,809		6,000	2,690			8,690			22,499		22,499
	REINE	115	2,722	924	12,996		11,902	28,544									28,544		28,544
	ROSS	454	6,618	3,294	13,961		1,277	25,150			871			871			26,021		26,021
	SKAGEN	235	18,062	1,103	33,715		1,100	53,980									53,980		53,980
	SOLER	104	2,852	3,250	20,642		500	27,244			7,517			7,517			34,761		34,761
	SPRUCE	614	5,946	2,310	21,935			30,191									30,191		30,191
	STAFFORD	297	7,881	1,679	42,115		306	51,981									51,981		51,981

				Cur	rent Expe	nditures	1			C	apital Out	lay							Total
	Name of Town	Pop.	General Government	Fire	Road and Bridge	Water and Sewer	All Other*	Total Current Expenditures	General Government	Fire	Road and Bridge	Water and Sewer	All Other*	Total Capital Outlay	Principal Payments	Interest Payments	Total Expenditures	Transfers Out	Total Expenditures and Transfers
	STOKES	229	4,423	3,094	21,587			29,104			12,165			12,165			41,269		41,269
	County Total	10,007	217,917	80,656	618,717		70,598	987,888	240	27,893	81,528			109,661	50,000		1,147,549	122,799	1,270,348
SCO	T																		
	BELLE PLAINE	806	38,577	22,982	76,348		16,709	154,616									154,616		154,616
	BLAKELEY	496	18,279	15,549	58,017		5,985	97,830									97,830		97,830
	CEDAR LAKE	2,197	55,385	48,591	123,184			227,160			53,956			53,956			281,116		281,116
	CREDIT RIVER	3,895	181,032		239,881	72,213	12,516	505,642	14,312		6,500			20,812	93,600	18,713	638,767	61,687	700,454
	HELENA	1,440	48,055	27,292	78,354		3,321	157,022			31,215			31,215			188,237		188,237
	JACKSON	1,361	22,366	16,569	8,180		34,376	81,491			56,021			56,021			137,512		137,512
	LOUISVILLE	1,359	44,347	24,507	64,909		4,926	138,689									138,689		138,689
	NEW MARKET	3,057	98,782	156,071	237,376		3,171	495,400									495,400	999,000	1,494,400
	SAND CREEK	1,551	24,826	36,572	100,764		1,323	163,485			22,868			22,868			186,353		186,353
<u> </u>	SPRING LAKE	3,681	75,902	67,166	186,927	11,513	64,720	406,228	2,659		224,457			227,116	1,338,000	92,044	2,063,388	7,024	2,070,412
18	ST. LAWRENCE	472	197,785	14,959	24,979		5,481	243,204	31,531		24,859			56,390			299,594		299,594
	County Total	20,315	805,336	430,258	1,198,919	83,726	152,528	2,670,767	48,502		419,876			468,378	1,431,600	110,757	4,681,502	1,067,71	5,749,213
SHE	RBURNE																		
	BALDWIN	4,672	177,130	61,180	105,410		98,312	442,032	1,693		98,543			100,236		596	542,864		542,864
	BECKER	3,605	44,801	26,942	221,278		18,881	311,902			41,691			41,691	36,000	10,067	399,660		399,660
	BIG LAKE	6,785	162,531	60,648	174,063		51,287	448,529			192,988		167,686	360,674			809,203		809,203
	BLUE HILL [1]	762																	
	CLEAR LAKE	1,630	56,158	21,257	88,273			165,688			37,407			37,407			203,095		203,095
	HAVEN	2,024	58,454	2,000	110,807		3,272	174,533									174,533		174,533
	LIVONIA	3,917	278,287	96,761	65,579		26,112	466,739			73,570			73,570	8,487		548,796	202,891	751,687
	ORROCK	2,764	51,673	49,258	104,375		33,998	239,304			368,231			368,231			607,535		607,535
	PALMER	2,414	33,293	26,919	57,662		34,292	152,166	19,744		10,494		6,011	36,249			188,415		188,415
	SANTIAGO [1]	1,555																	
	County Total	30,128	862,327	344,965	927,447		266,154	2,400,893	21,437		822,924		173,697	1,018,058	44,487	10,663	3,474,101	202,891	3,676,992
SIBL	EY																		
	ALFSBORG	356	7,371	3,218	39,216		17,944	67,749					3,284	3,284			71,033		71,033
	ARLINGTON	562	14,453	14,106	84,695		408	113,662									113,662		113,662
	BISMARCK	376	14,560	5,053	88,626		23	108,262									108,262		108,262
	CORNISH	267	12,905	4,628	46,736		616	64,885									64,885		64,885
	DRYDEN	280	15,182	5,396	50,414		2,251	73,243			6,828			6,828			80,071		80,071

			Cur	rent Expe	enditures	5		_	С	apital Out	lay							Total
Name of Town	Рор	General • Governmen	nt Fire	Road and Bridge	Water and Sewer	All Other*	Total Current Expenditures	General Government	Fire	Road and Bridge	Water and Sewer	All Other*	Total Capital Outlay	Principal Payments	Interest Payments	Total Expenditures	Transfers Out	Total Expenditures and Transfers
FAXON	59	8 22,757	16,327	36,404		6,841	82,329									82,329		82,329
GRAFTON	25	9 14,061	6,777	62,405		10,967	94,210									94,210		94,210
GREEN ISLE	55	6 14,990	15,117	67,341			97,448		8,173				8,173			105,621		105,621
HENDERSON	70	0 13,957	9,039	90,322		3,597	116,915									116,915		116,915
JESSENLAND	48	1 19,610	6,450	54,035		15,156	95,251									95,251		95,251
KELSO	35	7 29,325	3,192	41,331			73,848									73,848		73,848
MOLTKE	33	7 9,683	5,278	71,917			86,878			21,498			21,498			108,376		108,376
NEW AUBURN	46	4 11,733	17,788	49,891			79,412									79,412		79,412
SEVERANCE	34	3 10,929	4,977	62,033		5,418	83,357			3,672			3,672			87,029		87,029
SIBLEY	35	3 13,403	2,520	55,396		554	71,873			5,836		2,500	8,336			80,209		80,209
TRANSIT	32	4 18,884	3,860	34,454		228	57,426	100		6,903		190	7,193			64,619		64,619
WASHINGTON LA	AKE 50	6 12,793	19,901	69,283		8,199	110,176			6,692			6,692			116,868		116,868
County Tota	l 7,	19 256,596	143,627	1,004,499		72,202	1,476,924	100	8,173	51,429		5,974	65,676			1,542,600		1,542,600
ST. LOUIS																		
ALANGO	30	1 11,339	3,090	1,424		5,124	20,977									20,977		20,977
ALBORN	39	9 24,186	20,414	13,589		23,786	81,975	2,721		2,728			5,449			87,424		87,424
ALDEN	19	8 7,196	6,825	8,565			22,586									22,586		22,586
ANGORA	27	7 7,837	3,510	193		2,739	14,279									14,279		14,279
ARROWHEAD	23	2 22,649	16,269	14,756			53,674	27,307	6,222				33,529			87,203	1,000	88,203
AULT	12	5 15,355	2,500	1,402			19,257			2,500			2,500			21,757	2,500	24,257
BALKAN	81	1 367,892	27,360	280,034			675,286	10,530		5,832			16,362			691,648		691,648
BASSETT	4	5 25,592	2,500	2,136			30,228									30,228		30,228
BEATTY	43	4 40,359	4,220	72,219		148,188	264,986	4,201					4,201			269,187		269,187
BIWABIK	91	1 77,555	27,689	302,159		99,135	506,538		58,396	61,715		1,469	121,580			628,118	16,800	644,918
BREITUNG	60	2 106,434	37,859	83,689		181,561	409,543	8,605	4,135	50,700	66,115	98,447	228,002	35,992	14,458	687,995		687,995
BREVATOR	1,22	6 22,028	27,841	40,892		1,723	92,484	10,494					10,494			102,978		102,978
CAMP 5	2	1 8,514		822			9,336									9,336		9,336
CANOSIA	1,99	8 92,547		91,667		77,010	261,224	34,820		148,778	483,519		667,117	134,677	31,274	1,094,292	22,000	1,116,292
CEDAR VALLEY	23	2 16,553	5,947	13,062		577	36,139									36,139		36,139
CHERRY	91	5 21,201	15,985			10,419	47,605	4,277	5,639			5,346	15,262			62,867		62,867
CLINTON [1]	1,03																	
COLVIN	35		33,400	9,381		20,779	89,137									89,137		89,137
COTTON	50		69,069	38,215		262,633	421,231									421,231	73,216	494,447
CULVER	28		9,872	1,374		6,520	32,503			3,872			3,872			36,375		36,375
DULUTH	1,72		30,417	110,751		36,390	292,684	2,129	20,103			3,982	26,214			318,898		318,898
EAGLES NEST	16		17,635	19,246		2,487	73,102	2,131	9,526				11,657			84,759	7,418	92,177
ELLSBURG	17	,	22,538	13,040		3,466	77,557	14,890	13,556	807			29,253			106,810		106,810

Name of mode Name of mode<				Cur	rent Expe	enditures	5			C	apital Out	lay							
BABRANSS 94 10.01 1 10.02 1 <	Name of Town	Pop.		Fire	and	and		Current		Fire	and	and		Capital	-				Total Expenditures and Transfers
FARRAMNES 68 64.892 64.90 <	ELMER	165	6,590	11,177			935	18,702									18,702		18,702
FXYL 1986 64.942 64.71 12.279 24.34 64.94 198.74 198.74 0.2.01 <td>EMBARRASS</td> <td>691</td> <td>120,475</td> <td>15,330</td> <td>10,713</td> <td></td> <td>83,401</td> <td>229,919</td> <td>13,512</td> <td></td> <td></td> <td></td> <td>355</td> <td>13,867</td> <td></td> <td></td> <td>243,786</td> <td>36,871</td> <td>280,657</td>	EMBARRASS	691	120,475	15,330	10,713		83,401	229,919	13,512				355	13,867			243,786	36,871	280,657
PELD 99 15.8 4.30 1.40 2.715 3.450 1.41 2.5.85 1.40 1.40 1.40 2.5.85 1.40 1.40 1.40 1.40 2.5.85 1.40	FAIRBANKS	68	18,644	6,893	10,038			35,575									35,575	13,125	48,700
IPNELAXES 145 1457 7.443 7.443 7.22 7.443 7.22 7.444 7.	FAYAL	1,906	164,982	48,471	132,799	215,362	49,154	610,768				138,570	34,864	173,434	83,761	77,491	945,454	402,249	1,347,703
IPLODIWODD 132 1339 1239 2,91 2,91 2,91 1,01 1,01 1,01 1,01 2,01,01 1,01 2,01,01 1,01 2,01,01 1,01 2,01,01 1,01 2,01,01 1,01 2,01,01 1,01 2,01,01 1,01 2,01,01 1,01 2,01,01 1,01 2,01,01 1,01 2,01,01 1,01 2,01,01 1,01 2,01,01 1,01 2,01,01 1,01 2,01,01 1,01 2,01,01 1,01 2,01,01 1,01 2,01,01 1,01 2,01,01 1,01	FIELD	391	15,245	4,330	1,846		2,915	24,336									24,336		24,336
PREDENSERG 1.15 9.4909 9.452 6.199 - 2.617 2.7252 4.44 - - - 2.5405 2.930 - 2.4710 - 2.4710 - 2.4710 - 2.4710 - 2.4710 - 2.4710 - 2.4710 - 2.4710 - 2.4710 - 2.4710 - 2.4710 - 2.4710 - 2.4710 - 2.4710 - 2.4710 - 2.4710 - 2.4710 - 2.4720 1.571 2.4710 - 2.4720 1.711 1.93 - 2.4720 1.711 1.93 - 2.4720 1.711 1.93 - - - - - 1.930 1.	FINE LAKES	145	24,967	16,372	7,443			48,782			25,815			25,815			74,597		74,597
FENCH 34 74.01 23.33 15.35 47 27.68 141.40 54.12 9.73 64.135 20.6255 20.6557 20.6557 20.6557 20.6557 20.65577 20.65577 20.65577 20.65577 20.65577 20.65577 20.65577 20.65577 20.65577 20.65577 20.65777 20.75777 20.75777 20.75787 20.75777 20.75	FLOODWOOD	325	13,336	12,599	2,981		343	29,259									29,259		29,259
GNEEN 14.6 44.07 93.65 31.78 - 20.93 3.423 - - - - - 3.423 6.559 - 20.03 5.75 20.09 27.37 3.124 3.73.68 5.79 3.74.68 5.79 - 6.73.88 - - 0.73.88 - - 0.73.88 0.73.8	FREDENBERG	1,156	94,990	34,527	61,598		26,137	217,252	4,444				25,405	29,849			247,101		247,101
GRAND LAKE 2.621 44.77 63.19 70.90 - 28.295 210.90 278 127.433 - - 24.937 372.66 90.90 - 633.88 - 633.88 - 2002 131.715 82.46 - - - - 33.90 1 21.92 54 34.93 57.20 21.08 37.200 21.08 37.200 21.00 31.09 21.98 -	FRENCH	354	74,612	23,393	15,355	472	27,658	141,490	54,412	9,723				64,135			205,625		205,625
GREAT SCOTT 423 81.533 8.724 38.555 2.902 131.15 8.244 8.244 1.99.79 1.99.79 1.99 1.99.79 1.99	GNESEN	1,468	41,073	39,365	31,178		26,037	137,653	3,423					3,423	65,859		206,935		206,935
GREENWOOD 498 16,367 57.20 21,401	GRAND LAKE	2,621	48,777	63,119	70,769		28,295	210,960	278	127,453			244,937	372,668	50,190		633,818		633,818
HALDEN 154 15,77 10,958 3,469 3,069 21,998 21,998 53,067	GREAT SCOTT	423	81,533	8,724	38,556		2,902	131,715	8,264					8,264			139,979		139,979
NDUSTRIAL 628 44,871 28,000 16,844 89,715	GREENWOOD	905	163,367	57,200	21,601		239,949	482,117	193		2,232		11,653	14,078	14,495	1,505	512,195	27,925	540,120
KELSEY 141 5,400 6,165 3,444 1,523 16,612 <	HALDEN	154	16,775	10,658	3,636			31,069	21,998					21,998			53,067		53,067
KUGLER 200 15,514 3,419 77 1.660 21,350 </td <td>INDUSTRIAL</td> <td>628</td> <td>44,871</td> <td>28,000</td> <td>16,844</td> <td></td> <td></td> <td>89,715</td> <td></td> <td></td> <td></td> <td></td> <td></td> <td></td> <td></td> <td></td> <td>89,715</td> <td></td> <td>89,715</td>	INDUSTRIAL	628	44,871	28,000	16,844			89,715									89,715		89,715
LAKEWOOD 2.013 76.948 99.084 17.143 65.113 197.388 51.155 51.155 10.000 2.183 260.726 57.97 260 LAVELL 363 38.899 9.715 2.350 700 51.64 137.853 7000 144.853 80.000 5.408 281.920 2.84 LIDDEK GROVE 441 44.97 34.19 9.79 5.078 12.544	KELSEY	141	5,480	6,165	3,444		1,523	16,612									16,612		16,612
LAVELL 363 38,899 9,715 2,350 700 51,664 137,853 7,000 144,853 80,000 5,603 281,920 28 LEIDING 452 33,265 16,252 20,192 5,489 11,616	KUGLER	200	15,514	3,419	757		1,660	21,350									21,350		21,350
LEIDING 452 33,265 16,225 20,192 20,466 71,728 <th.< td=""><td>LAKEWOOD</td><td>2,013</td><td>76,048</td><td>39,084</td><td>17,143</td><td></td><td>65,113</td><td>197,388</td><td></td><td></td><td>51,155</td><td></td><td></td><td>51,155</td><td>10,000</td><td>2,183</td><td>260,726</td><td>5,971</td><td>266,697</td></th.<>	LAKEWOOD	2,013	76,048	39,084	17,143		65,113	197,388			51,155			51,155	10,000	2,183	260,726	5,971	266,697
LINDEN GROVE 141 9.979 1.530 5.489 16.616	LAVELL	363	38,899	9,715	2,350		700	51,664	137,853	7,000				144,853	80,000	5,403	281,920		281,920
MCDAVITT 487 44.97 34.17 9.790 36.978 125.944 1.094 7.198 12.754 138.698 127.900 226 MEADOWLANDS 315 16.687 17.357 12.611 1.212 47.867	LEIDING	452	33,265	16,225	20,192		2,046	71,728									71,728		71,728
MEADOWLANDS 315 16,667 17,37 12,611 12,12 47,867 47,867 3,711 5 MIDWAY 1,479 47,928 21,690 45,562 3,110 20,900 139,190 47,867 3,711 5 MORCOM 115 15,011 1,723 313 525 17,572 <	LINDEN GROVE	141	9,597	1,530			5,489	16,616									16,616		16,616
MIDWAY 1,479 47,928 21,690 45,562 3,110 20,900 139,190 20,000 132,290 17,2480 17 MORCOM 115 15,011 1,723 313 525 17,572	MCDAVITT	487	44,997	34,179	9,790		36,978	125,944	1,094		4,462		7,198	12,754			138,698	127,900	266,598
MORCOM 11 1,223 3,13 5,25 17,572 17,572 195,227 195,227 195,227 195,227 195,227 195,227 195,227 195,227 195,227 195,227 195,227 195,227 195,227 195,227 195,227 195,227 195,227 <	MEADOWLANDS	315	16,687	17,357	12,611		1,212	47,867									47,867	3,711	51,578
MORSE 1,229 74,958 40,059 40,599 24,701 189,227 6,000 6,000 195,227 195,227	MIDWAY	1,479	47,928	21,690	45,562	3,110	20,900	139,190							20,000	13,290	172,480		172,480
NESS 60 6,583 4,539 1,500 12,622 5,078 5,078 5,078 5,078 5,078 5,078 5,078 5,078 27,655 5,000 33 NORMANNA 637 16,192 10,973 7,388 41,539 3,904 164 41,688 44,667 15,100 6 NORTHLAND [1] 161 45,607 15,100 6 NORTHLAND [1] 161 <	MORCOM	115	15,011	1,723	313		525	17,572									17,572		17,572
NEW INDEPENDENCE 272 17,712 4,535 30 22,577 5,078 5,078 27,075 5,078 27,075 5,078 5,078 5,078 5,078 27,055 5,000 3 NORMANNA 637 16,192 10,973 7,388 41,539 3,904 164 4,068 45,07 15,100 6 NORTH STAR 203 15,774 24,788 977 4,068 45,607 15,100 6 NORTH STAR 203 15,774 24,788 977 4,068 4,507 15,100 6	MORSE	1,229	74,958	49,059	40,509		24,701	189,227			6,000			6,000			195,227		195,227
NORMANNA 637 16,192 10,973 7,388 34,553 200 1,618 1,818 36,371 4,068 4,068 4,068	NESS	60	6,583	4,539			1,500	12,622									12,622		12,622
NORTH STAR 203 15,774 24,788 977 41,539 3,904 164 4,068 4,067 15,100 6 NORTH LAND [1] 161 <td< td=""><td>NEW INDEPENDENCE</td><td>272</td><td></td><td>17,712</td><td>4,535</td><td></td><td>330</td><td>22,577</td><td></td><td></td><td>5,078</td><td></td><td></td><td>5,078</td><td></td><td></td><td>27,655</td><td>5,000</td><td>32,655</td></td<>	NEW INDEPENDENCE	272		17,712	4,535		330	22,577			5,078			5,078			27,655	5,000	32,655
NORTHLAND [1] 161 <td>NORMANNA</td> <td>637</td> <td>16,192</td> <td>10,973</td> <td>7,388</td> <td></td> <td></td> <td>34,553</td> <td>200</td> <td>1,618</td> <td></td> <td></td> <td></td> <td>1,818</td> <td></td> <td></td> <td>36,371</td> <td></td> <td>36,371</td>	NORMANNA	637	16,192	10,973	7,388			34,553	200	1,618				1,818			36,371		36,371
OWENS 270 6,369 3,220 1,385 3,156 14,130 14,130 13 35,051 14,130 14,130 14,130 </td <td>NORTH STAR</td> <td>203</td> <td>15,774</td> <td>24,788</td> <td>977</td> <td></td> <td></td> <td>41,539</td> <td>3,904</td> <td>164</td> <td></td> <td></td> <td></td> <td>4,068</td> <td></td> <td></td> <td>45,607</td> <td>15,100</td> <td>60,707</td>	NORTH STAR	203	15,774	24,788	977			41,539	3,904	164				4,068			45,607	15,100	60,707
PEQUAYWAN 133 8,507 18,872 385 27,764 5,044 174 32,982 33 PIKE 492 18,631 23,373 5,612 2,274 49,890 5,044 174 32,982 33 PIKE 492 18,631 23,373 5,612 2,274 49,890 16,911 16,911 16,911 16,911 4,660 4,660 4,660 4,6289 1.79 22,93	NORTHLAND [1]	161																	
PIKE 492 18,631 23,373 5,612 2,274 49,890 49,890 21,575 7 PORTAGE 177 16,370 10,000 35,767 3,380 65,517 16,911 16,911 16,911 82,428 8 PRAIRIE LAKE 51 14,254 2,217 834 974 18,279 4,660 4,660 22,939 2 RICE LAKE 4,139 273,519 56,719 163,834 147,869 81,148 723,089 3,202 524,471 527,673 418,834 76,527 1,746,123 46,289 1,79 SANDY 382 19,080 8,679 241 36,800 4,179 4,179 40,979 40,979 40,979 40,979 40,979	OWENS	270	6,369	3,220	1,385		3,156	14,130									14,130		14,130
PIKE 492 18,631 23,373 5,612 2,274 49,890 49,890 21,575 7 PORTAGE 177 16,370 10,000 35,767 3,380 65,517 16,911 16,911 16,911 82,428 8 PRAIRIE LAKE 51 14,254 2,217 834 974 18,279 4,660 4,660 22,939 2 RICE LAKE 4,139 273,519 56,719 163,834 147,869 81,148 723,089 3,202 524,471 527,673 418,834 76,527 1,746,123 46,289 1,79 SANDY 382 19,080 8,679 241 36,800 4,179 4,179 40,979 40,979 40,979 40,979 40,979	PEQUAYWAN	133													5,044	174			32,982
PORTAGE 177 16,370 10,000 35,767 3,380 65,517 16,911 16,911 82,428 16,911 4,660 22,939 22,939 23,938 179 23,202 524,471	-	492			5,612		2,274										49,890	21,575	71,465
PRAIRIE LAKE 51 14,254 2,217 834 974 18,279 4,660 4,660 22,939 2 RICE LAKE 4,139 273,519 56,719 163,834 147,869 81,148 723,089 3,202 524,471 527,673 418,834 76,527 1,746,123 46,289 1,79 SANDY 382 19,080 8,800 8,679 241 36,800 4,179 4,179 40,979 40,979 40,979 40,979 40,979 40,979 40,979 40,979 <							,				16,911			16,911					82,428
RICE LAKE 4,139 273,519 56,719 163,834 147,869 81,148 723,089 3,202 524,471 527,673 418,834 76,527 1,746,123 46,289 1,79 SANDY 382 19,080 8,800 8,679 241 36,800 4,179 4,179 40,979 40,979 40,979 40,979 40,979 40,979<																			22,939
SANDY 382 19,080 8,800 8,679 241 36,800 4,179 4,179 40,979 40,979 40,979 40,979						147,869				3,202					418,834	76,527		46,289	1,792,412
						.,	- , -		4,179						- ,				40,979
SOLWAY 1.842 54.034 70.687 31.769 50.000 206.490 965 33.589 815 966 36.335 242.825 24	SOLWAY	1,842	54,034	70,687	31,769		50,000	206,490	965	33,589	815		966	36,335			242,825		242,825

				Cur	rent Expe	nditure	5			С	apital Ou	tlay							Total
	Name of Town	Pop.	General Government	Fire	Road and Bridge	Water and Sewer	All Other*	Total Current Expenditures	General Government	Fire	Road and Bridge	Water and Sewer	All Other*	Total Capital Outlay	Principal Payments	Interest Payments	Total Expenditures	Transfers Out	Expenditures
	STONEY BROOK	266	8,724	3,930	3,880			16,534									16,534		16,534
	STURGEON	116	30,388	2,500	352			33,240			1,751			1,751			34,991		34,991
	TOIVOLA	196	15,262	19,624	8,403		5,036	48,325					938	938			49,263	915	50,178
	VAN BUREN	175	15,180	4,015	14,921			34,116									34,116		34,116
	VERMILION LAKE	326	22,617	14,356	3,589		2,757	43,319	20,704	9,446				30,150			73,469	15,478	88,947
	WAASA	304	23,209	6,384	4,028			33,621					916	916			34,537	5,000	39,537
	WHITE	1,627	275,615	27,712	763,952	16,386	337,327	1,420,992	8,427	8,389	196,609	350,386	32,164	595,975	61,450	39,850	2,118,267	220,557	2,338,824
	WILLOW VALLEY	139	11,025	1,476	3,407		1,915	17,823									17,823		17,823
	WUORI	563	68,312	13,985	9,202		11,318	102,817	40,385					40,385			143,202		143,202
	County Total	43,930	3,374,504	1,311,126	2,769,543	383,199	2,032,466	9,870,838	446,340	318,161	1,116,891	1,038,590	468,640	3,388,622	980,302	262,155	14,501,917	1,070,60	15,572,517
STE.	ARNS																		
	ALBANY [1]	884																	
	ASHLEY	244	11,765	5,120	38,403			55,288									55,288		55,288
1	AVON	2,132	32,468	38,358	145,129		1,120	217,075			90,932			90,932			308,007		308,007
21	BROCKWAY	2,551	34,213	39,283	156,138	241,936		471,570			459,227			459,227			930,797		930,797
	COLLEGEVILLE	3,516	51,847	49,549	19,500		222	121,118			208,444			208,444	180,000	4,654	514,216		514,216
	CROW LAKE	345	7,906	11,202	29,680			48,788			16,800			16,800			65,588		65,588
	CROW RIVER	352	9,713	13,840	48,207			71,760									71,760		71,760
	EDEN LAKE	1,526	41,228	46,306	97,255			184,789			10,773			10,773	45,000	12,512	253,074		253,074
	FAIR HAVEN	1,458	63,133	45,682	67,486		25,214	201,515			80,148			80,148	37,789	7,927	327,379		327,379
	FARMING	875	17,370	17,631	55,755		18,792	109,548			303,670			303,670			413,218		413,218
	GETTY	405	13,288	10,332	57,915			81,535									81,535		81,535
	GROVE	505	20,379	8,195	54,314		2,254	85,142									85,142		85,142
	HOLDING	1,147	39,776	20,077	50,121		12,409	122,383			243,916			243,916			366,299		366,299
	KRAIN	901	17,201	14,026	25,972		51,203	108,402									108,402		108,402
	LAKE GEORGE	371	15,944	6,107	19,993		1,724	43,768									43,768		43,768
	LAKE HENRY	330	15,057	16,284	29,615		9,432	70,388		7,532	134,198			141,730			212,118		212,118
	LE SAUK	1,880	65,123	25,625	69,544		10,834	171,126		8,011	46,841			54,852			225,978		225,978
	LUXEMBURG	689	16,848	25,207	96,886		5,850	144,791	200	7,559	73,702			81,461			226,252		226,252
	LYNDEN	1,919	111,707	38,558	120,917		9,946	281,128	200		49,269			49,269	13,927	3,281	347,605		347,605
	MAINE PRAIRIE	1,919	46,772	56,265	153,516		9,940 9,358	265,911			49,209 85,900			49,209 85,900	6,000	2,856	360,667		360,667
	MELROSE	772	19,538	14,927	37,350		9,558	71,815			35,900			35,900	0,000	2,830	107,792		107,792
		986			<i>,</i>														
	MILLWOOD		31,515	26,710	29,186			87,411			333,492			333,492	23,567	1,827	446,297		446,297
	MUNSON	1,351	55,133	32,615	67,913			155,661			203,260			203,260			358,921		358,921
	NORTH FORK	253	11,108	7,476	59,842		298	78,724									78,724		78,724
	OAK	608	25,842	11,319	54,949			92,110			19,364			19,364			111,474		111,474
	PAYNESVILLE	1,376	89,286	39,982	56,250		72,338	257,856			259,138			259,138			516,994		516,994

				Cur	rent Expe	nditures				Ca	apital Out	lay							Total
	Name of Town	Pop.	General Government	Fire	Road and Bridge	Water and Sewer	All Other*	Total Current Expenditures	General Government	Fire	Road and Bridge	Water and Sewer	All Other*	Total Capital Outlay		Interest Payments	Total Expenditures	Transfers Out	Total Expenditures and Transfers
	RAYMOND	255	14,012	8,334	32,887		1,360	56,593			10,720			10,720			67,313		67,313
	ROCKVILLE	1,254	31,573	40,886	76,203		12,017	160,679	3,552		291,093		2,961	297,606	24,540		482,825		482,825
	SAUK CENTRE	996	31,342	22,039	89,223		4,008	146,612			32,690			32,690			179,302		179,302
	SPRING HILL	438	19,499	9,847	50,293			79,639			22,989			22,989			102,628		102,628
	ST. JOSEPH	2,449	79,931	99,512	235,706		22,121	437,270	5,509					5,509			442,779		442,779
	ST. MARTIN	472	14,267	10,279	46,806			71,352			29,936			29,936			101,288		101,288
	ST. WENDEL	2,313	41,977	51,314	315,225			408,516									408,516		408,516
	WAKEFIELD	3,103	44,085	52,530	162,460		87,000	346,075		30,000	59,430		13,500	102,930			449,005		449,005
	ZION	388	29,643	12,672	80,493		3,369	126,177			8,909			8,909			135,086		135,086
	County Total	40,730	1,170,489	928,089	2,731,132	241,936	360,869	5,432,515	9,261	53,102	3,110,818		16,461	3,189,642	330,823	33,057	8,986,037		8,986,037
STER	ELE																		
	AURORA	625	3,909	6,692	57,361		169,050	237,012									237,012		237,012
	BERLIN	508	22,436	13,656	63,349		1,674	101,115									101,115		101,115
-	BLOOMING PRAIRIE	519	11,009	3,450	71,586		1,250	87,295									87,295		87,295
2	CLINTON FALLS	452	14,111	8,620	46,857			69,588			20,704			20,704			90,292		90,292
	DEERFIELD	693	13,757	4,964	39,155		1,260	59,136			19,030			19,030			78,166		78,166
	HAVANA	607	16,014	13,800	97,796		1,704	129,314			·						129,314		129,314
	LEMOND	510	10,397	9,701	27,333		12,953	60,384			5,269			5,269			65,653		65,653
	MEDFORD	681	11,705		54,406		3,007	69,118	20,000		52,814			72,814			141,932		141,932
	MERIDEN	631	15,649	15,384	57,280			88,313							48,090	2,660	139,063		139,063
	MERTON	380	9,166	11,848	44,704		1,578	67,296			449			449			67,745		67,745
	OWATONNA	771	25,355	14,384	57,740			97,479									97,479		97,479
	SOMERSET	847	10,595	15,881	62,063		1,220	89,759			3,321			3,321			93,080		93,080
	SUMMIT	515	13,643	11,199	73,472		529	98,843									98,843		98,843
	County Total	7,739	177,746	129,579	753,102		194,225	1,254,652	20,000		101,587			121,587	48,090	2,660	1,426,989		1,426,989
STEV	VENS																		
	BAKER	265	11,753	2,500	6,330			20,583			31,128			31,128			51,711		51,711
	DARNEN	325	4,713	6,302	32,210		896	44,121									44,121		44,121
	DONNELLY	113	7,922	3,420	20,662		52	32,056									32,056		32,056
	ELDORADO	109	7,733	3,005	31,667		746	43,151			6,293			6,293			49,444		49,444
	EVERGLADE	128	7,184	2,500	43,150		753	53,587									53,587		53,587
	FRAMNAS	318	9,333	5,261	35,376		25	49,995									49,995		49,995
	HODGES	264	10,811	6,099	35,370		2,988	55,368			549			549			55,917		55,917
	HORTON	210	1,325	4,892	25,858		4,158	36,233			163,005			163,005			199,238		199,238
	MOORE	252	8,297	4,724	20,000		.,150	50,255			100,000			100,000			.,,,,,,,,,,,,,,,,,,,,,,,,,,,,,,,,,,,,,,		.,,,,,,,,,,,,,,,,,,,,,,,,,,,,,,,,,,,,,,

				Cur	rent Expe	nditures				С	apital Out	lay							Total
	Name of Town	Pop.	General Government	Fire	Road and Bridge	Water and Sewer	All Other*	Total Current Expenditures	General Government	Fire	Road and Bridge	Water and Sewer	All Other*	Total Capital Outlay	Principal Payments	Interest Payments	Total Expenditures	Transfers Out	Expenditures
	MORRIS	574	8,056	6,564	20,564		3,342	38,526			13,042			13,042			51,568		51,568
	PEPPERTON	148	14,570	3,160	9,223		2,010	28,963			17,678			17,678			46,641		46,641
	RENDSVILLE	177	11,577	3,420	45,353		2,490	62,840									62,840		62,840
	SCOTT	150	10,275	2,500	29,218			41,993			4,624			4,624			46,617		46,617
	STEVENS	82	9,262	2,500	28,083			39,845									39,845		39,845
	SWAN LAKE	210	7,462	4,148	23,677		1,098	36,385			8,791			8,791			45,176		45,176
	SYNNES	104	4,900	3,401	31,228			39,529			13,535			13,535	6,610		59,674	44,500	104,174
	County Total	3,429	135,173	64,396	469,066		18,668	687,303			283,231			283,231	6,610		977,144	44,500	1,021,644
SWIF	т																		
	APPLETON	232	6,590	2,000	34,154			42,744									42,744		42,744
	BENSON	367	10,035	3,921	32,881			46,837									46,837		46,837
	CAMP LAKE	222	18,128	3,227	27,524			48,879			1,992			1,992			50,871		50,871
	CASHEL	143	12,752	3,319	37,653		268	53,992			4,052			4,052			58,044		58,044
<u></u>	CLONTARF	80	12,524	4,965	21,820		2,684	41,993									41,993		41,993
23	DUBLIN	156	7,986	3,240	37,401		1,358	49,985			13,688			13,688	3,306		66,979		66,979
	EDISON	131	10,873	2,750	39,236		824	53,683			13,589			13,589	3,000	18	70,290		70,290
	FAIRFIELD	169	11,437	2,000	49,845		345	63,627									63,627		63,627
	HAYES	221	7,247	2,854	60,479		1,907	72,487									72,487		72,487
	HEGBERT	118	8,731	2,000	49,737		198	60,666									60,666		60,666
	KERKHOVEN	286	11,656	2,056	26,043		29,796	69,551									69,551		69,551
	KILDARE	192	10,260	3,760	42,594			56,614									56,614		56,614
	MARYSLAND	102	10,592	6,171	47,489		446	64,698							11,160	134	75,992		75,992
	MOYER [1]	125																	
	PILLSBURY	306	6,379	3,150	39,684		2,782	51,995									51,995		51,995
	SHIBLE	115	9,245	2,000	28,069		559	39,873									39,873		39,873
	SIX MILE GROVE	171	16,759	5,770	21,801		13,091	57,421									57,421		57,421
	SWENODA	159	9,250	3,305	40,192		300	53,047									53,047		53,047
	TARA	121	9,484	4,046	34,729		801	49,060									49,060		49,060
	TORNING	505	15,261	10,082	62,437		2,278	90,058									90,058		90,058
	WEST BANK	200	12,779	3,516	48,798			65,093									65,093		65,093
	County Total	4,121	217,968	74,132	782,566		57,637	1,132,303			33,321			33,321	17,466	152	1,183,242		1,183,242
TOD	D																		
	BARTLETT	348	7,294	5,582	35,342			48,218			10,228			10,228			58,446		58,446
	BERTHA	397	11,680	4,068	78,196		1,150	95,094									95,094		95,094
	BIRCHDALE	814	36,022	18,568	40,185		18,092	112,867			23,340			23,340	100,518	14,494	251,219		251,219

				Cur	rent Expe	nditures				C	apital Out	lay							
	Name of Town	Рор.	General Government	Fire	Road and Bridge	Water and Sewer	All Other*	Total Current Expenditures	General Government	Fire	Road and Bridge	Water and Sewer	All Other*	Total Capital Outlay	Principal Payments	Interest Payments	Total Expenditures	Transfers Out	Total Expenditures and Transfers
	BRUCE	564	27,117	5,264	21,167		822	54,370			76,947			76,947	7,895	1,994	141,206		141,206
	BURLEENE	365	14,099	3,340	44,531		3,147	65,117			2,652			2,652			67,769		67,769
	BURNHAMVILLE	751	14,407	11,208	46,009		15,731	87,355			9,257			9,257			96,612	1,750	98,362
	EAGLE VALLEY	570	7,271	5,462	66,029		74	78,836			42,332			42,332			121,168		121,168
	FAWN LAKE	440	27,735	10,684	52,699		19,789	110,907							30,000	2,108	143,015		143,015
	GERMANIA	474	14,329	4,059	70,746		1,185	90,319									90,319		90,319
	GORDON	545	11,109	9,599	52,460		860	74,028								2,100	76,128		76,128
	GREY EAGLE	663	33,270	8,993	323,860		80,249	446,372	300				8,445	8,745	11,957	1,627	468,701		468,701
	HARTFORD	677	12,724	11,812	44,180		780	69,496			35,654			35,654			105,150		105,150
	IONA	416	20,588	4,945	71,660			97,193			10,652			10,652			107,845		107,845
	KANDOTA	679	24,014	13,558	28,055		103	65,730									65,730		65,730
	LESLIE	690	19,781	12,164	12,965		728	45,638			49,802			49,802			95,440		95,440
	LITTLE ELK	340	11,754	3,896	59,032		9,573	84,255									84,255		84,255
	LITTLE SAUK [1]	769																	
	LONG PRAIRIE	823	17,473	10,265	25,124		13,710	66,572			20,188		4,580	24,768			91,340		91,340
124	MORAN	515	12,655	9,426	64,668		6,555	93,304			11,130			11,130			104,434		104,434
4	REYNOLDS	688	12,371	6,590	50,379		5,305	74,645			8,849		7,998	16,847			91,492	2,000	93,492
	ROUND PRAIRIE	692	10,031	7,283	64,787		7,136	89,237		4,965			783	5,748			94,985	2,000	96,985
	STAPLES	622	17,892	9,696	105,493		2,571	135,652									135,652		135,652
	STOWE PRAIRIE	529	14,517	8,168	88,890		730	112,305									112,305		112,305
	TURTLE CREEK	323	18,823	5,628	48,197			72,648			9,036			9,036			81,684		81,684
	VILLARD	592	40,810	9,580	152,729		1,071	204,190	746				321	1,067		8,693	213,950	8,000	221,950
	WARD	471	9,902	5,627	30,898		1,578	48,005			20,278			20,278			68,283		68,283
	WEST UNION	312	10,262	4,833	32,803			47,898			15,137			15,137			63,035		63,035
	WYKEHAM	436	11,569	3,584	54,710			69,863			10,130			10,130			79,993		79,993
	County Total	15,505	469,499	213,882	1,765,794		190,939	2,640,114	1,046	4,965	355,612		22,127	383,750	150,370	31,016	3,205,250	13,750	3,219,000
TRA	VERSE																		
	ARTHUR	109	7,510	6,664	14,156			28,330									28,330		28,330
	CLIFTON	92	6,405	3,094	9,934		253	19,686			545			545			20,231		20,231
	CROKE	84	3,976	2,813	12,476		685	19,950									19,950		19,950
	DOLLYMOUNT	83	5,230	2,501	8,900			16,631			2,132			2,132			18,763		18,763
	FOLSOM	149	6,346	1,547	10,693		6,419	25,005									25,005		25,005
	LAKE VALLEY	276	4,314	4,951	29,303		772	39,340			2,785			2,785			42,125		42,125
	LEONARDSVILLE	150	5,209	2,092	12,115		2,156	21,572									21,572		21,572
	MONSON	162	8,455	4,566	23,415		2,396	38,832									38,832		38,832
	PARNELL	62	4,423	2,096	8,206			14,725	1,475					1,475			16,200		16,200
	REDPATH	35	3,055	2,456	11,962		1,233	18,706									18,706		18,706

124

				Cur	rent Expe	nditures				Ca	apital Out	lay							Total
	Name of Town	Pop.	General Government	Fire	Road and Bridge	Water and Sewer	All Other*	Total Current Expenditures	General Government	Fire	Road and Bridge	Water and Sewer	All Other*	Total Capital Outlay	Principal Payments	Interest Payments	Total Expenditures	Transfers Out	Expenditures
	TARA	126	6,304	1,884	11,625		400	20,213									20,213		20,213
	TAYLOR	108	6,301	3,229	19,684		610	29,824									29,824		29,824
	TINTAH	53	3,862	1,750	4,216		401	10,229									10,229		10,229
	WALLS	81	3,898	2,699	20,535		1,932	29,064									29,064		29,064
	WINDSOR	54	5,191	1,157	11,739		104	18,191									18,191		18,191
	County Total	1,624	80,479	43,499	208,959		17,361	350,298	1,475		5,462			6,937			357,235		357,235
WAB	ASHA																		
	CHESTER	470	9,303	8,454	58,661		2,225	78,643							683	220	79,546		79,546
	ELGIN	787	8,211	7,468	100,638		787	117,104									117,104		117,104
	GILLFORD	581	1,527		60,951		7,015	69,493	9,993		8,897			18,890			88,383		88,383
	GLASGOW	298	11,998	11,164	29,272		500	52,934									52,934		52,934
	GREENFIELD	1,254	18,892	33,070	59,809		2,582	114,353	24,535		27,252			51,787			166,140		166,140
	HIGHLAND	471	10,259	7,912	55,630		664	74,465			15,227			15,227			89,692		89,692
15	HYDE PARK	275	5,099	4,176	12,300		3,093	24,668									24,668		24,668
25	LAKE	412	20,308	7,401	49,280			76,989									76,989		76,989
	MAZEPPA	743	9,042	6,260	37,994			53,296									53,296		53,296
	MINNEISKA	205	8,676	4,307	6,753		374	20,110									20,110		20,110
	MOUNT PLEASANT	475	9,330	7,761	67,095		3,897	88,083									88,083		88,083
	OAKWOOD	433	12,153	6,799	76,184		1,292	96,428									96,428		96,428
	PEPIN	471	3,671	8,135	30,260		1,222	43,288									43,288		43,288
	PLAINVIEW	498	21,264	7,930	94,455		919	124,568							17,758	2,569	144,895		144,895
	WATOPA	265	10,637	4,933	22,041		87	37,698	6,215		155			6,370			44,068		44,068
	WEST ALBANY	439	10,689	6,641	59,192		544	77,066			15,795			15,795			92,861		92,861
	ZUMBRO	715	17,250	11,978	68,422		5,757	103,407									103,407		103,407
	County Total	8,792	188,309	144,389	888,937		30,958	1,252,593	40,743		67,326			108,069	18,441	2,789	1,381,892		1,381,892
WADI	ENA																		
	ALDRICH	418	8,674	4,941	10,355		314	24,284									24,284		24,284
	BLUEBERRY	732	20,729	12,822	44,985		3,136	81,672			21,300			21,300			102,972		102,972
	BULLARD	207	7,450	2,786	10,370			20,606	250					250			20,856		20,856
	HUNTERSVILLE	128	2,734	2,168	3,964		1,699	10,565			1,395			1,395			11,960		11,960
	LEAF RIVER	515	7,180	5,976	20,456			33,612									33,612		33,612
	LYONS	180	3,379	1,753	2,182		45	7,359		17,052	22,540			39,592			46,951		46,951
	MEADOW	228	18,391	2,659	19,280			40,330									40,330		40,330
	NORTH GERMANY	327	8,023	6,794	13,235		2,020	30,072			11,104			11,104			41,176		41,176
	ORTON	220	8,279	2,437	11,522			22,238		7,000				7,000			29,238		29,238

				Cur	rent Expe	nditures				C	apital Out	lay							Total
	Name of Town	Pop.	General Government	Fire	Road and Bridge	Water and Sewer	All Other*	Total Current Expenditures	General Government	Fire	Road and Bridge	Water and Sewer	All Other*	Total Capital Outlay	Principal Payments	Interest Payments	Total Expenditures	Transfers Out	Expenditures
	RED EYE	421	9,765	11,192	24,530		6,932	52,419									52,419	2,972	55,391
	ROCKWOOD	388	7,184	8,714	12,715		227	28,840									28,840		28,840
	SHELL RIVER	276	8,817	5,747	11,398		1,695	27,657			31,754			31,754			59,411		59,411
	THOMASTOWN	714	26,403	13,521	54,288			94,212	594		6,100			6,694			100,906		100,906
	WADENA	1,010	15,651	8,811	43,199		9,426	77,087			28,800			28,800			105,887		105,887
	WING RIVER	430	8,043	4,350	28,700		1,098	42,191									42,191		42,191
	County Total	6,194	160,702	94,671	311,179		26,592	593,144	844	24,052	122,993			147,889			741,033	2,972	744,005
WAS	ECA																		
	ALTON	645	17,245	10,472	32,180		3,114	63,011			1,068			1,068			64,079		64,079
	BLOOMING GROVE	523	9,650	11,456	37,494		10,121	68,721			13,304			13,304			82,025		82,025
	BYRON [1]	248																	
	FREEDOM	397	12,389	3,060	53,913		3,400	72,762									72,762		72,762
	IOSCO	598	13,103	12,547	29,662			55,312			39,880			39,880			95,192		95,192
<u> </u>	JANESVILLE	520	14,837	13,234	29,230			57,301			23,532			23,532	12,000	231	93,064		93,064
26	NEW RICHLAND	497	13,696	3,420	58,097		548	75,761	770					770	12,000		76,531		76,531
	OTISCO	629	7,216	9,270	19,179		18,320	53,985			88,681			88,681			142,666		142,666
	ST. MARY	504	7,860	13,667	40,190			61,717									61,717		61,717
	VIVIAN	259	6,090	3,165	62,742		2,257	74,254									74,254		74,254
	WILTON	392	13,073	6,540	21,979		6,830	48,422			25,000			25,000			73,422		73,422
	WOODVILLE	2,273	22,376	20,280	92,077			134,733							54,201	15,210	204,144		204,144
	County Total	7,485	137,535	107,111	476,743		44,590	765,979	770		191,465			192,235	66,201	15,441	1,039,856		1,039,856
WAS	HINGTON																		
	BAYTOWN	1,533	78,823	19,950	82,091		7,363	188,227									188,227		188,227
	DENMARK	1,348	132,358	66,840	162,935		22,131	384,264	811		87,664			88,475			472,739	131,517	604,256
	GREY CLOUD ISLAND	307	72,482	9,450	11,755		50,269	143,956									143,956		143,956
	МАҮ	2,928	150,017	87,460	214,471	76,070	76,109	604,127			2,264			2,264	35,000	5,721	647,112		647,112
	NEW SCANDIA	3,692	242,355	137,001	421,018	48,643	238,580	1,087,597	4,453		256,810			261,263	335,000	119,978	1,803,838	479,064	2,282,902
	STILLWATER	2,553	180,043	80,240	166,287		95,281	521,851	175,505				31,751	207,256	50,000	21,603	800,710	172,873	973,583
	WEST LAKELAND	3,547	183,980	32,775	174,095		47,754	438,604									438,604	20,300	458,904
	County Total	15,908	1,040,058	433,716	1,232,652	124,713	537,487	3,368,626	180,769		346,738		31,751	559,258	420,000	147,302	4,495,186	803,754	5,298,940
WAT	TONWAN																		
	ADRIAN	173	12,216	2,970	30,570		1,180	46,936			65,719			65,719			112,655	10,000	122,655
	ANTRIM	291	7,796	21,600	63,333			92,729									92,729		92,729

			Current Expenditures						Capital Outlay										Total
	Name of Town	Pop.	General Government	Fire	Road and Bridge	Water and Sewer	All Other*	Total Current Expenditures	General Government	Fire	Road and Bridge	Water and Sewer	All Other*	Total Capital Outlay	Principal Payments	Interest Payments	Total Expenditures	Transfers Out	Expenditures
	BUTTERFIELD	297	10,978	3,600	38,983			53,561							8,636	519	62,716	9,155	71,871
	FIELDON	246	13,299	5,146	45,345		200	63,990		6,750	5,623			12,373			76,363		76,363
	LONG LAKE	346	12,951	3,081	32,610		3,247	51,889							10,848	5,191	67,928		67,928
	MADELIA	393	9,114	4,646	55,228		24	69,012									69,012		69,012
	NELSON	309	8,177	3,840	32,013		18,022	62,052			10,467			10,467			72,519		72,519
	ODIN	206	8,035	3,000	27,109			38,144									38,144		38,144
	RIVERDALE	338	10,245	5,099	47,102		1,167	63,613			14,250			14,250			77,863		77,863
	ROSENDALE	357	13,917	4,260	41,636			59,813	52,014					52,014			111,827		111,827
	SOUTH BRANCH	303	15,637	8,200	46,816		593	71,246			12,000			12,000	10,200		93,446		93,446
	ST. JAMES	294	13,924	3,740	38,422			56,086									56,086		56,086
	County Total	3,553	136,289	69,182	499,167		24,433	729,071	52,014	6,750	108,059			166,823	29,684	5,710	931,288	19,155	950,443
WIL	.KIN																		
	AKRON	153	5,580	1,225	12,058			18,863									18,863		18,863
127	ANDREA	70	3,075	2,225	21,503			26,803									26,803		26,803
L	ATHERTON	155	5,375	1,717	16,485			23,577			4,029			4,029			27,606		27,606
	BRADFORD	119	6,607	1,300	34,671			42,578									42,578		42,578
	BRANDRUP	172	7,590	2,966	33,517		200	44,273			2,596			2,596			46,869		46,869
	BRECKENRIDGE	234	3,979	2,052	31,835			37,866									37,866		37,866
	CAMPBELL	99	4,377	2,930	26,364			33,671									33,671		33,671
	CHAMPION	73	7,374	2,100	19,744		840	30,058			483			483			30,541		30,541
	CONNELLY	123	4,500	444	16,588			21,532			4,196			4,196			25,728		25,728
	DEERHORN	111	6,390	2,500	19,582			28,472									28,472		28,472
	FOXHOME	102	6,060	1,000	21,632			28,692									28,692		28,692
	MANSTON	62	5,620	1,425	11,733		444	19,222									19,222		19,222
	MCCAULEYVILLE	56	3,055	500	17,236			20,791									20,791		20,791
	MEADOWS	65	4,580	1,225	24,297		5,885	35,987									35,987		35,987
	MITCHELL	103	7,839	2,500	24,062		1,029	35,430									35,430		35,430
	NILSEN	59	2,963	1,469	20,509		52	24,993									24,993		24,993
	NORDICK	118	6,944	1,828	21,159			29,931									29,931		29,931
	PRAIRIE VIEW	215	8,247	2,670	16,775		69	27,761									27,761		27,761
	ROBERTS	118	3,159	2,500	13,503			19,162									19,162		19,162
	SUNNYSIDE	143	5,277	1,739	37,098			44,114									44,114		44,114
	TANBERG	68	6,287	1,225	6,692			14,204									14,204		14,204
	WOLVERTON	130	5,157	2,500	18,450			26,107									26,107		26,107
	County Total	2,548	120,035	40,040	465,493		8,519	634,087			11,304			11,304			645,391		645,391

				Cur	rent Expe	nditures				C	apital Out	lay							Total
	Name of Town	Pop.	General Government	Fire	Road and Bridge	Water and Sewer	All Other*	Total Current Expenditures	General Government	Fire	Road and Bridge	Water and Sewer	All Other*	Total Capital Outlay	Principal Payments	Interest Payments	Total Expenditures	Transfers Out	Expenditures
WING	ONA										. <u>.</u>								
	DRESBACH	413	49,036	15,730	33,387		5,126	103,279	1,164		2,123		225	3,512			106,791		106,791
	ELBA	263	7,733	9,672	49,037		205	66,647									66,647		66,647
	FREMONT	360	17,085	6,718	42,729		6,821	73,353									73,353		73,353
	HART	301	22,104	5,634	31,046		1,438	60,222			76,070			76,070			136,292		136,292
	HILLSDALE	945	9,536	13,698	38,534		299	62,067		1,180	7,640			8,820			70,887		70,887
	HOMER	1,472	23,042	12,240	114,711		1,751	151,744									151,744	12,081	163,825
	MOUNT VERNON	297	11,842	15,875	46,856			74,573									74,573		74,573
	NEW HARTFORD	820	26,846	9,766	73,889	192	10,972	121,665		3,730		2,077	5,454	11,261	26,212	5,689	164,827		164,827
	NORTON	527	12,833	9,973	47,579		260	70,645			39,124			39,124			109,769		109,769
	PLEASANT HILL	535	27,201	33,216	70,170		603	131,190		3,734	1,457			5,191			136,381		136,381
	RICHMOND	729	14,444	14,175	33,932		8,602	71,153	1,478		10,438			11,916			83,069		83,069
	ROLLINGSTONE	1,087	18,187	12,555	76,515			107,257									107,257		107,257
	SARATOGA	573	722	7,295	79,243		30,686	117,946									117,946		117,946
	ST. CHARLES	610	16,794	8,922	90,255		10,109	126,080			15,776			15,776			141,856		141,856
128	UTICA	649	21,459	7,983	99,962		2,930	132,334			12,539			12,539			144,873		144,873
∞	WARREN	629	11,310	6,735	95,769		3,256	117,070			33,552			33,552			150,622		150,622
	WHITEWATER	202	6,446	2,441	33,689			42,576									42,576		42,576
	WILSON	1,152	40,865	147,762	36,468		26,053	251,148							29,332		280,480		280,480
	WISCOY	336	15,916	5,362	35,595		240	57,113			3,424			3,424			60,537		60,537
	County Total	11,900	353,401	345,752	1,129,366	192	109,351	1,938,062	2,642	8,644	202,143	2,077	5,679	221,185	55,544	5,689	2,220,480	12,081	2,232,561
WRIG	GHT																		
	ALBION	1,146	28,633	17,066	130,273		16,059	192,031			22,500			22,500			214,531		214,531
	BUFFALO	1,938	42,186	42,513	181,320		1,342	267,361							5,000	29	272,390		272,390
	CHATHAM	1,162	12,220	24,308	55,732		12,912	105,172							20,000	5,475	130,647		130,647
	CLEARWATER	1,368	25,579	34,483	142,229		17,854	220,145							31,635	2,288	254,068	44,871	298,939
	COKATO	1,238	30,530	20,162	100,884		2,959	154,535	4,000		38,419			42,419	15,000	2,540	214,494		214,494
	CORINNA	2,457	62,527	56,465	304,353			423,345	455		169,067			169,522	53,359	15,878	662,104	582,054	1,244,158
	FRANKLIN	2,774	108,436	108,469	371,955		5,000	593,860	2,188		16,316			18,504	81,305	5,756	699,425	25,917	725,342
	FRENCH LAKE	1,130	46,445	36,924	136,769		9,721	229,859							54,830		284,689		284,689
	MAPLE LAKE	2,128	51,252		245,746		17,958	314,956			1,669			1,669			316,625		316,625
	MARYSVILLE	2,097	36,842	53,403	120,023		15,038	225,306	9,230		9,560			18,790			244,096		244,096
	MIDDLEVILLE	925	89,620	17,926			13,488	121,034			107,700			107,700			228,734		228,734
	MONTICELLO	4,139	59,209	37,467	154,147			250,823			98,473			98,473			349,296		349,296
	ROCKFORD	3,444	153,816	103,067	330,578		39,796	627,257	1,339				24,232	25,571			652,828	70,000	722,828
	SILVER CREEK	2,332	86,462	55,997	185,253		39,707	367,419	2,140		155,453			157,593	59,271	2,961	587,244	12,880	600,124

				Cur	rent Expe	nditures				Ca	apital Out	lay							
	Name of Town	Pop.	General Government	t Fire	Road and Bridge	Water and Sewer	All Other*	Total Current Expenditures	General Government	Fire	Road and Bridge	Water and Sewer	All Other*	Total Capital Outlay	Principal Payments	Interest Payments	Total Expenditures	Transfers Out	Total Expenditures and Transfers
	STOCKHOLM	805	28,078	20,162	87,335		6,308	141,883			84,992			84,992	20,000		246,875		246,875
	VICTOR	1,069	20,994	26,806	122,755	1,027	7,656	179,238	1,262		3,087			4,349	20,000	3,420	207,007		207,007
	WOODLAND	1,137	35,223	37,899	116,428			189,550			45,444			45,444			234,994	20,000	254,994
	County Total	32,865	956,685	729,022	2,884,477	1,027	210,585	4,781,796	20,614		780,367		24,232	825,213	557,400	53,341	6,217,750	765,967	6,983,717
YEL	LOW MEDICINE																		
	BURTON	174	8,474	2,628	34,004		1,478	46,584									46,584		46,584
	ECHO	179	9,548	5,400	44,364		2,955	62,267			4,769			4,769			67,036		67,036
	FLORIDA	164	7,261	3,053	19,513		285	30,112			4,717			4,717			34,829		34,829
	FORTIER	116	9,888	3,053	21,032			33,973			13,731			13,731			47,704		47,704
	FRIENDSHIP	258	9,685	7,175	38,396		5,192	60,448									60,448		60,448
	HAMMER	233	12,040	3,272	40,917		414	56,643			8,156			8,156			64,799		64,799
	HAZEL RUN	194	4,816	4,310	42,795		2,300	54,221									54,221		54,221
	LISBON	217	5,217	3,780	60,532		967	70,496									70,496		70,496
12	MINNESOTA FALLS	361	8,460	4,053	35,173		1,974	49,660			7,850			7,850			57,510		57,510
29	NORMAN	291	7,841	3,194	37,180			48,215			17,464			17,464			65,679		65,679
	NORMANIA	188	15,080	8,693	33,063		360	57,196									57,196	5,461	62,657
	OMRO	184	11,783	5,935	44,270		496	62,484									62,484		62,484
	OSHKOSH	249	7,879	3,238	36,203		156	47,476			3,825			3,825			51,301		51,301
	POSEN	234	12,336	8,408	48,479		1,487	70,710		4,726	5,525			10,251			80,961		80,961
	SANDNES	197	9,274	5,760	39,267		937	55,238									55,238		55,238
	SIOUX AGENCY	237	33,286	5,556	33,571		1,504	73,917			9,253			9,253			83,170		83,170
	STONY RUN	544	8,791	5,246	60,749		7,738	82,524			101,771			101,771	687	10	184,992		184,992
	SWEDE PRAIRIE	162	4,327	3,105	25,142		1,530	34,104			2,243			2,243			36,347		36,347
	TYRO	208	7,338	6,915	39,166			53,419									53,419		53,419
	WERGELAND	201	3,043	3,111	62,539		175	68,868			13,594			13,594			82,462		82,462
	WOOD LAKE	220	17,630	8,255	56,303			82,188									82,188	5,410	87,598
	County Total	4,811	213,997	104,140	852,658		29,948	1,200,743		4,726	192,898			197,624	687	10	1,399,064	10,871	1,409,935
	State Total	941,133	35,357,928	18,355,064	83,177,160	1,840,575	12,720,151	151,450,878	2,211,378	2,155,301	29,291,229	8,713,668	1,977,415	44,348,991	10,820,905	2,117,251	208,738,025	11,377,448	220,115,473

This page left blank intentionally

ANALYSIS OF

TOTAL OUTSTANDING INDEBTEDNESS

Name of Town	Population	General Obligation	Special Assessment	Other Bonded Indebtedness	Total Bonded Indebtedness	Other Long-term Indebtedness	Short-term Indebtedness
Aitkin							
Aitkin	642					45,247	
Shamrock	1,172	160,000			160,000	28,357	
Waukenabo	340					19,560	
County Total	2,154	160,000			160,000	93,164	
Anoka							
Burns	3,557		312,000		312,000	88,816	
Columbus	3,957		79,000		79,000	71,895	
County Total	7,514		391,000		391,000	160,711	
Becker							
Audubon	416					10.000	
Holmesville	410					18,000	15,000
Lake Eunice	1,198	130,184			130,184		13,000
County Total	2,071	130,184			130,184	18,000	15,000
-		,					
Beltrami	100						
Lammers	492						5,000
Port Hope	590					15,953	
County Total	1,082					15,953	5,000
Big Stone							
Malta	90						5,000
County Total	90						5,000
Blue Earth							
Garden City	700					8,254	
Jamestown	628	36,600			36,600		
Lime	1,314					24,283	
Mapleton	310					30,840	
McPherson	470					96,779	
Medo	374					20,706	
Pleasant Mound						60,544	
Rapidan	1,061					46,955	
South Bend	1,491	326,000			326,000	40,933	
County Total	6,583	362,600			362,600	288,361	
County 10tal	5,00 0	000			002,000	200,501	
Brown							
Cottonwood	938	95,000			95,000	511,000	
Eden	321					109,000	
County Total	1,259	95,000			95,000	620,000	
Carlton							

Name of Town	Population	General Obligation	Special Assessment	Other Bonded Indebtedness	Total Bonded Indebtedness	Other Long-term Indebtedness	Short-term Indebtedness
Silver Brook	609					103,000	
Thomson	4,361	735,000			735,000	127,889	
Twin Lakes	1,912					1,121,242	
County Total	7,061	755,167			755,167	1,352,131	
Carver							
Dahlgren	1,453					47,000	
Laketown	2,331		525,000		525,000	932,335	
County Total	3,784	—	525,000		525,000	979,335	
Cass							
Becker	485						22,996
Crooked Lake	498					54,640	
Fairview	567	161,500			161,500		
Loon Lake	376					3,817	
Otter Tail Peninsula		50,000			50,000		
Pine River	1,061					72,897	
Shingobee	1,745	56,967			56,967	393,351	
Sylvan	1,965					8,491	
Wabedo	375					53,951	
County Total	7,115	268,467		_	268,467	587,147	22,996
Chisago							
Amador	744	34,000			34,000		
Chisago Lake	3,276		10,000		10,000		
Franconia	1,128					18,400	
Nessel	1,765	355,000			355,000		
Shafer	646		10,000		10,000	286,219	
Sunrise	1,594					153,008	
Wyoming	4,379		585,000		585,000	42,166	
County Total	13,532	389,000	605,000		994,000	499,793	
Clay							
Oakport	1,689		3,830,000		3,830,000		
County Total	1,689	—	3,830,000		3,830,000		
Clearwater Winsor	146					- - 1 0	
						7,710	
County Total	146					7,710	
Cook							
Lutsen	360					38,564	
County Total	360					38,564	

Name of Town	Population	General Obligation	Special Assessment	Other Bonded Indebtedness	Total Bonded Indebtedness	Other Long-term Indebtedness	Short-term Indebtedness
Cottonwood							
Amo	140					73,000	
Germantown	224					112,238	
Great Bend	326					16,261	
County Total	690					201,499	
Crow Wing							
Crow Wing	1,212	340,000			340,000		
Fairfield	275		122,287		122,287		
Garrison	796		,_ e , 		,	92,626	
Long Lake	1,025	52,797	7,743		60,540		
Pelican	400	52,191				116,940	
County Total	3,708	392,797	130,030		522,827	209,566	
Dakota							
Castle Rock	1,495					10 746	
Marshan	1,493					40,746	
						52,946	
Ravenna	2,355					271,929	
Vermillion	1,243					7,424	
Waterford	517					4,919	
County Total	6,873					377,964	
Dodge							
Canisteo	662					67,822	
Claremont	468					41,122	
Vernon	567					54,118	
Wasioja	963					8,891	
Westfield	421					16,280	
County Total	3,081					188,233	
Douglas							
Ida	1,057		530,000		530,000	4,535,940	
La Grand	4,056					4,555,940	
Lake Mary	997					2,065,846	
Millerville	350	6,000			6,000		
Urness	266	0,000				30,000	
County Total	6,726	6,000	530,000		536,000	6,667,768	
·		-,0	, -			- , ,	
Faribault Blue Earth City	454						42,000
County Total	454						42,000
Fillmore							
Amherst	405					21.010	
Annulat	307					31,810	

Name of Town	Population	General Obligation	Special Assessment	Other Bonded Indebtedness	Total Bonded Indebtedness	Other Long-term Indebtedness	Short-term Indebtedness
Pilot Mound	364					37,255	
Preble	272					79,008	
Sumner	436					/9,008	4,500
York	409					52,846	
County Total	2,193					211,211	4,500
Freeborn							
Bath	479					17,937	
Freeborn	327					129,070	
Freeman	528					5,265	
Manchester	469					5,000	
Mansfield	289					11,746	
Oakland	430					7,167	
County Total	2,522					176,185	
Goodhue							
Cherry Grove	430					48,554	
Featherstone	785					54,334	
County Total	1,215					102,888	
Hennepin							
Hassan	2,463		1,910,000		1,910,000		
County Total	2,463		1,910,000		1,910,000		
Houston							
Money Creek	547					12,911	
County Total	547	_				12,911	
Hubbard							
Arago	586					2,214	
Lake Emma	900					161,763	
Straight River	662					55,020	
Todd	1,422					15,590	
County Total	3,570					234,587	
Isanti							
Maple Ridge	737					7,500	
Wyanett	1,698					69,321	1,461
County Total	2,435					76,821	1,461
Itasca							
Marcell	394					91,837	
Wawina	110						11,250
County Total	504					91,837	11,250

Name of Town	Population	General Obligation	Special Assessment	Other Bonded Indebtedness	Total Bonded Indebtedness	Other Long-term Indebtedness	Short-term Indebtedness
Jackson							
Belmont	223					5,000	
Delafield	281					116,400	
County Total	504					121,400	
Kandiyohi							
Dovre	1,968					75,000	
Holland	369						
Lake Andrew	1,051					170,511	
New London	3,057					50,000	
County Total	6,445					<u>100,000</u> 395,511	
County Total	0,775					395,511	
Lac qui Parle Garfield	187					19,500	
County Total	187					19,500	
Lake							
Silver Creek	1,178	1,981,000			1,981,000	31,825	
County Total	1,178	1,981,000			1,981,000	31,825	
Le Sueur							
Cleveland	615					83,095	
Elysian	985					57,627	
Lanesburgh	2,074	179,562			179,562		
Ottawa	2,074						
						2,080	
Washington Waterville	797 742		176,957		176,957		
			15(055			43,271	
County Total	5,503	179,562	176,957	_	356,519	186,073	
Lyon							
Monroe	242					101,183	
County Total	242					101,183	
Marshall							
Marsh Grove	145					16,017	
County Total	145	—				16,017	
Martin							
Center Creek	269					67,630	
Fox Lake	289					36,469	5,000
Fraser	316					15,000	
Lake Fremont	175					61,000	
Manyaska	337				_		
Nashville	234					79,922	
						50,666	
Silver Lake	494					14,000	

Name of Town	Population	General Obligation	Special Assessment	Other Bonded Indebtedness	Total Bonded Indebtedness	Other Long-term Indebtedness	Short-term Indebtedness
Waverly	245					41,024	
Westford	331					64,777	
County Total	2,690					430,488	5,000
McLeod							
Acoma	1,185					10.072	
Helen	835					18,972 48,086	
County Total	2,020					<u>48,080</u> 67,058	
County Total	_,					07,030	
Meeker							
Collinwood	1,037		60,786		60,786		
Dassel	1,361	112,527			112,527		
Ellsworth	854					189,520	
Kingston	1,266	89,517			89,517		
Litchfield	808		10,400		10,400		
County Total	5,326	202,044	71,186		273,230	189,520	
Mille Lacs							
Milaca	1,189					125,000	
South Harbor	885					53,340	
County Total	2,074					178,340	
N7 ·							
Morrison Agram	534					50,000	
Lakin	409					50,000	
Morrill	40 <i>9</i> 650					24,619	
Pike Creek						21,064	
	932					35,186	
Two Rivers	582					29,607	
County Total	3,107					160,476	
Mower							
Bennington	178					10,923	
Dexter	289					26,731	
Lyle	402					99,009	
Nevada	353					70,063	
Red Rock	715					10,100	
Sargeant	316					11,851	
County Total	2,253					228,677	
Murray							
Holly	172					97,684	
County Total	172					97,684	
Nicollet							
Belgrade	1,033					142,983	

Name of Town	Population	General Obligation	Special Assessment	Other Bonded Indebtedness	Total Bonded Indebtedness	Other Long-term Indebtedness	Short-term Indebtedness
Bernadotte	346					99,000	
Lake Prairie	652					86,842	
New Sweden	326					7,000	
Nicollet	511						17,746
Oshawa	525					53,544	
West Newton	517					61,044	
County Total	3,910					450,413	17,746
Nobles							
Bloom	213					28,060	
Summit Lake	368					8,114	
Westside	258					54,658	
County Total	839					90,832	
·)	
Olmsted	110					20.000	
Eyota	448					30,000	
Haverhill	1,601					67,575	
Quincy	356					14,667	
Rochester	2,916					25,033	
County Total	5,321					137,275	
Otter Tail							
Eagle Lake	367		37,000		37,000		
Elizabeth	722					48,000	
Girard	697		215,154		215,154	, 	
Sverdrup	577					34,346	
County Total	2,363		252,154		252,154	82,346	
Pine							
Chengwatana	809					105,382	
Finlayson	506					41,981	
Norman	247					17,000	
Pine City	1,249					14,349	
Pine Lake	576					9,700	
Pokegama	2,570		5,807,356		5,807,356		
Wilma	137					669	
Windemere	1,489					122,513	
County Total	7,583		5,807,356		5,807,356	311,594	
-						. ,	
Polk	150						
Esther	158					17,499	
Farley	50					6,500	
Northland	196					55,664	
Sandsville	58					6,000	

Name of Town	Population	General Obligation	Special Assessment	Other Bonded Indebtedness	Total Bonded Indebtedness	Other Long-term Indebtedness	Short-term Indebtedness
Tabor	122					28,770	
County Total	584					114,433	
Роре							
Walden	201					5,000	
White Bear Lake	440					25,267	
County Total	641					30,267	
Ramsey White Bear	11,293	515,000	5,520,000	6,040,000	12,075,000		
County Total	11,293	515,000	5,520,000	6,040,000	12,075,000		
Red Lake							
Gervais	250					20,000	
County Total	250					20,000	
Redwood Springdale	215					2,173	
County Total	215					2,173	
-						_,	
Renville							
Bandon	202					10,000	
Cairo	271					61,305	
County Total	473					71,305	
Rice							
Cannon City	1,212	47,000			47,000		
Forest	1,136		468,304		468,304	11,600	
Shieldsville	1,153					60,000	
Warsaw	1,433					128,469	
County Total	4,934	47,000	468,304		515,304	200,069	
Roseau							
Lake	2,087	690,586			690,586		
County Total	2,087	690,586			690,586		
Scott							
Credit River	3,895		333,100		333,100		
Spring Lake	3,681		2,094,000		2,094,000		
County Total	7,576		2,427,100		2,427,100		
Sherburne							
Becker	3,605	131,000			131,000		
Big Lake	6,785	,				48,601	

Name of Town	Population	General Obligation	Special Assessment	Other Bonded Indebtedness	Total Bonded Indebtedness	Other Long-term Indebtedness	Short-term Indebtedness
Livonia	3,917	94,607			94,607	26,313	
County Total	14,307	225,607			225,607	74,914	
Sibley							
Arlington	562					6,550	
New Auburn	464					21,156	
County Total	1,026					27,706	
St. Louis							
Balkan	811					18,529	
Breitung	662					332,580	
Brevator	1,226					59,286	
Camp 5	41					3,485	
Canosia	1,998					2,603,657	
Cherry	915					4,686	
Duluth	1,723					29,612	
Ellsburg	174					94,888	
Fayal	1,906						
Gnesen	1,468					5,569,574	
Grand Lake	2,621					389,311	
Greenwood	905			15,607	15,607	1,211,543	
Lakewood	2,013			15,007	15,007	15,607	
	· · ·		200,000		200,000	29,732	
Midway	1,479		200,000		200,000		
Portage	177					25,000	
Rice Lake	4,139	930,000			930,000	604,215	
White	1,627	500,000			500,000	568,879	
County Total	23,885	1,430,000	200,000	15,607	1,645,607	11,560,584	
Stearns							
Brockway	2,551					359,200	
Collegeville	3,516					90,000	
Eden Lake	1,526	205,000			205,000		
Fair Haven	1,458					75,211	
Le Sauk	1,880			60,000	60,000		
Lynden	1,919					42,819	
Maine Prairie	1,686	54,000			54,000	,019	
Millwood	986	199,000			199,000	18,317	
Paynesville	1,376					221,789	
Rockville	1,254					20,562	
County Total	18,152	458,000		60,000	518,000	827,898	
Steele							
Deerfield	693						

Name of Town	Population	General Obligation	Special Assessment	Other Bonded Indebtedness	Total Bonded Indebtedness	Other Long-term Indebtedness	Short-term Indebtedness
Meriden	631					4,065	
County Total	1,324					49,467	
Stevens							
Baker	265					19,400	
Synnes	104					3,034	
County Total	369					22,434	
Todd							
Birchdale	814	149,482			149,482		
Bruce	564	149,402				60,000	
Grey Eagle	663					· · · · · ·	
Villard	592					188,043	
						58,693	
County Total	2,633	149,482			149,482	306,736	
Wabasha							
Chester	470					3,247	
Plainview	498					26,959	
County Total	968				_	30,206	
Waseca							
Janesville	520					12,000	
Woodville	2,273	205,198	37,525		242,723	12,000	
County Total	2,273	205,198	37,525		242,723	12,000	
County Found	,	200,120	-)		,	12,000	
Washington							
May	2,928		70,000		70,000		
New Scandia	3,692	1,145,000	905,000		2,050,000		
Stillwater	2,553	360,000			360,000		
County Total	9,173	1,505,000	975,000		2,480,000		
Watonwan							
Butterfield	297					52,358	
Long Lake	346					53,874	
Rosendale	357					26,500	
South Branch	303					44,400	
County Total	1,303					177,132	
Winona							
New Hartford	820					70.071	
Wilson	1,152					79,871 117,343	
County Total	1,132					117,343 197,214	
·	,						
Wright Chatham	1,162		50,000		50,000		

Name of Town	Population	General Obligation	Special Assessment	Other Bonded Indebtedness	Total Bonded Indebtedness	Other Long-term Indebtedness	Short-term Indebtedness
Clearwater	1,368					15,686	
Cokato	1,238					30,000	
Corinna	2,457	195,000			195,000	130,105	
Franklin	2,774		55,000		55,000	3,568	
French Lake	1,130		162,509		162,509		
Maple Lake	2,128		10,000		10,000		
Silver Creek	2,332	83,309	159,964		243,273		
Southside	1,576		325,000		325,000		
Stockholm	805					65,000	
Victor	1,069					40,000	
County Total	18,039	278,309	762,473		1,040,782	284,359	
Yellow Medicine							
Stony Run	544					53,000	
County Total	544	—	_			53,000	
State Total	267,824	10,426,003	24,619,08	6,115,607	41,160,695	30,570,448	129,953

GLOSSARY

This page left blank intentionally

Glossary

BORROWING - These revenues reflect the sale of bonds and notes, certificates of indebtedness, and tax anticipation certificates. Towns are restricted by law from borrowing for current expenses.

CAPITAL OUTLAY - These expenditures include the purchase, construction, or permanent improvements of buildings, equipment, machinery, and land. Capital outlay varies from year to year based on the needs and resources of the towns.

CAPITAL PROJECTS FUND - A fund created to account for the financial resources that are used for the acquisition or construction of a fixed asset.

CASH BASIS OF ACCOUNTING - Basis of accounting that recognizes transactions or events when related cash amounts are received or disbursed.

CHARGES FOR SERVICES - These revenues reflect fees for activities of the governmental funds. These include rent of town hall by individuals or organizations, police and fire contracts, fire calls, recreation fees, park dedication fees, etc.

DEBT SERVICE EXPENDITURES - These expenditures reflect the annual costs of servicing the outstanding debt of the local government. These costs include principal, interest, and some fiscal charges.

DEBT SERVICE FUND - A fund to account for the collection of resources and payment of principal and interest from long-term debt.

ENTERPRISE FUND - A fund established to account for operations financed and operated in a manner similar to private business. Examples include water, sewer, and electric utilities. The expenses of providing services are primarily financed by user charges.

FINES AND FORFEITS - These revenues reflect receipts from the payment of penalties for law violations, non-observance of contracts, and forfeited deposits.

FRANCHISE TAXES - These revenues reflect proceeds from taxes imposed on public utilities, usually involving elements of a monopoly, (e.g., electric utilities, gas utilities, cable TV) for use of public property.

GENERAL FUND - The fund used to account for all financial resources not required to be accounted for in another fund. This fund is the main operating fund.

GENERAL GOVERNMENT EXPENDITURES - These expenditures reflect the costs associated with running a local government, such as the mayor, the town council, administration, finance, and elections. Expenditures in this category include salaries, wages, and benefits of legislative, judicial, and administrative personnel, supplies, and town hall maintenance.

GOVERNMENTAL FUNDS - The funds through which most governmental activities are financed. The four governmental fund types are: general, special revenue, debt service, and capital projects.

Glossary

HRA AND ECONOMIC DEVELOPMENT - These expenditures are for development and redevelopment activities in blighted or otherwise economically disadvantaged areas. Activities may include low interest loans to individuals and businesses, cleanup of hazardous sites, rehabilitation of substandard housing and other physical facilities, and other assistance to those wanting to provide housing and economic opportunity within a disadvantaged area.

INTEREST ON INVESTMENTS - These revenues reflect interest earned on checking and savings accounts, CDs, money market funds, and bonds. This category also includes dividends. In addition, the net increase or decrease in the fair value of investments is recorded here.

LICENSES AND PERMITS - These revenues reflect receipts from liquor licenses, cigarette licenses, other business licenses, street use permits, buildings permits, and other non-business licenses and permits.

MISCELLANEOUS EXPENDITURES - These expenditures reflect the costs of activities that were not allocated to a specific function. Some activities included in this category are pension and insurance costs not allocated to a specific department.

MISCELLANEOUS REVENUES - These revenues refer to refunds, reimbursements, donations, and lease payments.

MODIFIED ACCRUAL BASIS OF ACCOUNTING - Basis of accounting according to which (a) revenues are recognized in the accounting period in which they become available and measurable and (b) expenditures are recognized in the accounting period in which the fund liability is incurred, if measurable, except for unmatured interest on general long-term debt and certain similar accrued obligations, which should be recognized when due.

NET TAX LEVY - The town net property taxes, after state property tax relief aids or grants, required to be paid by the property owners of the town.

OTHER FINANCING SOURCES - Long-term debt proceeds, sale of fixed assets, and transfers from other funds.

OTHER FINANCING USES - Transfers to other funds, refunding bond proceeds deposited with escrow agent and invested until they are used to pay principal and interest on the old debt at a future time, and remittance to other agencies.

OUTSTANDING LONG-TERM DEBT - This category refers to the long-term debt that a local government has incurred to finance its capital projects. Examples of long-term debt include various types of bonds and other obligations such as notes and long-term leases.

PARKS AND RECREATION - These expenditures reflect park maintenance, mowing, planting, and removal of trees. Recreation expenditures include festivals, bands, museums, community centers, cable TV, baseball fields, organized recreation activities, etc.

PUBLIC SAFETY EXPENDITURES - These expenditures reflect the costs related to the protection of persons and property.

Glossary

SANITATION - These expenditures reflect the costs of refuse collection and disposal, recycling, as well as weed and pest control. Some towns provide sanitation services through enterprise funds.

SPECIAL ASSESSMENTS - These revenues refer to levies made against certain properties to defray all or part of the costs of a specific improvement, such as new sewer and water mains, deemed to benefit primarily those properties. The amount includes the penalties and interest paid on the assessments.

SPECIAL REVENUE FUNDS - A fund used to account for the proceeds of specific revenue sources that are restricted to expenditures for a specific purpose.

STREETS AND HIGHWAYS EXPENDITURES - These expenditures reflect the costs associated with the maintenance and repair of local highways, streets, bridges, and street equipment. Common expenditures include patching, seal coating, and snow removal. Expenditures for road construction are not included in current expenditures but are accounted for as capital outlay.

TAXABLE TAX CAPACITY - The tax capacity less the tax increment district value, less the fiscal disparities contribution value, plus the fiscal disparities distribution value.

TAX CAPACITY - The value assigned to the property used to calculate the property taxes.

TAX INCREMENTS - These revenues refer to the amount of resources towns generate when they establish tax increment financing (TIF) districts. In a TIF district, the increase in property tax revenues in the redeveloped area are used to pay the costs of development and redevelopment in the district rather than the general services of the city, county, and school district.

TOTAL CURRENT EXPENDITURES - This category reflects the total of all expenses relating to current operations.

TOTAL EXPENDITURES - This category includes current operating expenses, capital outlays, and debt service principal and interest payments.

TOTAL REVENUES - This category reflects all sources of revenue that increase the amount of available resources without creating a liability or a future payment. Borrowing and transfers between funds are not included in total revenues.

TRANSFERS - ENTERPRISE FUNDS - The transfer of available resources to or from public service enterprises. An example of this transfer is a water utility enterprise fund transferring money to the General Fund.

TRANSFERS - GOVERNMENTAL FUNDS - The transfer of money between governmental fund types. The revenues and expenditures for these funds are always shown in the same tables.

This page left blank intentionally

RECENT ANNUAL REPORTS AND SPECIAL STUDIES FROM THE OFFICE OF THE STATE AUDITOR'S GOVERNMENT INFORMATION DIVISION

ANNUAL REPORTS:

• Revenues, Expenditures and Debt of the Towns in Minnesota December 31, 2001

This annual report lists the sources and amounts of revenues, expenditures and outstanding debt for Minnesota towns for the most recent fiscal year. June 2003

• 2003 Budget Data Together With 2002 Revised Budget Data - Cities Under 2,500 in Population

This annual report analyzes the unaudited revenues and expenditures budgeted for 2003 by cities under 2,500 in population. It includes comparisons with 2002 budget data. June 2003

• An Analysis of Minnesota's Municipal Liquor Store Operations in 2001

This annual report details the sales and profits of Minnesota's municipally-owned and operated liquor stores. May 30, 2003

• Revenues, Expenditures and Debt of Minnesota Cities Under 2,500 in Population December 31, 2000

This annual report lists the sources and amounts of revenues, expenditures and outstanding debt for Minnesota cities under 2,500 in population during the most recent year. It also examines enterprise operations. May 2003.

• 2002 Budget Data Together With 2001 Revised Budget Data - Cities Over 2,500 in Population

This annual report analyzes the unaudited revenues and expenditures budgeted for 2002 by cities over 2,500 in population. It includes comparisons with 2001 budget data. April 2003

• 2002 Local Government Lobbying Expenditures

This annual report lists what local governments and associations of local governments spend to lobby the Legislature and agencies of the state administration. April 2003

• 2003 Budget Data for Minnesota Counties Together With 2002 Revised Budgets

This annual report analyzes the unaudited revenues and expenditures budgeted for 2003 by county. It includes comparisons with 2002 budget data. March 2003.

• Revenues, Expenditures and Debt of Minnesota Counties December 31, 2001

This annual report lists the sources and audited amounts of revenues, expenditures and debt for Minnesota counties during the most recent fiscal year. It includes analysis of counties' enterprise operations and the fund balances for the general and special revenue funds. Provides ranking of 10 current expenditure categories as well as total capital outlay, debt service, and outstanding long-term debt. March 2003

• Special Study: Local Government Aid and its' Effect on Expenditures

This special study examined the effect the state program known as Local Government Aid has on expenditures for cities over 2,500 in population. February 2003

• Revenues, Expenditures and Debt of Minnesota Cities Over 2,500 in Population December 31, 2001

This annual report lists the sources and amounts of revenues, expenditures and outstanding debt for Minnesota cities over 2,500 in population during the most recent year. It also examines enterprise operations and the fund balances for the general and special revenue funds. January 2003

• Ranking of 2001 Per Capita Expenditures of Cities Over 2,500 in Population

This annual report compares the per capita expenditures and debt of cities over 2,500 in population. January 2003

• Legal Costs Survey - July 2000 through June 2001

This annual report details the expenditure of public funds for legal services incurred to defend all counties, cities of the first, second, and third class, and school districts with enrollment exceeding 100 students, from lawsuits and amounts paid in voluntary settlements or judgments in any lawsuit. November 2002

• 2001 Criminal Forfeitures in the State of Minnesota

This annual report describes the amount of property and cash seized by law enforcement agents in 2000 criminal forfeitures and what happens to the forfeited items. September 2002

If you are interested in one of these recent reports, they are available on our web site at <u>www.auditor.state.mn.us</u>. You can also call our office at (651) 297-3688 or email us at <u>gid@osa.state.mn.us</u> to request a copy of the report.