

## STATE OF MINNESOTA MUNICIPAL COMMISSION

304 Capitol Square Building 10th & Cedar Streets St. Paul, Minnesota 55101 Feb. 21, 1975

Mrs. Alice I. Denton, Clk.-Treas. City Hall 103 Canton Ave. Montevideo, Minnesota 56265

Re: Docket Number A-2702 Ordinance Number 466

Dear Sir:

The Minnesota Municipal Commission acknowledges receipt and filing of the above Ordinance and filing fee in accordance with Minnesota Statutes, Chapter 414 and the Rules of Procedure.

According to law, this annexation is final upon filing a copy of the ordinance with the Town Clerk, County Auditor and Secretary of State in addition to the Municipal Commission.

Please refer to the above docket and ordinance numbers in any future reference to this annexation.

Sincerely yours,

MUNICIPAL COMMISSION

Matricia D. Lundy Asst. Executive Secretary

PDL/mg

c.c. Secretary of State

County Auditor

Township

Attorney

Municipality

21706

STATE OF MINNESOTA) COUNTY OF CHIPPEWA) SS CITY OF MONTEVIDEO)

I, ALICE I. DENTON, CITY CLERK IN AND FOR THE CITY OF MONTEVIDEO, DO HEREBY CERTIFY THAT THE ABOVE ORDINANCE NO. 466 IS A TRUE AND CORRECT COPY OF SAID ORDINANCE WHICH WAS DULY ADOPTED BY THE CITY COUNCIL, CITY OF MONTEVIDEO, MINNESOTA, ON JANUARY 6, 1975, AND THAT SAID ORIGINAL ORDINANCE NO. 466 IS ON FILE AND OF RECORD IN MY OFFICE.

DATED: January 5, 1975.

ALICE I. DENTON, CITY CLERK

Montevideo



City Montevideo

P.O. BOX 311

Telephone 612/269-6575

MONTEVIDEO, MINNESOTA 56265

STATE OF MINNESOTA )
CITY OF MONTEVIDEO ) SS
COUNTY OF CHIPPEWA )

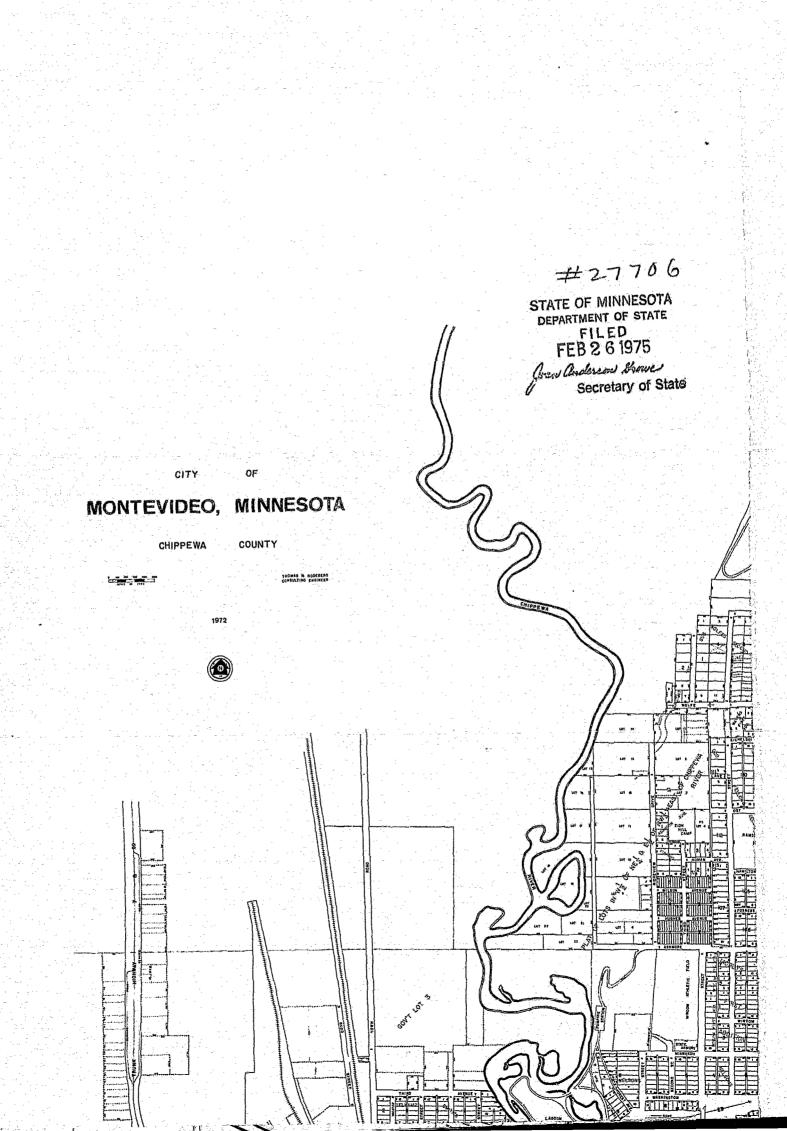
I, Alice I. Denton, duly appointed, qualified and acting City Clerk in and for the City of Montevideo, do hereby certify that the Notice of Filing of Petition for the Annexation of the West Half (W½) of Lot Five (5) of Block Three (3) of Ira B. Wolfe's Second Subdivision of the Southeast Quarter of the Southeast Quarter (SE½ SE½) of Section Six (6), Township One Hundred Seventeen (117), Range Forty (40), Chippewa County, Minnesota containg 0.29 acres, more or less,

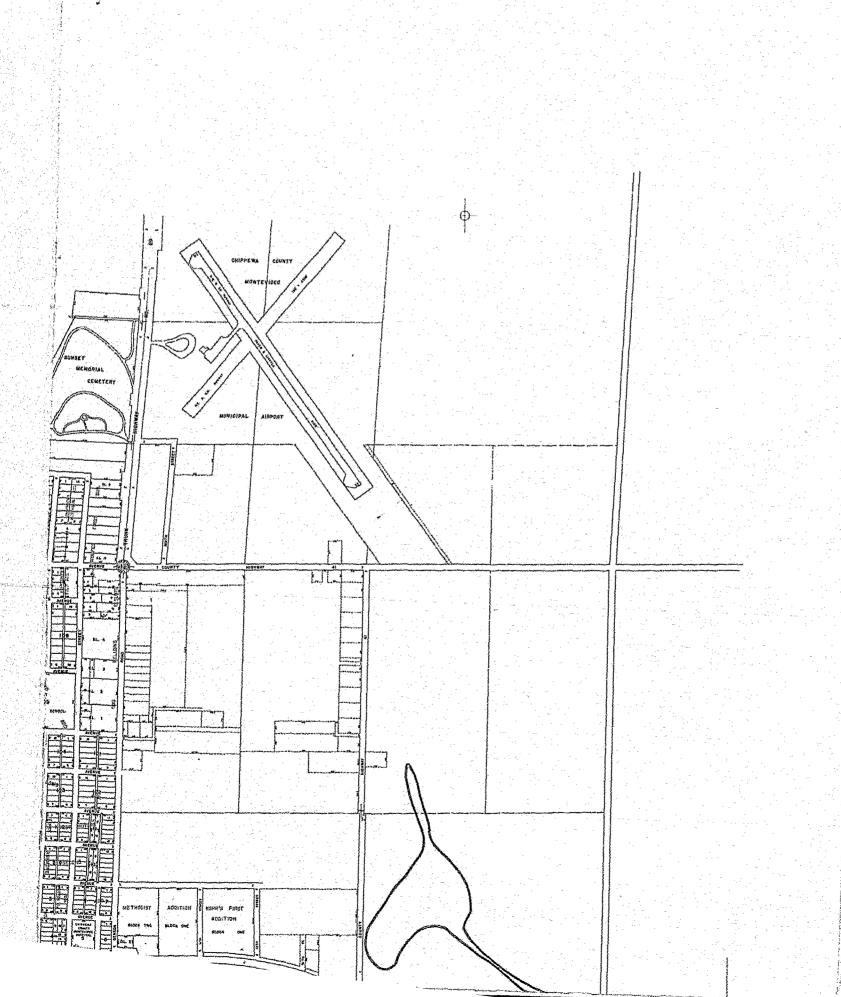
AND

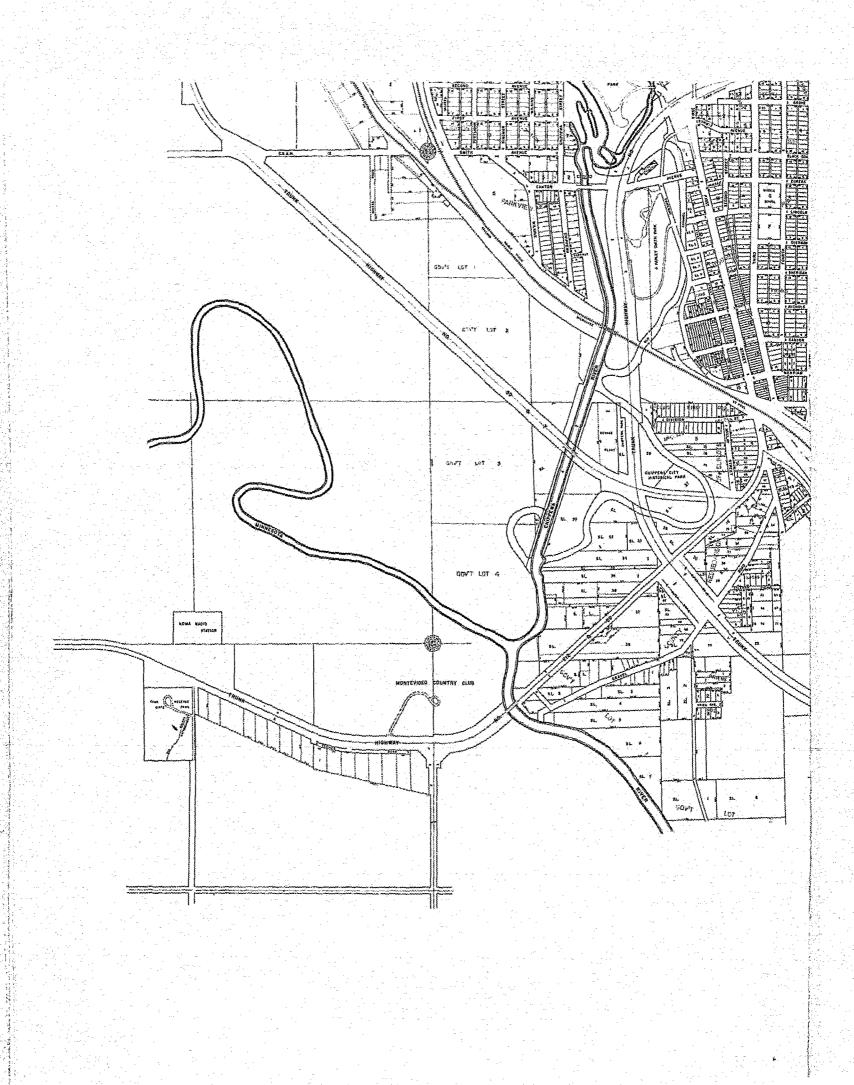
Lot Four (4) of Block Four (4) of Ira B. Wolfe's Second Subdivision in the Southeast Quarter of the Southeast Quarter (SE<sup>1</sup>4 SE<sup>1</sup>4) of Section Six (6), Township One Hundred Seventeen (117), Range Forty (40), Chippewa County, Minnesota, containing 0.45 acres, more or less, was filed with the Municipal Commission, the Board of the County Commissioners of the County of Chippewa and the Town Board of the Town of Sparta in the County of Chippewa, State of Minnesota on Sept. 27, 1974.

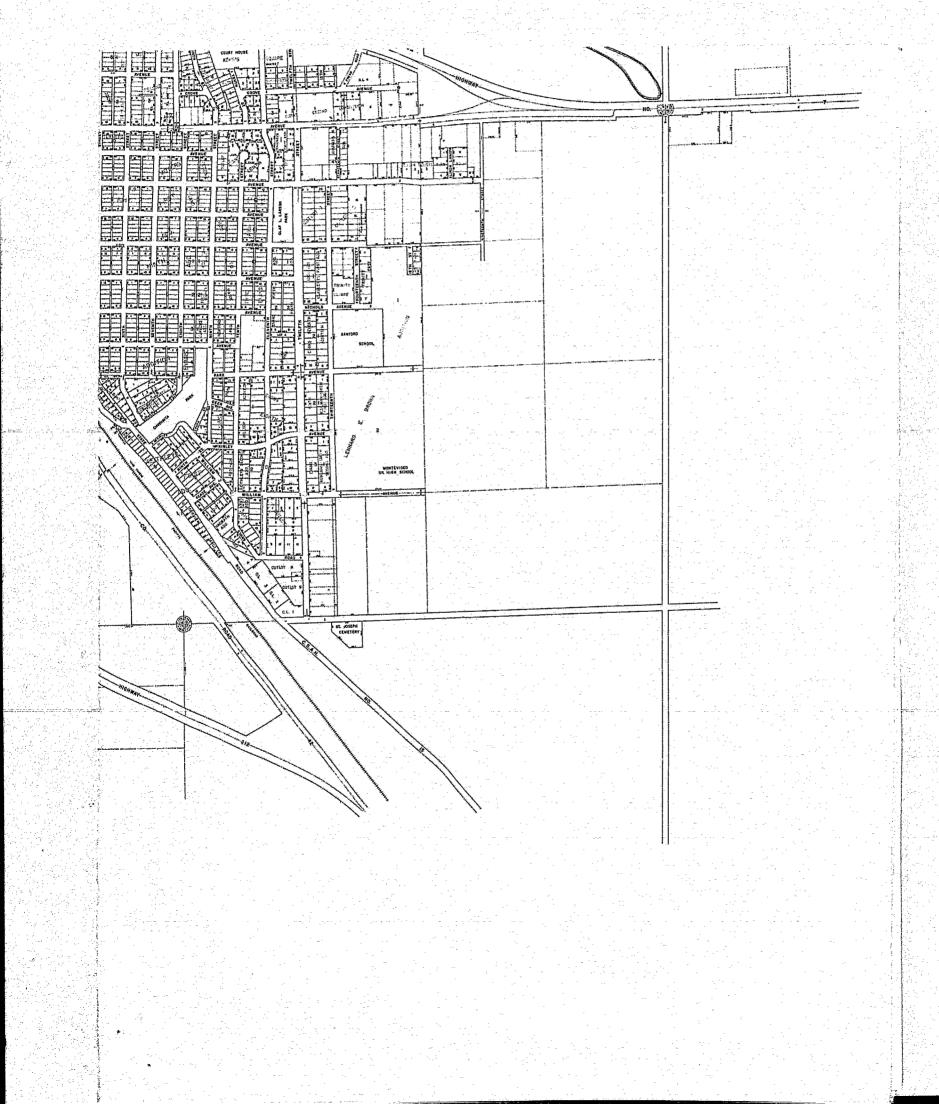
Dated February 5, 1975.

Alice I. Denton, City Clerk









ORD. NO. 466

AN ORDINANCE EXTENDING THE CORPORATE LIMITS OF THE CITY OF MONTEVIDEO TO INCLUDE CERTAIN LANDS ABUTTING UPON THE CITY LIMITS

WHEREAS, a certain petition requesting annexation of the territory hereinafter described was duly presented to the Council; and

WHEREAS, the quantity of land embraced within the area described in the Petition and bounded as described is .74 acres, more or less, of platted land, no part of which is included within the limits of any incorporated city, village or borough; and

WHEREAS, the Petition was signed by all the owners of the premises therein described; and

WHEREAS, no objections to the annexation have been received from the Town Board, the County Board, or the governing body of any municipality whose boundaries abut upon the boundaries of the land to be annexed; and

WHEREAS, the land described in the Petition abuts upon the City Limits at the northerly boundary thereof; and

WHEREAS, the land described in said Petition was purportedly annexed to the City of Montevideo by Chapter 295 of the Ordinances of the City of Montevideo but the validity of said Ordinance has been questioned: and

WHEREAS, the City desires to perfect the annexation of the hereinafter described tracts covered by said Petition;

The City of Montevideo does ordain:

Section 1. Determination by City Council: The City Council hereby determines: (1) that the annexation will be to the best interests of the City and of the territory affected; (2) that the territory described herein abuts upon the City Limits and is urban or suburban in character; and (3) that none of said territory is now included within the limits of any city, village or borough.

Section 2. Territory Annexed: The corporate limits of the

City are hereby extended to include the platted land described as follows and the same is hereby annexed to and included within the City as effectually as if it had originally been a part thereof:

The West Half (W½) of Lot Five (5) of Block Three (3) of Ira B. Wolfe's Second Subdivision in the Southeast Quarter of the Southeast Quarter (SE½ SE½) of Section Six (6), Township One Hundred Seventeen (117), Range Forty, Chippewa County, Minnesota, containing 0.29 acres, more or less,

and

Ø

Want

Lot Four (4) of Block Four (4) of Ira B. Wolfe's Second Subdivision in the Southeast Quarter of the Southeast Quarter (SE% SE%) of Section Six (6), Township One Hundred Seventeen (117), Range Forty (40), Chippewa County, Minnesota, containing 0.45 acres, more or less.

Section 3. Zoned Residential: That said premises are hereby annexed to and made a part of the City of Montevideo and are zoned as R "Residential District".

Section 4. Filing: The City Clerk is hereby directed to file certified copies of this ordinance with the Minnesota Municipal Commission, the Secretary of State, the Town Clerk of Sparta Township, the County Auditor and the Register of Deeds for Chippewa County.

Section 5. Effective Date: This Ordinance takes effect upon its passage and publication and the filing of the certified copies as directed in Section 4.

Adopted by the Council this and day of fagurage, 1975.

President - City Council

ATTEST:

( City Clark

The foregoing Ordinance is hereby approved this date day of

Sanuary, 1975

STATE OF MINNESOTA DEPARTMENT OF STATE FILED

FEB 2 6 1975

Jose Anderson Shower
Secretary of State