

STATE OF MINNESOTA MUNICIPAL COMMISSION 610 Capitol Square Building 10th & Cedar Streets

St. Paul, Minnesota 55101

July 31, 1968

Mrs. Alice I. Denton, Clerk City Hall, Montevideo, Hinnesota

Re: Docket Number A-1313

Ordinance Number 367

Dear Sir:

The Minnesota Municipal Commission acknowledges receipt of your above Ordinance and filing fee in accordance with Minn. Stat. 414.03, Subd. 2 as amended, and the Rules of Procedure.

The Municipal Commission finds that all the requirements of M.S. 414.03, Subd. 2 as amended, have been met and accepted the annexation for filing on July19, 1958 subject to your filing of the ordinance with the Secretary of State and the affected county auditor.

Please refer to the above docket and ordinance numbers in any future reference to this annexation.

Very truly yours,

MUNICIPAL COMMISSION


Irving R. Keldsen Secretary

#20053

Phone: 221-2428

IRK/pdl

cc: Secretary of State County Auditor Township Attorney Municipality



Ordinance No. 367

AN ORDINANCE EXTENDING THE CORPORATE LIMITS OF THE CITY OF MONTEVIDEO TO INCLUDE CERTAIN LANDS ABUTTING UPON THE CITY LIMITS.

MAY 20 1968

MAX

MEREAS, a certain patition requesting annexation of the territory hereinafter described was duly presented to the council on the 1st day of April, 1968; and

WHEREAS, the quantity of land embraced within the area described in the petition and bounded as described is 0.41 of an acre of platted land, no part of which is included within the limits of an incorporated city, village, or borough; and

WHEREAS, the petition was signed by Evelyn Knobloch, the owner of the premises therein described; and

WHEREAS, no objections to the annexation have been received from the town board, the county board, or the governing body of any municipality whose boundaries abut upon the boundaries of the land to be annexed; and

WHEREAS, the land described in the petition abuts upon the city limits at the Westerly boundary thereof;

The City of Hontevideo does ordain:

Section 1. The city council hereby determines (1) that the annexation will be to the best interests of the city and of the territory affected; (2) that the territory described herein abuts upon the city limits and is urban or suburban in character; and (3) that none of said territory is now included within the limits of any city, village, or borough.

<u>Section 2.</u> <u>Territory Annexed</u>. The corporate limits of the city are hereby extended to include the platted land described as follows and the same is hereby annexed to and included within the city as effectually as if it had originally been a part thereof:

> Lot Eight (8) in Block Four (4) or Ira B. Wolfe's Second Subdivision of the Southeast Quarter of the Southeast Quarter (SE¹/2 of SE¹/2) of Section Six (6), Township One Hundred Seventeen (117), Range Forty (40), Chippewa County, Minnesota, containing 0.41 of an acre of land.

Section 3. Filing. The city clerk is hereby directed to file certified copies of this ordinance with the Minnesota Municipal Commission, the Secretary of State, and the County Auditor.

Section 4. Effective Date. This ordinance takes effect upon its passage and publication and the filing of the certified copies as directed in Section 3.

Adopted by the council this <u>20th</u> day of <u>may</u>, 1968. <u>Case 2. Stanned</u> President of the Council

Attest:

Ø

NJ V2

City Clerk

The foregoing ordinance is hereby approved this $\frac{23}{2}$ day of $\frac{22}{3}$, 1968.

leonge E. anderson

STATE OF MINNESOTA) COUNTY OF CHIPEEWA) SS CITY OF MONTEVIDEO)

Dated June 28, 1968.

I, Alice I. Denton, duly appointed, qualified and acting City Clerk in and for the City of Montevideo, do hereby certify that the above is a true and correct copy of Ordinance No. 366, duly adopted by the City Council May 20, 1968 as provided by the City Charter.

1. Denton

#20053

STATE OF MINNESOTA FILED AUG 5 - 1968

Jenson Societary of State

Montevideo 5-8-67 Hoed

al a

NOTICE OF FILING OF PETITION FOR ANNEXATION

To the Minnesota Municipal Commission, the Board of County Commissioners of the County of Chippewa, and the Town Board of the Town of Sparta in the County of Chippewa, State of Minnesota:

You will please take Notice that a petition for the annexation of certain lands to the City of Montevideo, a copy of which petition is hereto attached, was filed with the undersigned, City Clerk of the City of Montevideo, Minnesota, on the 17th day of April, 1967.

Dated: April 18, 1967

Seal

1

4773). 1 1

Le ice <u>City Clerk</u>

#20053

STATE OF MINNESOTA DEPARTMENT OF STATE FILED AUG 5 - 1968

N Laman Socretary of State

and 17 1907

1.0

PETITION FOR ANNEXATION

TO THE CITY COUNCIL OF THE CITY OF MONTEVIDEO, MINNESOTA:

The undersigned, being the sole owner of the territory described below, hereby requests the council to annex this territory to the City and to extend the city boundaries to include the same, and for that purpose respectfully states:

1. The territory to be annexed consists entirely of land which is unplatted and is less than ten (10) acres in area. All of this land lies entirely within the County of Chippewa, Minnesota, and the description of such land is as follows:

A parcel of land in the Southeast Quarter (SE%) of the Southwest Quarter (SWk) of Section Eight (8), Township One Hundred Seventeen (117) North, Range Forty (40) West, described as follows: Beginning at a point of intersection of a line that is parallel to and five hundred (500) feet South of the South line of Windom Avenue extended East as now platted in Kohr's First Addition to the City of Montevideo with the East line of the Southwest Quarter (SW%) of seld Section Eight (8); thence West along a line that is parallel to and Five Hundred (500) feet south of the South line of said Windom Avenue extended a distance of Four Hundred Eighteen and Three-tenths (418.3) feet; thence South on a line with an internal angle of Eighty-nine Degrees Fifty-eight Minutes (89058') and parallel to the East line of 13th Street as now platted in said Kohr's First Addition to a point of intersection with the Northerly right-ofway line of T. H. #7 as now located across said Southeast Quarter (SEW) of the Southwest Quarter (SW4); thence Southeasterly along said Northerly right-of-way line to the intersection with the East line of the Southwest Quarter (SW4) of said Section Eight (8); thence North along the East line of said Southwest Quarter (SW2) to the point of beginning.


2. The territory described above abuts upon the city limits at the northeasterly boundary thereof and none of it is presently included within the corporate limits of any incorporated city, village or borough.

3. All of this territory is or is about to become urban or suburban in character.

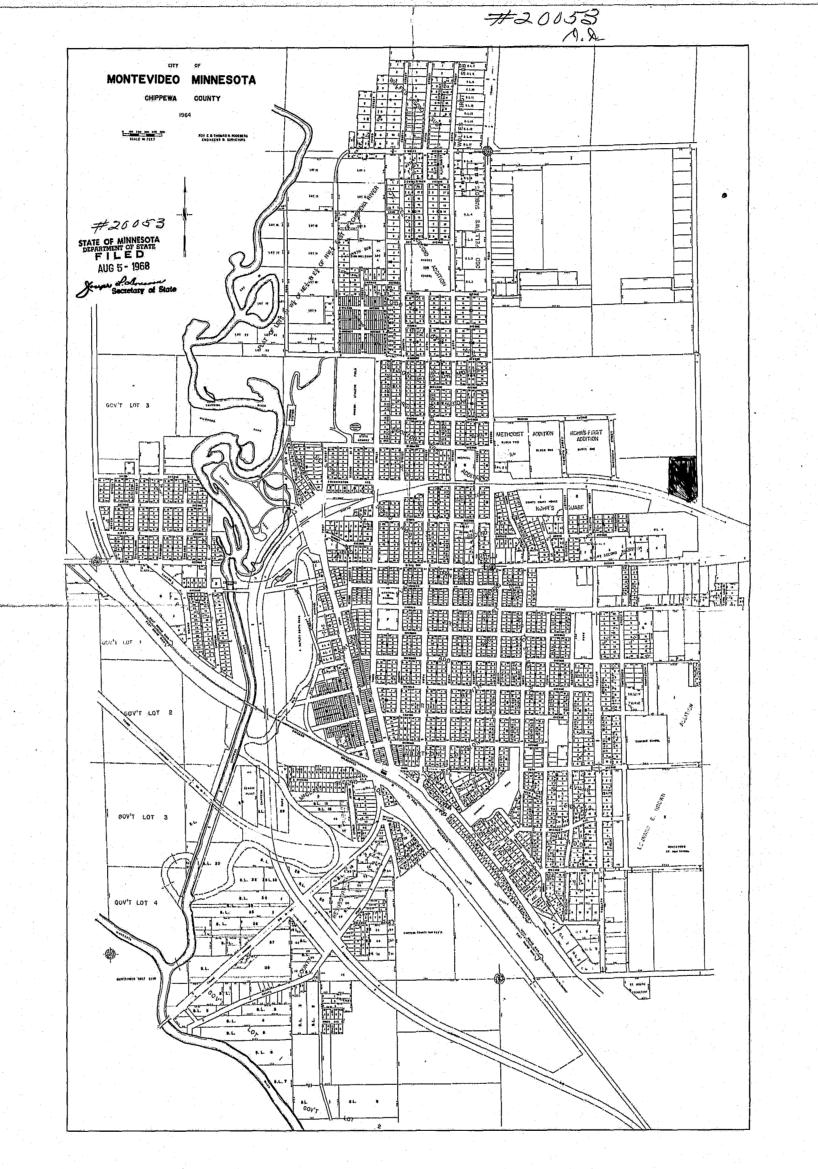
NORTHERN STATES POWER COMPANY

Tabut D. Coal


By___

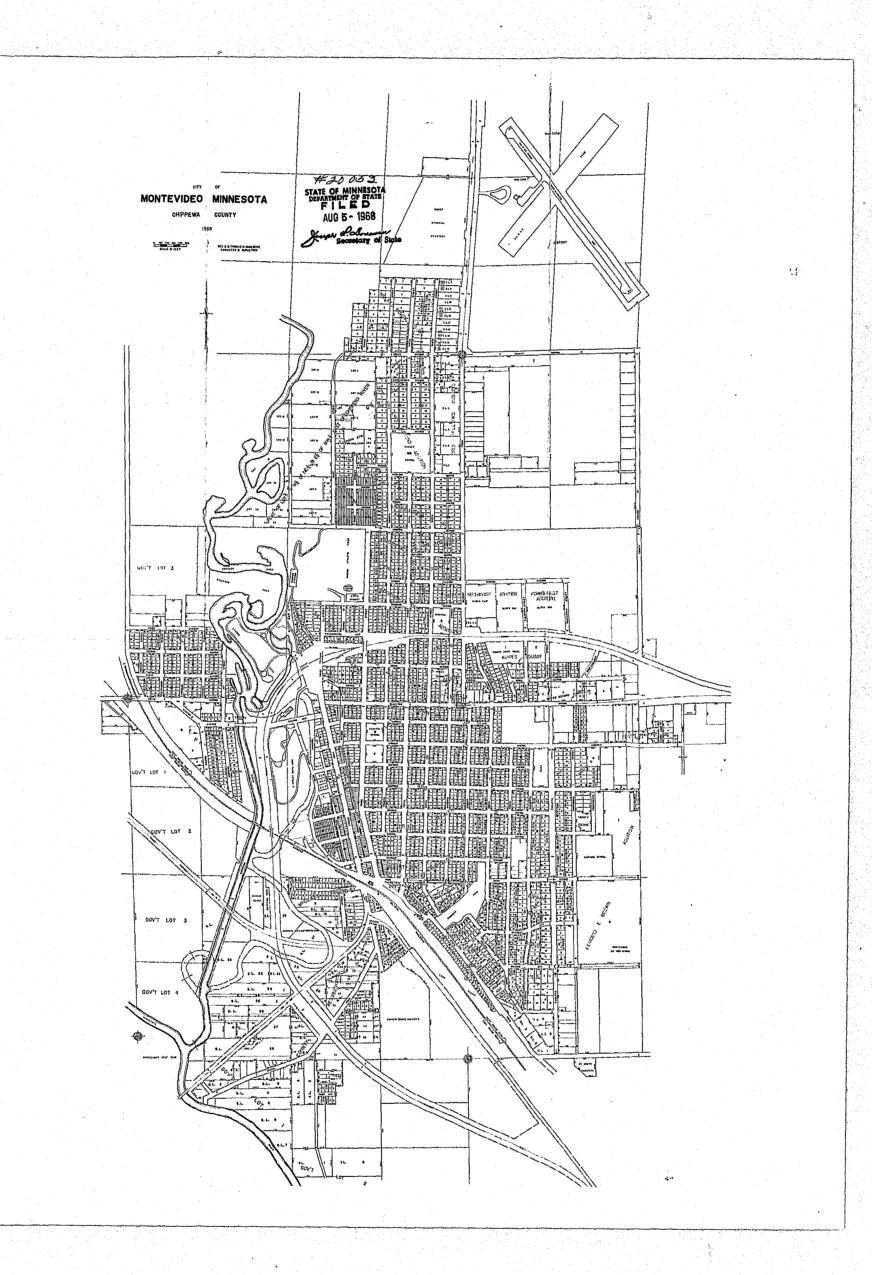












- 🗰 - "

