BONDING 2005 (add 000 to each number)

	<u>Project</u>	Governor		Sena	ate
	Fund	2005 Rec's		S. F. 1	
1	U of M	Total	State	Total	State
2		Project	Share	Project	Share
3	Systemwide-HEAPR Traditional	90,000	45,100	90,000	50,000
4	Duluth Life Science	14,000	10,103	14,000	9,300
5	Mpls-Kolthoff Hall-Chemistry Program-Renewal	24,000	17,381	24,000	16,000
6	Minneapolis-Education Sciences(was MRRC)	20,000	14,448	20,000	13,300
7	Academic Health Center-Renovation	15,750	10,428	15,750	10,500
8	Duluth - Recreational Sports Addition	12,000	0	12,000	8,000
9	Morris - District Facilities	8,000	2,890	8,000	5,333
10	Minneapolis - Carlson School	2,500	0	2,500	1,667
11	Duluth - Business School & Utility Improvements	2,200	0	2,200	1,467
12	Bond	188,450	100,350	188,450	115,567

12		DUNU	100,400	100,350	100,400	110,007
13						
14	MnSCU		Total	State	Total	State
15			Project	Share	Project	Share
16	HEAPR*		49,000	49,000	60,000	60,000
17	Winona SU - Pasteur Hall Science		11,118	7,412	10,235	6,827
18	MSU Moorhead - Hagen Hall Science		10,477	6,985	9,645	6,433
19	Century CTC Technology Center		4,888	3,259	4,500	3,002
20	St Cloud SU - Centennial/Riverview		3,150	- 2,100	2,900	1,934
21	Lake Superior - Acad & Student Services		0	0	10,350	6,903
22	St Cloud TC - Workforce/"G" Wing		1,065	710	13,860	9,245
23	South Central TC - Applied Lab		5,157	3,438	4,747	3,166
24	Inver Hills CC Student Services		0	0	5,565	3,712
25	Systemwide Science Lab Renovations		9,668	6,445	8,900	5,936
26	Systemwide Workforce Training Classrooms		2,173	1,449	5,600	3,735
27	Systemwide Technology-Updated Classsroom	ns	2,000	1,333	3,700	2,468
28	Systemwide Demolition		1,625	1,083	1,625	1,084
29	Systemwide Program Consolidation		0	0	2,000	1,334
30	Systemwide Land Acqusition		0	0	2,000	1,334
31	Dakota TC - Info Tech & Telecomm		0	0	6,800	4,536
32	MSCTC Fergus Falls		0	0	7,000	4,669
33	MSCTC Moorhead - Science & Trades		0	0	6,500	4,336
34	Bemidji SU/TC - Bridgeman		0	0	10,000	6,670
35	MSC-SETC Winona		0	0	3,500	2,335
36	St Paul College - Construction Trades		0	0	10,120	6,750
37	MSU Mankato - New Science/Trafton Renov		0	0	2,560	1,708
38	St Cloud SU - Brown Science & Math		0	0	900	600
39	Rochester CTC - Health Science		0	. 0	11,745	7,834
40	Mpls CTC - Health & Science		0	0	5,790	3,862
41	Century CTC - Science & Library		0	0	1,000	667
42	Riverland CTC - Science Labs		0	0	5,100	3,402
43	ARCC Cambridge - Academic Bldg		0	0	9,650	6,437
44	FonduLac TCC - Library & Cultural Design		0	0	635	424
45	MSU Moorhead - MacLean Design		0	0	500	334
46	Central Lakes CTC - Heavy Equip & Music		0	0	5,480	3,655
47	Northland CTC - Workforce Add & Nursing		0	0	1,985	1,324
48		Total	100,321	83,214	234,892	176,595
49	*Excuding HEAPR, 1/3 used for user financed share	GO/U	17,107	17,107	58,297	58,297
50		Bond	83,214	100,321	176,595	176,595
51						

	Project		Governor	Senate
52	Education			
53				
54	Duluth Grant School		1,157	1,065
55	Red Lake School - Capital Loan		24,040	22,130
56	East Metro Magnet/Crosswinds		1,083	1,054
57	Library Capital Improvement Grants		0	2,000
58	Early Childhood Facilities		0	500
59	1	Bond	26,280	26,749
60				
61	Minnesota State Academies			
62				
63	Asset Preservation		4,255	4,255
64	West Wing Noyes Phase Two		0	1,586
65	,	Bond	4,255	5,841
66				
67	Perpich Arts Center			
68	,			
69	Asset Preservation		558	558
70	Beta Building Demolition		525	525
71	Alpha Building Renovation		810	746
72	Theater Capital Improvement		0	90
73	Tributer Supriar Improvement	Bond	1,893	1,919
74	<u> </u>		.,,,,,,,,,,,,,,,,,,,,,,,,,,,,,,,,,,,,,,	.,,,,,,,
75	DNR			
76				
77	Flood Hazard Mitigation Grants		20,000	[29,880]
78	Ada		20,000	500
79	Breckenridge			3,250
80	Canisteo Mine			1,000
81	Dawson			200
82	E Grand Forks			11,000
83	Montevideo			1,980
84	Golden Valley			300
85	Granite Falls			2,600
86	Inver Grove Heights			500
87	Little McDonald Lake			250
88	Minneapolis			200
89	Oakport Township			3,000
90	St Louis Park			1,000
91	Grand Marais Creek			2,600
92	Manston Slough			200
93	Whiskey Creek			200
94	Roseau River WMA			367
95	Palmville			323
96	Malung			110
97	Two River Ross Impoundment			100
98	Warren			200
99	Dam Repair and Removal		1,150	1,000
100	RIM - Critical Habitat Match		4,000	3,000
101	RIM - Wildlife Area Land Acquisition		12,000	10,000
102	Fisheries Acquisition & Improvement		1,050	1,050
103	Water Access Acquisition & Fishing Piers		3,500	3,500
104	Red River of the North Canoe Route		0	500
105	Stream Protection & Restoration		500	500
	Reforestation		3,000	3,000
	Metro Greenways & Natural Areas		1,000	1,000
	Native Prairie Bank Easements		1,000	1,000
	SNA's Acquisition & Development		300	1
	101 WAS A MODULATION OF DEVELOPMENT		300	500

	Project	Governor	Senate
110	State Trail Acquisition & Development	2,000	[8,860]
111	Goodhue Pioneer		200
112	Gitchi Gami		725
113	Glacial Lakes		900
	Blazing Star		1,700
115	Shooting Star		450
116	Douglas		400
	Heartland		300
			400
118	Gateway		150
	Milltown		400
	Paul Bunyan		
	Paul Bunyan Bridge		1,500
	Paul Bunyan Hwy 197		500
123	Preston-Forestville		435
124	Casey Jones		500
125	Chester Woods		200
	MN River		100
	County Forest Land Reforestation	1,000	1,000
128	Fish Hatcheries Improvements	1,750	1,750
129	RIM - Wildlife Management Area Development	600	600
130	State Forest and Forest Legacy Land Acquisition	1,000	2,000
131	Forest Roads & Bridges	1,000	1,000
132	State Park Acquisition	2,000	3,000
133	State Park Bldg Dev	3,000	6,900
134	Red River Rec Area 2,900		
135	Big Bog 1,400		
136	Grand Portage 1,800		
137	Lake Superior Safe Harbor	2,000	2,000
138	Statewide Asset Preservation	4,500	2,000
139	Field Office Renovation	800	1,000
140	Office Facilities Development		3,600
141	Fergus Falls 1,300		5,555
142	Glenwood 2,300		
143	Local Inititative Grants		1,000
144	Metro Regional Park Acquisitions & Betterment		[18,988]
145	Metro Reg Parks Improvements	7,000	7,000
		7,000	7,000
146	Grand Rounds National Scenic Byway 250	~ 50	
147	JD Rivers Urban Ag Awareness Center-Plannin		4.000
148	Hasting River Flats	0	1,000
149	Minneapolis Parks-Lake of Isles Flood Mitigation	0	2,500
150	Ramsey County - Lake Links Trail	0	100
151	Desnoyer Park - St Paul	0	388
152	Raspberry Island	0	3,000
153	S St Paul Port Crosby	0	5,000
154	Greater Minnesota Regional Parks	3,000	
155	Bono	77,150	108,628
156	Pollution Control Agency		
157			•
158	Closed Landfill Bonding	14,000	10,000
159	Bond	14,000	10,000
160			
161	Office of Environmental Assistance		
162	·		
163	Capital Assistance Program Bond	4,000	4,000
164			

	Project		Gover	nor	Senate
165	Water & Soil Resources Board	······································			
166					
167	RIM & CREP Conservation Easements		23,000		23,000
168	Local Govt Road Wetland Replacement		4,362		3,000
169	Streambank, Lakeshore, Erosion Control		. 0		500
170	Area 2 Minn River Flooding		0		500
171	Canby Prairie Farm Center		0		935
172		Bond	27,362		27,935
173		Dona	21,302		
	Agricultura				
174	Agriculture Rural Finance Authority Loans	UF	18,000		
175		O1	10,000		245
176	Joint Plant Pathology Research Facility		619		570
177	Ag Water Mgmt Research Partnership	T-4-1			1
178		Total	18,619		815
179		UF	18,000		0
180		Bond	619		815
181					
182	Zoological Gardens				
183					
184	Zoo Master Plan Design/Construction		20,640		1,000
185	Asset Preservation		6,000		2,000
186		Bond	26,640		3,000
187				·····	
188	Administration				
	DOT Transportation	ТНВ	9,342		1
190	Statewide CAPRA	1110	4,000		3,000
	1	GF			3,000
191	Agency Relocation	GF	4,882		4 000
192	Asset Preservation - Admin Properties		6,600		4,000
193	Ford Building Demolition		1,176		4.007
194	Parking	UF	1,779		1,637
195			94		87
196	Worker's Memorial		0		400
197		Total	27,873		9,124
198		GF	4,882		0
199		UF	1,779		1,637
200		THB	9,342		0
201		Bond	11,870		7,487
202					
203	CAAPB				
204					
205	Design of Capitol Interior Renovation		0		1,200
206	Capitol Building Repair		2,357		1,870
207	Capitol Building (Cepail	Bond	2,357		3,070
	L	Bond	2,331		3,070
208	Ametour Sports Commission			·	
	Amateur Sports Commission				j
210	Neg 137 de la la la Contra de la Contra	D. 1	_		
	National Volleyball Center Phase II	Bond	0		3,200
212					
213	Military Affairs				
214					1
215	Asset Preservation		4,000		4,000
216	Facility Life/Safety		1,000		1,000
217	· · ·	Bond	5,000		5,000
218	<u> </u>				
219	Veterans Affairs				1
220	Veteraris Arians				
	Minnosota WWW II Momorial	Bond	670		500
221	Minnesota WW II Memorial	Bond	670		500
222					
223	Commerce				,
224			_		
225	Biomass Fuel - Heating & Cooling Grants	Bond	0		1,000
226					

	Project	,	Govern	nor Senate
227	Public Safety			
228	Blue Earth Regional Fire & Police		0	642
229	Rochester Regional Pub Safety Training		0	627
230	В	3ond	0	1,269
231				
232	Transportation			
233				
234	Local Bridge Replacement		28,000	40,000
235	Local Road Improvement		10,000	10,000
236	Mankato Headquarters T	ГНВ	16,620	
237	Small Capital Projects T	THB	4,128	
238	Rail Service Improvements		0	3,000
239	Port Development Assistance		0	3,700
240	Northstar Commuter Rail		37,500	2,000
241	Duluth Aerial Lift Bridge		0	1,000
242	Lake County - Forest Hwy 11		0	590
243	St Paul Holman Field Flood Protection		2,000	100
244	Metropolitan Council			
245	Central Corridor Transitway-St. Paul to Mpls		0	5,250
246	Rush Line Corridor Transitway		0	1,000
247	Red Rock Line Corridor Transitway		0	1,000
248	St. PaulUnion Depot Transit Hub-Ramsey Cty	,	0	2,000
249	,	Γotal	98,248	69,640
250	1	ГНВ	20,748	0
251		Bond	77,500	69,640
252				
253	Metropolitan Council			
254	Cedar Ave Busway		10,000	•
255	_	3ond	10,000	0
256				
257	Health			
258				
259	Sears Site - Health Career Institute		0	5,000
260	HCMC Crisis Intervention Center		0	1,400
261	Health Care Learning Center - St. Paul		0	2,500
262	1	3ond	0	8,900
263	<u></u>			
264	Human Services			
265				
266	St. Peter RTC New Facilities Sex Offender		3,259	3,000
267	Forensic Nursing Facility		12,600	
268	Systemwide Demolition/Redevelopment		6,150	5,000
269	Systemwide Roof Repair & Replacement		1,014	1,014
270	Systemwide Asset Preservation		4,000	3,000
271	Grave markers at RTC's		0	300
272	E	3ond	27,023	12,314
273				
274	Veterans Home Board			
275				
276	Asset Preservation		6,000	4,400
277	Fergus Falls Special Care Unit		. 0	2,325
278	Luverne Dementia Unit/Wander Area		306	282
279	Mpls Adult Day Care		0	1,031
280	Mpls Dining/Kitchen Renovation		0	1,600
281	Mpls Waste Piping Replacement		0	1,077
282	Silver Bay Master Plan Renovation		0	1,347
283	Willmar RTC Predesign Veterans Nursing Home	е	0	50
284	_	Bond	6,306	12,112
285	<u></u>			
286	Corrections			
287				
288	Faribault Expansion		84,844	60,000
289	Asset Preservation		11,000	10,000
290	Stillwater New Seg Unit Predesign		20,848	0
291	Willow River-Boot Camp Housing Expansion		380	350
292	1	Bond	117,072	70,350
· - -	<u></u>			

	Project		Gove	rnor	Senate
293	Employment & Economic Development				
294	, -				
295	Bioscience Grants		15,000		0
296	State Matching Funds - Clean Water		14,380		16,280
297	Redevelopment Grant Program		10,000		10,000
298	Wastewater Infrastructure	r	10,000 200		30,600
299	Wastewater Infrastructure Administration G	1	200		1,700
300 301	Central Iron Range Sanitary Sewer Duluth Sanitary Sewer		0		4,950
302	Two Harbors Sanitary Sewer		0		1,500
303	Impaired Water/Total Maximun Daily Load Grant	ts	0		1,000
304	Mayo Clinic/U of M Biotechnology Facility		21,726		20,000
305	Rural Infrastructure		0		14,000
306	Broadband Infrastructure Grant		0		1,000
307	Buffalo Lake Garage & Street Repair		690		635
308	Burnsville Water Supply		0	•	3,000
309	Crookston & Red Lake Falls Riverbank Protection	on	0		4,100
310	Detroit Lakes Regional Pavilion		0		500
311	Duluth Entertainment & Convention Center Aren	a	0		1,500
312	Lake Superior Zoo Master Plan		0		400 375
313	Gaylord Multicultural Center		0		2,500
314 315	Laurentian Energy Wood Yard Lewis & Clark Rural Water System		2,000		2,000
316	Colin Powell Youth Leadership Center		4,595		2,000
317	Lowry Avenue Corridor		0		1,500
318	Minnesota Planetarium & Space Discovery		0		24,000
319	Shubert Performing Arts & Educ Center		0		8,000
320	Moorhead Hjemkomst Interpretive Center		0		1,000
321	Roseau Infrastructure-Flood Damage Repair		10,662		10,000
322	St. Cloud Civic Center - Predesign		0		500
323	St Paul Bioscience Corridor		0		5,000
324	Ordway Center Renovation		0		8,000
325	St Paul Phalen Blvd		1,500		4,000
326	Winona Shakespeare Festival	-4-1	0 750		125
327	i e	otal F	90,753 200		180,165 0
328 329	1	ond	90,553		180,165
330		oria	30,333		100,103
331	Housing Finance Agency				
332					
333	Permanent Supportive Housing Loans		20,000		20,000
334	В	ond	20,000		20,000
335					
336	IRRRB				
337					
338	Mesabi Station		0		1,800
339 340	В	ond	0		1,800
341	MN Historical Society				
342	International occurry				
343	Historic Sites Asset Preservation		7,167		7,167
344	Fort Snelling Revitalization		1,979		1,979
345	Kelley Farm Land Acquisition		0		700
346	Maplewood Bruentrup Farm		0		150
347	B	ond	9,146		9,996
348					
349	Finance - Bond Sale Expense T	HB	20		
350		ond	714		904
351		otal	734		904
352	Summary		045 ===		
353	Totals	0-	816,052		948,690
354		GF	5,082		
355		ond	743,974		887,852
356	General Obligations Bonds-User Financed G	IO/U THB	36,886		59,934
357	Trunk Highway Bonds Total Bonding - General Fund Debt Service	וחם	30,110 743,974		887,852
358	Total Bollong - General Fullo Debt Service		140,314		001,002

Sovernor's 2005 Capital Budget

Project Title			Gov's Rec 2004	Gov's Rec 2005		
UNIVERSITY of MINNESOTA						
HEAPR	60	æ	38,000	œ	45,100	
HEAPR UMD Life Science	GO GO	\$	9,300	\$ \$	10,103	
HEAPR TO Education Science	GO	\$ \$	13,300	э \$	14,448	
HEAPR TC Education Science	GO	\$	16,000	\$ \$	17,381	
HEAPR Academic Health Facilities	GO	\$	10,000	Ф \$	10,428	
Morris District Facilities	GO	\$	_	\$	2,890	
Morris District Facilities		Ф	-	Ψ	2,000	
	Total	\$	76,600	\$	100,350	
	GO	\$	76,600	\$	100,350	
I	1/3 UF	\$		\$	-	
I						
MN STATE COLLEGES & UNIVERSITIES						
HEAPR	GO	\$	49,000	\$	49,000	
Winona Pastuer Hall Science Facility	1/3 UF		10,235	\$	11,118	
Moorhead Hagen Hall Science Renovation	1/3 UF		9,645	\$	10,477	
Century College Technology Center	1/3 UF	\$	4,500	\$	4,888	
St Cloud State Centennial Renovation	1/3 UF	٠.	2,900	\$	3,150	
St Cloud Tech Workforce Center Addition	1/3 UF		980	\$	1,065	
South Central Tech Applied Lab	1/3 UF		4,747	\$	5,157	
Systemwide Science Renovations	1/3 UF		3,000	\$	9,668	
Systemwide Workforce Classrooms	1/3 UF	1	2,000	\$	2,173	
Systemwide Technology-Updated Classrooms	1/3 UF		-	\$	2,000	
Systemwide Demolition	1/3 UF	\$	1,625	\$	1,625	
		Ļ	22.000		400 004	
	Total	\$	88,632	\$	100,321	
	GO	\$	75,435	\$	83,231	
	1/3 UF	\$	13,197	\$	17,090	
•						
PERPICH CENTER FOR ARTS EDUCATION						
Asset Preservation	GO	\$	558	\$	558	
Beta Building Demolition	GO	\$	525	\$	525	
Alpha Building Renovation	GO	\$	746	\$	810	
	<u> </u>	Ļ	4.000	_	4 002	
	Total	\$	1,829	\$	1,893	

Governor's 2005 Capital Budget Comparison of Governor's 2004 and 2005 Recommendations (\$ in Thousands)

Project Title	Fund		Gov's Rec 2004	Gov's Rec 2005	
DEPARTMENT of EDUCATION					
Duluth School Youth and Community Center	GO	\$	1,065	\$	1,157
Red Lake School District Projects	GO	\$	22,130	\$	24,040
East Metro Magnet School	GO	\$	1,054	\$	1,083
	Total	\$	24,249	\$	26,280
MINNESOTA STATE ACADEMIES					
Asset Preservation	GO	\$	4,255	\$	4,255
	Total	\$	4,255	\$	4,255
DEPARTMENT of NATURAL RESOURCES					
Flood Hazard Mitigation Grants	GO	\$	20,000	\$	20,000
Dam Repair/Reconstruction/Removal	GO	\$	1,000	\$	1,150
Rim Critical Habitat Match	GO	\$	4,000	\$	4,000
RIM Wildlife Area Acquisition	GO	\$	12,000	\$	12,000
Fisheries Acquisition and Improvement	GO	\$	1,050	\$	1,050
Water Access/Fishing Piers	GO	\$	3,500	\$	3,500
Stream Protection	GO	\$	500	\$	500
Reforestation	GO	\$	3,000	\$	3,000
Metro Greenways	GO	\$	1,000	\$	1,000
Native Prairie Bank Easements	GO	\$	1,000	\$	1,000
SNA Acquisition	GO	\$	300.	\$	300
State Trail Acquisition	GO	\$	2,000	\$	2,000
County Forest Reforestation	GO	\$	1,000	\$	1,000 1,750
Fish Hatchery Improvements	GO GO	\$	1,750 600	\$ \$	600
RIM Wildlife Management Area Development State Forest Land Acquisition	GO	\$	1,000	\$	1,000
Forest Roads and Bridges	GO	\$	1,000	\$	1,000
State Park Acquisition	GO	\$	2,000	\$	2,000
State Park Building Development	GO	\$	3,000	\$	3,000

Sovernor's 2005 Capital Budget

		Gov's Rec			Gov's Rec		
Project Title	Fund		2004		2005		
Lake Superior Safe Harbors	GO	\$	2,000	\$	2,000		
Statewide Asset Preservation	GO	\$	2,000	\$	4,500		
Field Office Renovations	GO	\$	1,000	\$	800		
Office Facilities Development	GO	\$	2,300	\$	-		
Greater Minnesota Regional Parks	GO	\$	-	\$	3,000		
	Total	\$	67,000	\$	70,150		
POLLUTION CONTROL AGENCY Closed Landfill Bonding	GO	\$	14,000	\$	14,000		
	Total	\$	14,000	\$	14,000		
OFFICE of ENVIRONMENTAL ASSITANCE Capital Assistance Program	GO	\$	4,000	\$	4,000		
	Total	\$	4,000	\$	4,000		
WATER and SOIL RESOURCES BOARD RIM Reserve and CREP RIM Reserve and CREP Local Government Road Wetland Replacement	GF GO GO	\$ \$	2,000 20,000 4,362	\$ \$ \$	23,000 4,362		
	Total	\$	26,362	\$	27,362		
	GF GO	\$ \$	2,000 24,362	\$ \$	27,362		
DEPARTMENT of AGRICULTURE Rural Finance Authority Loans Water Management Research Partnership	UF GO	\$	18,000 570	\$ \$	18,000 619		
	Total	\$	18,570	\$	18,619		
	UF	\$	18,000	\$	18,000		
	GO	\$	570	\$	619		

Governor's 2005 Capital Budget

Project Title	Fund		Gov's Rec 2004		Gov's Rec 2005
MINNESOTA ZOOLOGICAL GARDENS Zoo Master Plan/ New Exhibit Asset Preservation	GO	\$	19,000 6,000	\$	20,640 6,000
Debt Service Forgiveness (see last page)	Total	\$	25,000	\$	26,640
	Total	P	25,000	Φ	20,040
DEPARTMENT of ADMINISTRATION DOT Exterior Statewide CAPRA Agency Relocation Asset Preservation- Admin Properties Ford Building Demolition Parking Cooperative Local Facilities Grants	THB GO GF GO GO UF/GO GO	\$ \$ \$ \$ \$ \$ \$	3,383 4,000 8,069 6,600 1,176 1,724 15,000	***	9,342 4,000 4,882 6,600 1,176 1,873
	GF UF THB GO	\$ \$ \$ \$	8,069 1,637 3,383 26,863	\$ \$ \$ \$	4,882 1,779 9,342 11,870
CAPITOL AREA ARCHITECTURAL & PLANNING Capitol Building Repair	BOARD GO	\$	1,870	\$	2,357
	Total	\$	1,870	\$	2,357
DEPARTMENT of MILITARY AFFAIRS Asset Preservation Facility Life Safety	GO GO	\$	4,000 1,000	\$ \$	4,000 1,000
	Total	\$	5,000	\$	5,000

Sovernor's 2005 Capital Budget

Project Title		C	Sov's Rec 2004	Gov's Rec 2005	
					·
DEPARTMENT of VETERANS AFFAIRS					
WWII Veterans Memorial	GO	\$	500	\$	670
	Total	\$	500	\$	670
DEPARTMENT of TRANSPORTATION					
Local Bridge Replacement	GO	\$	28,000	\$	28,000
Mankato Headquarters	THB	\$	15,300	\$	16,620
Local Road Improvement Grants	GO	\$	10,000	\$	10,000
Small Capital Projects	THF	\$	3,800	\$	-
	THB			\$	4,128
Northstar Commuter Rail	GO	\$	37,500	\$	37,500
	Total	\$	94,600	\$	96,248
	GO	\$	75,500	\$	75,500
	THB	\$	15,300	\$	20,748
	THF	\$	3,800	\$	-
METROPOLITAN COUNCIL					
Cedar Avenue Bus Rapid Transit	GO	\$	10,000	\$	10,000
Metropolitan Regional Parks	GO	\$	7,000	\$	7,000
	Total	\$	17,000	\$	17,000
DEPARTMENT of HUMAN SERVICES					
		e	3,000	œ	3,259
SPRTC New Facilities Sex Offender Program Forensic Nursing Facility	GO GO	 \$ \$	3,000	\$ \$	12,600
Systemwide Redevelopment/Demolition	GO	\$	6,150	\$ \$	6,150
Systemwide Redevelopment/Demointion Systemwide Roof Repair	GO	\$ \$	1,014	\$	1,014
Systemwide Asset Preservation	GO	\$	4,000	\$	4,000
System wide Asset i reservation		Ψ	7,000		7,000
	Total	\$	14,164	\$	27,023

Governor's 2005 Capital Budget

Project Title			Gov's Rec 2004		Gov's Rec 2005	
					-	
VETERANG HOMES DOADD						
VETERANS HOMES BOARD		١		_		
Minneapolis Waste Piping	GO	\$	1,077	\$		
Asset Preservation	GO	\$	6,000	\$	6,000	
Luverne Dementia Wander Area	GO	\$	-	\$	306	
	Total	\$	7,077	\$	6,306	
•						
DEPARTMENT OF CORRECTIONS						
MCF Faribault Expansion	GO	\$	74,891	\$	84,844	
DOC Asset Preservation	GO	\$	11,000	\$	11,000	
MCF Stilllwater 150 Bed Segregation Unit	GO	\$	19,192	\$	20,848	
MCF Willow River Moose Lake CIP Expansion	GO	\$	350	\$	380	
	Total	\$	105,433	\$	117,072	
EMPLOYMENT and ECONOMIC DEVELOPMENT						
US EPA Drinking Water/ Wastewater	GO	\$	16,280	\$	14,380	
Biotechnology and Health Science Zone Grants	GO	\$	15,000	\$	15,000	
Redevelopment Grants	GO	\$	10,000	\$	10,000	
WIF Implementation	GF	\$	200	\$	200	
WIF	GO	\$	10,000	\$	10,000	
U of M/Mayo Biotech Research Facility	GO	\$	20,000	\$	21,726	
	T-4-1	<u> </u>	74 400	ŕ	71,306	
	Total GF	\$	71,480 200	\$ \$	71,306	
	GO	\$ \$	71,280	\$	71,106	
					·	
HOUSING FINANCE AGENCY						
Permanent Supportive Housing Loans	GO	\$	20,000	\$	20,000	
	Total	\$	20,000	\$	20,000	

Sovernor's 2005 Capital Budget Comparison of Governor's 2004 and 2005 Recommendations (\$ in Thousands)

Project Title	Fund	Gov's Rec 2004		Gov's Rec 2005
MININECOTA LUCTODICAL COCIETY				
MINNESOTA HISTORICAL SOCIETY	00	7.407	_	7.407
Historic Sites Asset Preservation	GO	\$ 7,167	\$	7,167
Fort Snelling Revitalization	GO	\$ 1,979	\$	1,979
	Total	\$ 9,146	\$	9,146
GRANTS to POLITICAL SUBDIVISIONS				
Buffalo Lake Maintenance Garage/Street Repair	GO	\$ 635	\$	690
Colin Powell Youth Leadership Center	GO	\$ 4,230	\$	4,595
Lewis and Clark Rural Water System	GO	\$ 2,000	\$	2,000
oseau Infrastructure Repair and Improvements	GO	\$ 10,000	\$	10,662
St. Paul Phalen Corridor	GO	\$ -	\$	1,500
St. Paul Holman Field	GO	\$ -	\$	2,000
	Total	\$ 16,865	\$	21,447
				·
DEPARTMENT of FINANCE				
G.O. Bond Sale Expenses	GO	\$ 719	\$	714
Trunk Highway Bond Sale Expenses	THB	\$ 17	\$	20
	Total	\$ 736	\$	734
	GO	\$ 719	\$	714
	THB	\$ 17	\$	20
BILL TOTALS	Total	\$ 754,320	\$	816,052
	GO	\$ 688,717	\$	743,991
	GF	\$ 10,269	\$	5,082
	UF	\$ 32,834	\$	36,869
	THF	\$ 3,800	\$	•
	THB	\$ 18,700	\$	30,110
Zoo debt service forgiveness (biennial tota		\$ 2,014	\$	1,875



Minnesota Board of Water and Soil Resources

BWSR Bonding Requests 2005 Legislative Session

BWSR Bonding Requests

Local Gov't Road Wetland Replacement \$4.362 Million

RIM Reserve/ CREP II (Phase I)

\$23 Million

Phase II request will be \$27.7 Million \$50.7 million state leverages \$200 million federal

Local Gov't Road Wetland Replacement

- State replaces wetlands lost to local public road improvements (maintenance, repair, safety)
- Statutory obligation: M.S. 103G.222, Subd.1 (k) and (l)
- Supports state "no-net-loss" policy for wetlands: M.S. 103A.201, Subd. 2
- \$4.362 million needed in FY 05-06 biennium to meet state & federal regulatory agreements

Historical Information

- Annual wetland replacement needs over past two years: 225 acres
- Cost range (metro): \$22,000/acre to \$4,300/acre
- Cost range (outside metro): \$8,000/acre to \$1,500/acre
- Past funding: Bonding (1996, 2000, 2002 [vetoed], 2003)
 General fund (1998)
- Seven-county metro wetland losses replaced in metro or in watershed that drains into metro (2:1)

Program Benefits

- Streamlined approval of road projects via agreement with Corps of Engineers and DNR
- Cost-effective and efficient wetland replacement via consolidation (economies of scale)
- Greater wetland quality, diversity, distribution
- Most wetlands restored in priority areas, rather than in road right-of-way

Implications for Not Funding

- Reduced or delayed completion of local public road projects
- Undo fragile stakeholder consensus that resulted in regulatory reforms in '96, '00, '03
- Puts streamlining agreement with Corps of Engineers at risk
- Local road authorities will be required to do project specific wetland replacement
- Increased cost to local governments to make road improvements

Local Gov't Road Wetland Replacement Summary

- Program is in response to statutory obligation
- State obligation of \$4.362 million for FY 05-06 biennium
- Cost-effective and efficient wetland replacement
- Critical for county/city/township road authorities
- Water management goals (improve water quality, flood control, greenway preservation, wildlife corridor enhancement) better addressed collectively

CREP II Request: \$50.7M

Phase I (Gov's rec.)

\$23 Million

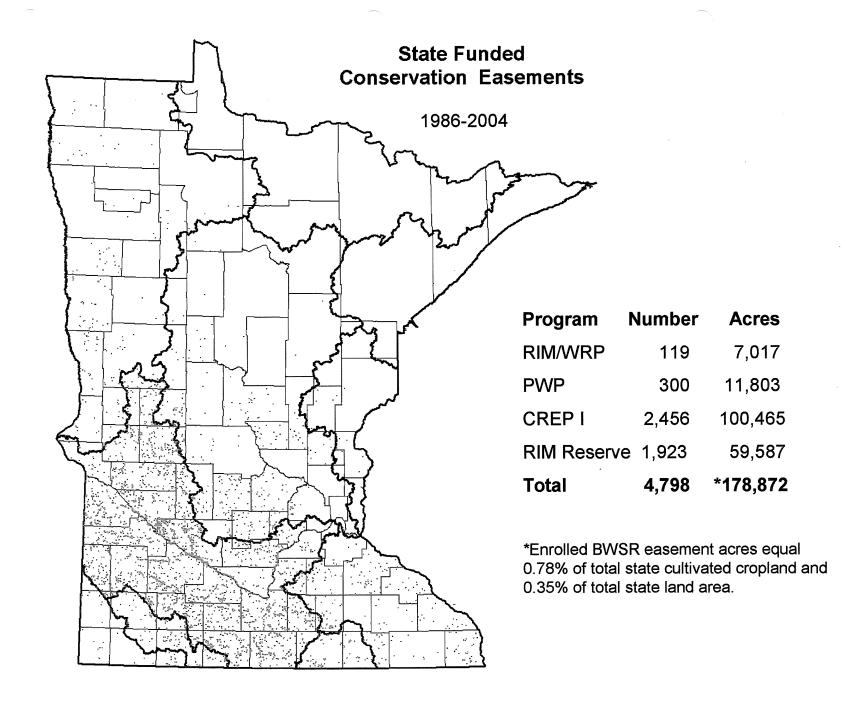
Phase II

\$27.7 Million

\$50.7 million state leverages \$200 million federal

What is RIM Reserve?

- Established in 1986 to compensate landowners for granting conservation easements to retire marginal and sensitive agricultural lands
- Once enrolled, land is planted in native vegetation, trees, or restored to a wetland



Minnesota Board of Water and Soil Resources, January 2005, Slide 10

RIM Reserve Benefits

- Natural Resources: Improves water quality; reduces flood damages; protects water supplies; creates wildlife habitat; contributes a net gain of wetlands
- **Economic:** Diminishes disaster assistance & crop insurance payments; cleans up impaired waters; enhances recreation & tourism
- Locally prioritized and implemented
- Leverages federal & private funds

What is CREP?

Combines the federal Conservation Reserve Program with Minnesota's RIM Reserve to set aside marginal agricultural land and environmentally sensitive land along waterways

CREP I Success

- 100,000 acres protected (more than half were wetland restorations)
- 2,456 easements
- Median easement size: 24.5 acres
- Buffered approximately 1,666 miles of streams, rivers, & ditches
- \$81 million state attracted \$164 million federal



Acres

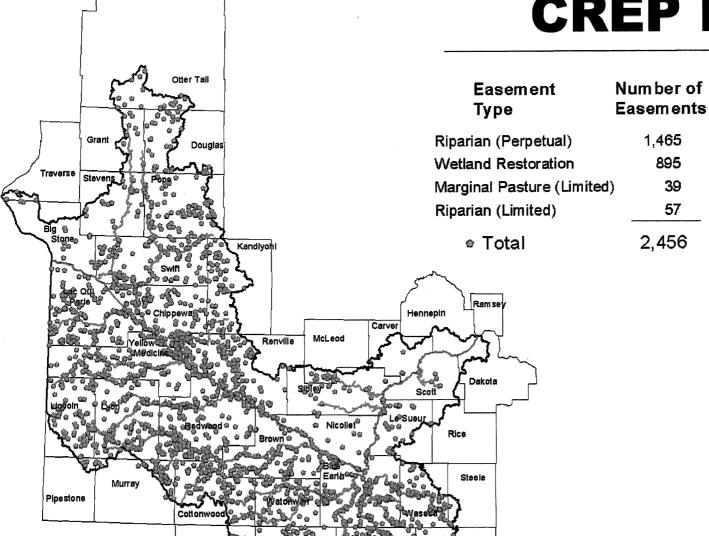
43,766.5

54,495.3

673.1

1,530.1

100,465.0



Freeborn

Jackson

Red River 51,000 Acres Minnesota River Achieved SE Minnesota 51.000 Acres SW Minnesota Proposed CREP Areas

CREP II

- Application submitted to USDA in 2004
- Program deadline:Dec. 31, 2007
- 120,000-acre goal
- 4,500 easements expected

Minnesota Board of Water and Soil Resources, January 2005, Slide 15

Regional Targets

Red River (51,000-acre goal):

- 35,435 acres riparian zones (15 yr. CRP + 30 yr. RIM)
- 13,440 acres wetland restoration (15 yr. CRP + perpetual RIM)
- 2,125 acres flood damage reduction (15 yr. CRP + perpetual RIM)

Southeast (51,000-acre goal):

- 14,828 acres riparian zones (15 yr. CRP + 30 yr. RIM)
- 6,179 acres groundwater protection (15 yr. CRP + 30 yr. RIM)
- 18,058 acres highly erodible land (15 yr. CRP + 30 yr. RIM)
- 2,850 acres rotation contour strip (15 yr. CRP only)
- 6,960 acres wetland restorations (15 yr. CRP + perpetual RIM)
- 2,125 acres flood damage reduction (15 yr. CRP + perpetual RIM)

Southwest (18,000-acre goal):

- 11,634 acres riparian zones (15 yr. CRP + 30 yr. RIM)
- 2,016 wellhead/groundwater protection (15 yr. CRP + 30 yr. RIM)
- 3,600 acres wetland restorations (15 yr. CRP + perpetual RIM)
- 750 acres flood damage reduction (15 yr. CRP + perpetual RIM)

CREP II Goals

- Reduce sediment loading: 420,000 tons/yr
- Reduce phosphorus loading: 530,000 lbs./yr
- Buffer 2,500 miles of streams, rivers,
 & ditches
- Protect drinking water supplies for 250,000 people (sinkholes/wellhead/source water protection areas)

CREP II Goals (cont'd)

- Restore 24,000 acres of wetlands
- Increase flood storage by 10,000-20,000 acre feet
- Enroll 5,000 acres into flood-damage reduction projects to reduce agricultural flooding impacts and enhance natural resource benefits
- Create 120,000 acres of wildlife habitat

Flood-Damage Reduction: 15-year CRP + Permanent RIM easement




Highly Erodible Lands (Critical Areas): 15-year CRP + 30-year RIM easement



Riparian Areas: 15-year CRP + 30-year RIM easement



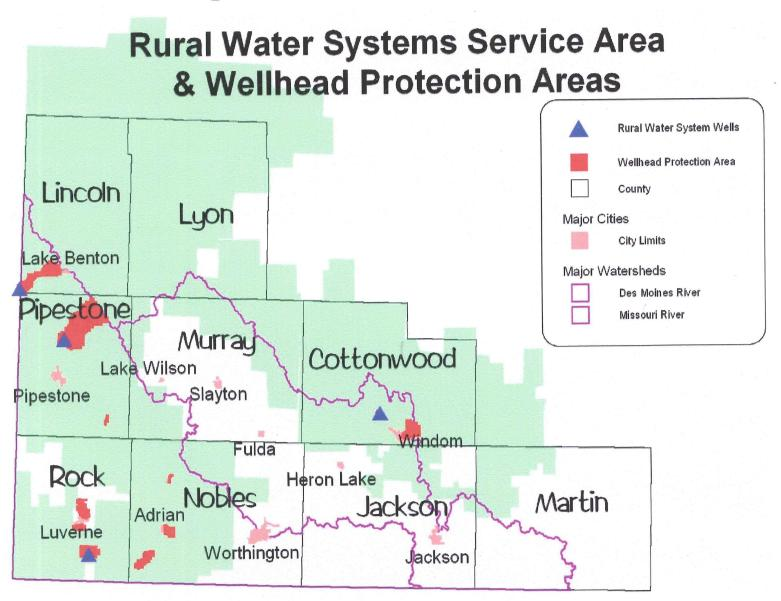
Wetland Restorations: 15-year CRP + Permanent RIM easement



Wellhead Protection: 15-year CRP + 30-year RIM easement



Groundwater Protection: 15-year CRP + 30-year RIM easement



CREP II Summary

- Centerpiece of Governor's Clean
 Water Initiative
- Leverage \$200 million federal money
- Significant natural resource benefits
- Window of opportunity is closing (federal deadline: Dec. 31, 2007)

CREP II Critical Issues

- Time crunch: No bonding money last year puts more pressure on implementation
- Limited number of CRP acres available nationwide
- Competition for CREPs nationwide
- Dec. 2007 deadline: State and local partners need time for marketing, legal work, conservation plan writing, engineering, construction

CREP II Program Costs

- \$250 million total
 - -USDA share: \$200 million
 - -State share: \$50.7 million
- State leverages \$4 from the federal gov't for every \$1 from state




Parks & Trails Council of Minnesota Trails Initiative Fact Sheet

January 2005

The Parks & Trails Council is proposing a \$29.66 million bonding initiative for state and local trails for the 2005 Legislative Session. This proposal is a natural outcome of the 2002 vetoes of trail bonding projects and the lack of the 2003 Legislature to restore the funding and the failure of the 2004 legislature to pass a bonding bill. We have not seen a significant investment in our state trail system since the 2000 bonding year. We need to accelerate and move forward with developing the state trails that have been authorized by the Legislature, but are yet uncompleted.

Minnesota's state trail system guides you through scenic vistas, rolling hills, prairies, woods, along streams and lakes and presents opportunities to view wildlife and birdwatching. You can explore remote valleys, rural landscapes, picturesque towns and points of historic interest. Best of all, you can explore the beauty of Minnesota at your own pace.



A family biking on the Paul Bunyan State Trail.

Key Points

- Trails provide opportunities for creating a long lasting framework for tourism and economic development in rural Minnesota.
- Trails link communities, places and people so you can explore the beauty of Minnesota at your own pace.
- Trails are part of the solution to the long-term health costs associated with the growing problem of obesity by providing opportunities for increased physical activity.
- There has not been a significant investment in the state trail system since the 2000 bonding session, in large part because of Governor Ventura's veto of \$4.6 million in trail projects in 2002. The DNR has not requested funding for these projects in their 2004 bonding request to the Department of Finance.
- Trails offer a transportation alternative and a safe route for people to walk or bike to work or school. A trail package complements other state investments in roads, bridges and commuter routes.
- Recent national polls found that 55 percent of Americans would like to walk more instead of driving and 52% would like to bicycle more.

2005 Trails Initiative Outline

Accelerated Trail Development

1. Goodhue Pioneer Trail

\$2.5 million

- For acquisition and development between Zumbrota, Goodhue and Hay Creek.
- 2. Gitchi Gami

\$2.5 million

- Gooseberry Falls State Park Phase II
- Cascade River State Park Phase I
- *\$725,000 vetoed from 02 bonding bill
- 3. Glacial Lakes Trail

\$1.3 million

- Development between Hawick, Paynesville and Richmond.
- 4. Blazing Star Trail

\$1.7 million

• For acquisition and development between Myre Big Island State Park and Hayward.

*\$600,000 vetoed from 02 bonding bill

5. Shooting Star Trail

\$.8 million

- For acquisition and development between LeRoy and Rose Creek.
 - *\$450,000 vetoed from 02 bonding bill
- 6. Gateway Trail

\$.66 million

• Bridge over Manning Ave (Cty 15).

Trail Extensions

1. Paul Bunyan Trail

\$2 million

- Hwy. 197 Crossing/Bemidji (\$.5 million).
 *\$500,000 vetoed from 02 bonding bill
- Brainerd to Baxter Bridge (\$1.5 million)
- 2. Bluffland Extensions

\$4 million

- Forestville Trail, develop 4.5 miles from Preston to Carimona. (\$2.9 million)
- Acquisition and development of 5 miles between Rochester and Chesterwoods Park (\$1.1 million)
- 3. Gateway Trail

\$.5 million

 Acquisition and preliminary development between Pine Point County Park in Washington County and Interstate State Park at Taylors Falls.

Trail Rehabilitation

1. Munger Trail

\$.9 million

• Rehabilitation and widening of trail from 8 to 10 feet, between Carlton and Duluth.

(\$500,000 included in DNR request)

2. Douglas Trail

\$.7 million

 Redevelop trail from Douglas to Pine Island, including, trail widening from 8 to 10 feet and bridge redevelopment.

(\$400,000 included in DNR request)

3. Heartland Trail

\$1 million

 Park Rapids to Cass Lake rehabilitation, structural repairs, decking and handrail replacement on all old railroad trestles.

(\$300,000 included in DNR request)

4. Paul Bunyan

\$.4 million

• Shoreline Stabilization on Lake Bemidji. (\$400,000 included in DNR request)

5. Luce Line

\$.5 million

- Rehabilitate 10 miles of limestone surface on the Luce Line State Trail between Watertown and Winstead.
- 6. Gateway Trail

\$.4 million

• Redevelop 6.5 miles of the Gateway State Trail from 8 foot to 10 foot wide paved asphalt trail. (\$400,000 included in DNR request)

New Trails

1. Milltowns Trail

\$1.5 million

- Trail development between Dundas and Faribault and between Northfield and Waterford.
- 2. Casey Jones Trail

\$.5 million

- Accelerate planning and acquisition for 12 miles of trail.
 - *\$500,000 vetoed in 02 bonding bill
- 4. Cuyuna Lakes Trail

\$.8 million

- Planning and acquisition of 7 miles from Cuyuna to Brainerd.
- 5. Minnesota River Trail

\$1 million

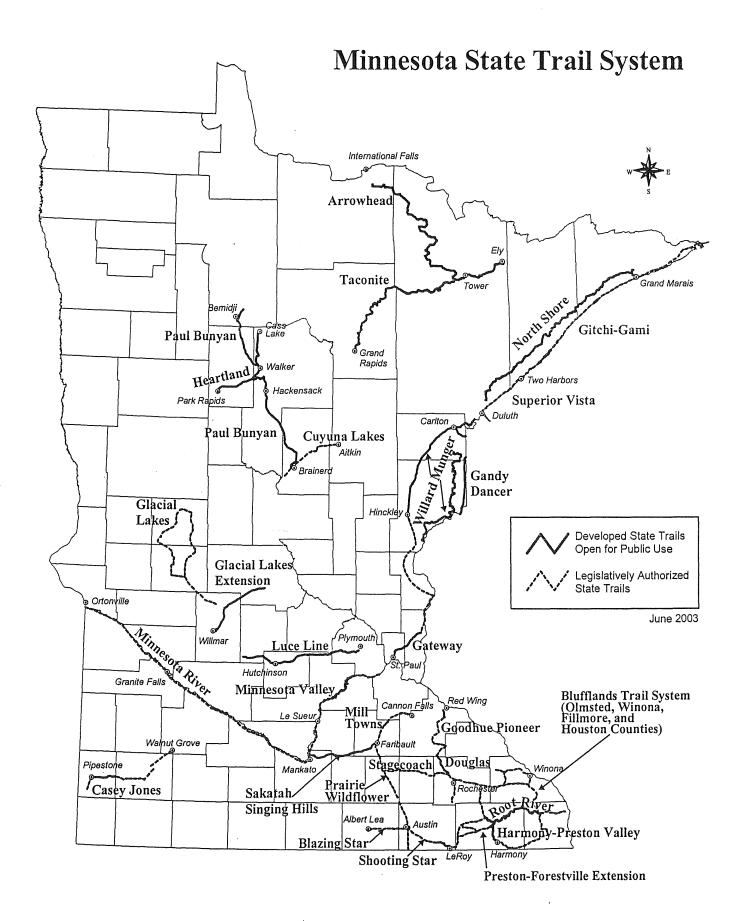
• Acquisition and initial development between Wegdahl to Granite Falls.

Trail Grants

- 1. State Trail Connections \$3 million (\$250,000 included in DNR's request)
- 2. Regional Trails

\$3 million

\$29.66 million





Parks & Trails Council of Minnesota State Park Land Acquisition

January 2005

The State Park Land Acquisition program enables the Department of Natural Resources to purchase lands within planned and legislatively authorized State Park boundaries as they become available from willing sellers. An ongoing land acquisition program protects the integrity of our state park resources from incompatible uses such as housing developments.

Minnesota's State Park System includes 67 state parks, 6 state recreation areas and 9 waysides and encompasses over 240,000 acres of land. Yet critical parcels of land within boundaries of parks remain in private ownership. About 42,000 acres of land within existing state parks remain to be added to the system.


Funding is needed to assure the acquisition of these properties as they become available for sale. If these lands are sold and developed privately, they are lost to the system for at least a generation. Private ownership of inholdings often means fragmenting the park's resources, which can lead to increased management costs.

The cost of purchasing land is not going down, it only goes up. An ongoing land acquisition program is a smart investment.

The current list of unfunded state park acquisition projects with willing sellers totals over \$5.7 million. That number includes acquisitions that are critical to the integrity of several existing parks including land on Lake Superior in Tettegouche, the bluffs above the visitor center and campgrounds in Whitewater, the heart of Crosby-Manitou and about 1.4 miles of Mississippi shoreline in Crow Wing. The Crow Wing acquisitions would also provide a route to extend the Paul Bunyan State Trail to the park. Other parks included in the list are Forestville, Great River Bluffs, Judge Magney, Grant Portage, Moose Lake, Beaver Creek Valley, Lindbergh and Monson Lake.

POSITION:

We ask the 2005 Legislature to provide \$3 million for the State Park Land Acquisition program.




Left: View of Shovel Point from proposed Tettegouche State Park acquisition. Above: The Whitewater State Park Visitors Center with private bluff looming in background.


People Saving Minnesota's Special Places

Parks & Trails Council of Minnesota 275 E. 4th Street; Suite #642; St. Paul, MN 55101-1651 651-726-2457 or 1-800-944-0707 Fax: 651-726-2458 www.parksandtrails.org

TEN HIGHEST KNOWN FLOODS IN ORDER OF FLOW MAGNITUDE CEDAR RIVER AT AUSTIN, MN

DATE OF FLOOD	GAUGE HEIGHT (FT.)	MAXIMUM DISCHARGE (c.f.s.)
September 15, 2004	25.00	Estimate 17,000
July 10, 2000	22.90	15,500
July 17, 1978	20.35	12,400
August 15, 1993	19.43	10,800
July 7, 1978	18.14	10,200
March 29, 1962	17.18	9,530
March 1, 1965	18.87	9,400
March 26, 1950	17.81	8,800
July 2, 1983	17.01	8,690
April 6, 1965	16.21	8,410







SMART INVESTMENTS FOR OUR FUTURE

P R O T E C

M A T E R **Making long-term investments** to protect Minnesota's great outdoors is a smart investment in our future. If we don't act now, we could lose opportunities to protect our water, our wildlife habitat, our tourism economy and an important part of our way of life.

Minnesota Environmental Partnership supports \$150 million in long-term bonding projects that make clean water, protected lands, and healthier communities a real priority.



Restoring Minnesota's Water

Conservation Reserve Enhancement Program (CREP)

The Legislature should invest **\$23 million** in bonding to protect the Red River, Missouri River, and Upper Mississippi Watersheds. The Conservation Reserve Enhancement Program (CREP) would reward farmers who voluntarily set aside 120,000 acres of marginal agricultural land and environmentally sensitive land along waterways to enhance wildlife-habitat, improve water quality, reduce erosion and sedimentation, and reduce the impacts of recurrent flooding. Farmers should be able to choose between temporary and permanent easements.

Red River Flood Damage Reduction & Natural Resource Enhancement

The Legislature should invest **\$6 million** in bonding to fund projects approved through the mediation process to reduce flood damage and enhance natural resources in the Red River Valley.

Wetland Replacement for Local Government Roads

The Legislature should invest **\$4.4 million** to enable local governments to replace wetlands lost because of safety improvements to public transportation. The program would improve water quality and wildlife habitat, provide flood control, and preserve and enhance greenways and wildlife corridors.

Fisheries Acquisition & Improvements

The Legislature should invest **\$1.082 million** in bonding for fisheries acquisition and improvements to acquire, expand, and improve aquatic management areas to protect vital lakefront and trout streams, provide public access, and improve fish habitat.

Stream Protection and Restoration

The Legislature should invest \$500,000 to restore Minnesota streams and rivers that have been altered and degraded by human activity, returning them to their natural flow regimes, restoring habitat for aquatic species, and improving water quality.

Dam Removal

The Legislature should invest \$700,000 for emergency work on dams and the removal of two obsolete dams in Kenyon and Owatonna, Minnesota.



Protecting Minnesota's Land & Water

Native Prairie Bank Easements

The Legislature should invest **\$3 million** to help landowners protect native prairie on their property through conservation easements and meet landowner demand for the program.

Scientific and Natural Areas (SNA)

The Legislature should invest **\$3 million** in bonding to protect and improve over 1000 acres of lands and waters containing the best examples of Minnesota's natural features and heritage, providing public access for hiking, bird and wildlife watching, outdoor classroom field trips, wildflower viewing, and scientific research.

Metro Greenways

The Legislature should invest-\$4 million to help communities protect and connect the best remaining habitat areas, efficiently leverage private and public funding and assistance, and increase access to nature-related recreation.

Critical Habitat Match

The Legislature should invest **\$4 million** to match 1:1 private donations to acquire 4,000 acres of critical fish, wildlife and native plant habitat.

Wildlife Management Area Land Acquisition

The Legislature should invest **\$20 million** for the accelerated acquisition of 22,800 acres of wildlife habitat that will conserve surface water; preserve unique vegetation, natural beauty and open space; and provide areas of outdoor recreation compatible with wildlife management.

Wildlife Management Area Development

The Legislature should invest **\$1 million** to restore 950 acres of wetlands, 2,000 acres of prairie/grasslands and 3,000 acres of openland/brushlands in Wildlife Management Areas.

State Park Acquisition

The Legislature should invest **\$3 million** to purchase lands within legislatively authorized state park boundaries as they become available from willing sellers.

State Forest Land Acquisition

The legislature should invest \$3.3 million to acquire selected forestlands from willing sellers to protect key habitat including trout streams, prevent incompatible development, and improve public access to waterways. Two million dollars of these funds will match over \$2 million federal Forest Legacy funds to provide public access on private, working forestlands and protect Mississippi River water quality.

Local Initiative Grants – Leveraging Private & Local Funds for Land & Water Protections

The Legislature should invest **\$2.5** million to provide matching grants to local governments for acquisition and protection of local natural and scenic areas with outstanding biological, geological, ecological and scenic values, and for larger, natural resource-based parks of regional significance.

Meeker Island Dam Historic Site Access

The Legislature should invest \$388,000 to fund the restoration of and access to this historic site along the Mississippi River in Saint Paul.

Investing in Healthy Communities

Wastewater

Infrastructure Fund (WIF)
The Legislature should invest
\$30.6 million to provide
supplemental grant and loan
funding to high priority
municipal wastewater
projects.

Closed Landfill Bonding

The Legislature should invest **\$26.092 million** to complete the closure of 15 landfill sites to prevent future contamination of groundwater and to protect public health.

State Matching Funds for Drinking Water and Wastewater Projects

The Legislature should invest \$16.28 million to match federal funds at a 1:5 ratio to provide low interest loans to municipalities for drinking water and wastewater projects.

For more information contact:

Gary Botzek

Minnesota Conservation Federation 651-293-9295

Anne Hunt

Minnesota Environmental Partnership 651.290.0154 MEP 651.276.0380 mobile

John Tuma

Minnesota Environmental Partnership 612,991,1093 mobile

www.ProtectOurWater.info



Dear Member of the Senate Capital Investment Committee:

Minnesotans from across the state find common ground in supporting Wildlife Management Areas (WMAs). We who represent the groups listed below encourage the Senate Capital Investment Committee to include an increased investment in Wildlife Management Areas in this year's bonding bill. In 2004, this committee included \$10.6 million for WMAs. We ask that you now consider an investment in WMAs of \$20 million.

WMAs protect critical wildlife habitat across Minnesota. Increasingly, it appears that our state is nearing a crisis of diminishing healthy habitat. For example, many blame this year's low duck harvest on diminishing wetlands and a lack of clean water resources. The situation has caused considerable alarm in some quarters.

This is not news to members of a Citizen's Advisory Committee to the Department of Natural Resources (DNR) that studied the situation. The group recommended in 2003 that the state significantly increase its efforts to protect wildlife habitat throughout the WMA system. The Citizen's Committee report noted that the need for wildlife habitat protection is becoming more urgent as Minnesota faces increased development in rural areas, continued loss of critical wildlife lands, and the escalating cost of land.

The Citizens' Committee also conducted a survey of recreational needs throughout the state, and made very specific recommendations to focus new WMAs in the central growth corridor of the state (between Rochester and St. Cloud), the Minnesota River Prairie in the Southwest, and the Southeast Blufflands.

Established in 1951, Minnesota's wildlife management system is regarded as one of the finest in the country, and it plays a key role in preserving game and non-game wildlife populations. Setting aside these lands benefits all Minnesotans by providing outdoor recreation opportunities for hunting, fishing and wildlife watching, as well as preserving healthy ecological systems. WMAs also protect surface and ground water and help reduce the devastation of flooding. Minnesota's WMA system needs a renewed investment to ensure protection and appropriate use of these lands to meet the needs of future generations.

The Governor recently renewed his recommendation of \$12 million over the next two years for the WMA system, plus the related development funds of \$600,000. This amount represents a substantial investment and will allow the DNR to acquire critical wildlife habitat for new WMAs as well as purchase key lands within existing WMAs in order to increase management efficiency on those lands. Still, it is barely half of the \$44 million recommended by the Citizens' Advisory Committee after careful study. The undersigned ask you to consider an investment of \$20 million, so that new WMAs can be

evenly distributed in the areas of need and significant wildlife habitat can be protected for Minnesotans living today and those who come after us.

Sincerely,

Allison Wolf

Allisa Wolf

The Nature Conservancy

Joe Duggan

Pheasants Forever

Susan Schmidt

Trust for Public Land

Sunan Schmidt

Jane Prohaska

Minnesota Land Trust

Jon Tschohl

Game and Fish Coalition

Jana K. Jess

Lance K. Ness

Fish & Wildlife Legislative Alliance

Gordon Meyer

Minnesota Conservation Federation

Mike LaFleur

Izaak Walton League

John R Schweres

John Schroers

Minnesota Outdoor Heritage Alliance

LOCAL INITIATIVE GRANTS



Empowering Communities to Conserve Priority Land and Water



Advocates' Request: \$2.5M

2004 Agency Request: \$2.5M

2005 Governor's Request: \$ 3M for Regional Nonmetro Parks only

Current Grant Pre-Applications:

Total Requested \$8,547,350

Total Project Cost: \$16,143,400

Leverage \$: 1 local: 1 state
Natural and Scenic Areas
Outdoor Recreation

Leverage \$: 2 local: 3 state Regional Nonmetro Parks

Natural and Scenic Area (4 pre-applications, >100 acres, 1 metro, 3 Greater MN): \$487,500

Regional Nonmetro Park
(8 pre-applications, >630 acres):
\$3,000,900

Outdoor Recreation (58 pre-applications, 10 Metro, 48 Greater MN): \$5,058,950

Challenges Statewide

Opportunities for local governments to acquire larger open space and natural resource lands at reasonable cost are rapidly diminishing, especially in counties in the urban growth corridor between St. Cloud and Rochester and on lakes, streams, and wetlands statewide.

- Development pressure is increasing, especially on lake front and other sensitive shorelands;
- Land prices are rapidly escalating;
- Growing communities need more protected public open space to serve new residents;
- Opportunities to protect key natural lands, including shore lands and woodlands important for water quality, are dwindling;
- Local governments often do not have adequate resources to respond to open space acquisition opportunities in a timely manner.

Failure to aggressively address these issues over the next several years will result in loss of natural habitat, degradation of water quality, and inadequate open space and recreation opportunities to meet growing needs throughout Minnesota.

Partnership Solutions

Local Initiative Grants enable the state to work collaboratively with local governments to address the common goals of open space and natural habitat protection. Local governments acquire the land, are reimbursed for 50-60% of the appraised value, assume the responsibility for ongoing operations and maintenance of these areas, and agree that they will not convert the property to other uses in the future. This partnership allows the state to contribute to the protection of significant public natural resource and recreation areas without incurring long-term operating and maintenance costs. These grants provide a catalyst to encourage local investment in these areas.

These programs address the state's concern about loss of habitat as Minnesota grows while promoting several other state priorities: protecting water quality, acquiring lands that complement existing natural and open space areas, providing environmental education opportunities, providing natural resource-based outdoor recreation opportunities, protecting rare plant and animal communities, and enhancing state, federal and private conservation efforts.

For more information, please contact:

Cordelia Pierson
The Trust for Public Land
651-999-5312
cordelia.pierson@tpl.org

Local Initiative Grant Programs - Preliminary Application Requests as of 1/3/05

Note - Application Deadline March 31, 2005; More Applications Expected

Natura	al and Scenic Area P	rogram				
Legislative District	Applicant	Title	Description	Acres	Grant Request	Total Project
15B Kleis, Opatz	City of Sauk Rapids	Pattison Woods	Acquire 10 acres of oak woods, aspen, alder thicket, mesic and wet-mesic prairie, and wet prairie and sedge meadow plant communities. The oak forest is nearly undisturbed, with several aspen clones and a rich and diverse understory.	10	\$125,000	\$250,000
15A Kleis, Knoblach	City of St. Cloud	Sommersby Woods Preserve	Acquire 23 acres of a high priority oak woodland and wetland community with rare species including 577 Tubercled Rein Orchids, one of the four largest populations of this state-listed endangered species. Designated by the Minnesota County Biological Survey as a Natural Heritage Oak Woodland, it is the second largest of its kind within the St. Cloud city limits.	23	\$262,500	\$525,000
31B Kierlin, Davids	City of Chatfield	Mill Creek Park	Acquire 70 acres of land adjacent to Mill Creek Park, including frontage on the Root River and Mill Creek.	70	\$100,000	\$200,000
36B Pariseau, Garofalo	Randolph Public Schools	Pressnall Preserve	Acquire 10 acres adjacent to baseball and football field to increase and enhance natural and scenic areas and to improve outdoor recreational facilities.	10	\$100,000	\$200,000
	Total 4			103	\$487,500	\$975,000
Regio	nal Nonmetro Park P	Program		1 (1) (P 14) (P) (P)		
Legislative District	Applicant	Title	Description	Acres	Grant Req.	Total Project
	City of Austin	Hormel Nature Center	Acquire 148 acres adjacent to the Hormel Nature Center.	148	\$234,000	\$390,000
15A Kleis, Knoblach	County of Stearns	Honer Property Acquisition	Acquire 313 acres for regional park, including 1/2 lake frontage on Kraemer Lake, 270 acres of forest and wetlands listed with the MCBS.	312	\$1,800,000	\$3,000,000
19A Ourada, Anderson	, County of Wright	Robert Ney Regional Park	Acquire 140 acres to expand Robert Ney Regional Park, now 598 acres of hills, marsh, prairie and forest.	140	\$504,000	\$840,000
18B Dille, Urdahl	County of Wright	Stanley Eddy Regional Park	Acquire 34 acres adjoining Stanley Eddy Regional Park, now 655 acres of hills and big wood forest.	34	\$122,400	\$204,000
15B Kleis, Opatz	City of Sauk Rapids	Mayhew Creek Park	Develop new park with trails, prairie-wetland-woodland restoration, warming house, picnic area.		\$100,000	\$200,000
1 Stumpf, Penas/	County of Marshall	Marshall County Park	Replace old playground equipment to make it safe for children of all ages and the developmentally disabled.		\$50,000	\$100,000
Lieder 18B Dille, Urdahl	County of Meeker	Lake Koronis Regional Park	Renovate campground including three camper cabins and a playground.		\$55,500	\$92,500
15A Kleis, Knoblach	City of St. Cloud	Plum Creek Regional Park	Construct park entry, parking, and paved service road needed to stabilize the bluff and provide non-motorized access to the Great lawn area and Mississippi River. Trail development may include a loop natural trail around the southern oak savanna area. Develop an active playground area along with a picnic shelter and nature interpretive klosk.		\$135,000	\$225,000
	Total 8			634	\$3,000,900	\$5,051,500
Out	door Recreation Pro	gram		and different sections.	e, i en e andarante e e e	THE THE STATE OF T
	Applicant	Title	Description	Acres	Grant Req.	Total Project
	58 Cities and Townships		10 Metro \$1.8M, 48 Greater Minnesota \$3.26M; one acquisition Includes projects in districts represented by Senators Langseth, Larson, Berglin, Higgins, Kierlin, Kleis, Kiscaden, Sams, Senjem, Stumpf, Vickerman, and Wiger	24	\$5,058,950	\$10,116,900
	TOTAL ALL PROGRAMS		70 Pre-Applications	761	\$8,547,350	\$16,143,400

Local Initiative Grant Programs - Preliminary Application Requests as of 1/3/05

Note - Application Deadline March 31, 2005; More Applications Expected

	Outdoor Recreation Pro	gram			$\mathbb{F}_{\{1,2,3\}}(\mathcal{F}_{4},\mathbb{F}_{2},\mathbb{F}_{3},\mathbb{F}_{3})$
Patternance	Applicant	Title	Description	Grant Request	Total Project
OR	City of Aitkin	Skatepark	Develop skate park.	\$42,500	\$85,000
OR	City of Sauk Rapids	Autumn Ridge Splash Park	Develop a splash pad water park with picnic shelter, trails and landscaping.	\$150,000	\$300,000
OR	City of Sauk Rapids	Riverfront Park	Redevelop park with new playground, restrooms, trails, landscaping.	\$750,000	\$1,500,000
OR	City of New Germany	Tower Park	Redevelop playground.	\$5,000	\$10,000
OR	City of Center City	Water Tower Park	Develop park including shelter, picnic tables, recreation area, new playground equipment, volleyball court, ice skating rink, basketball court.	\$15,000	\$30,000
OR	City of Wyoming	Goodvieiw Park	Trails and landscaping.	\$50,000	\$100,000
OR	City of Barnesville	Wagner Park	Develop bike/hike trail, bathroom/shower facility.	\$66,500	\$133,000
OR	City of Bagley	City Park	Remove the wooden playground equipment and replace it with equipment for children 2-5 years old and one or two pieces aimed at children ages 5-12.	\$12,500	\$25,000
OR	City of Grand Marais	Skate Park	Develop skate park.	\$60,000	\$120,000
OR	City of West Concord	Memorial Park	Repair the tennis court, add a new picnic structure, a basketball court and walking path.	\$40,000	\$80,000
OR	City of Osakis	Osagi Park	Replacement of outdated non-compliant playground equipment.	\$50,000	\$100,000
OR	City of Chatfield	Mill Creek Park	Roller rink, lighting and skate park.	\$40,000	\$80,000
OR	City of Brahan	Northwest Park	Develop new park with skateboard/BMX area, picnic shelter, playground, basketball court, observation pier.	\$70,000	\$140,000
OR	Township of Balsam	Township Park	Redevelop playground.	\$25,000	\$50,000
OR	City of Coleraine	Cotton Park	Restoration of Cotton Park including a swimming beach, beach house, public water access, picnic area and provide visitor info w/ kiosk	\$10,000	\$20,000
OR	City of International Falls	Riverside Park	Trails, picnic area, and fishing pier at existing city-owned property adjacent to Rainy River	\$10,000	\$20,000
OR	City of Madison	Madison Memorial Athletic Park	Upgrade existing 1950 facility with new restrooms, access trails, lighting, playground, picnic tables, parking and fencing.	\$62,500	\$125,000
OR	City of Arco	Anderson Park	Campground development, playground equipment and walkways.	\$10,000	\$20,000
OR	City of Hendricks	Hendricks Park	Trail, fishing pier, restrooms and playground.	\$22,500	\$45,000
OR	City of Welcome	Welcome Diamonds	Acquisition and development of baseball diamonds and support facilities.	\$125,000	\$250,000
OR	Township of Biscay	Biscay Park	Township park development.	\$25,000	\$50,000
OR	City of Winsted	Skate Park	Develop skate park.	\$15,000	\$30,000
OR	City Of Austin	Community Park	Picnic pavilion.	\$50,000	\$100,000
OR	City of Worthington	Watland Park	Development of playground facilities, walkways and parking.	\$30,000	\$60,000
OR	City of Byron	Soccer Complex	Creating 4 youth baseball fields and one regulation field along with parking and play ground.	\$500,000	\$1,000,000

City of Edgerton City of Hector	City Park	Dlayeraund and pionic sholter		
City of Hector		Playground and picnic shelter.	\$6,000	\$12,000
	Municipal Pool Improvements	Pool repairs to correct severe leaking.	\$20,000	\$40,000
City of Lonsdale	City Park	City park facilities.	\$25,000	\$50,000
City of New Prague	Sliding Hill	Develop sliding hill, skatepark, pathways, softball fields, hockey rinks, warming house, parking area.	\$40,000	\$80,000
City of Princeton	Field of Dreams	Enhance existing ballfield.	\$15,000	\$30,000
City of Zimmerman	. Community Park	Re-configure existing community park to increase the functionality of the park and to add baseball and softball fields, hockey rinks and update play ground	\$75,000	\$150,000
City of Eveleth	Veteran's Park	Construct ADA shower/restroom, install sanitary sewer service to building, construct RV dump station, construct 17 additional campsites, develop three ADA campsites, install underground power lines and water lines to campsites & buildings.	\$167,450	\$334,900
Township of Fredenberg	Community Park	New picnic shelter, redevelop tennis court and hockey rink.	\$50,000	\$100,000
City of Paynesville	City Park	Replace existing shelter.	\$10,000	\$20,000
•	<u> </u>	· · · · · · · · · · · · · · · · · · ·	\$15,000	\$30,000
City of Sauk Centre	-	· · · · · · · · · · · · · · · · · · ·	\$45,000	\$90,000
City of St. Cloud	Wilson Park	Build the Kaleidoscope playground In Wilson Park. The project consists of a fully accessible playground structure designed for all abilities with resilient rubber matt surfacing.	\$90,000	\$180,000
City of Long Prairie	Harmony Park	Construct combination picnic shelter, environmental interpretive center, warming house.	\$15,000	\$30,000
City of Staples	Dower Lake Park	-	\$5,000	\$10,000
City of Elgin		·	\$5,000	\$10,000
City of Plainview	Orchard Hills Park	Picnic shelter, playground and landscaping.	\$30,000	\$60,000
City of Plainview	Swimming Pool	Swimming pool and restroom renovations.	\$250,000	\$500,000
	_		•	\$40,000
City of Verndale	Baseball Park	Replace the dugouts, build some bleachers with a roof. Add agrilime and black	\$18,500	\$37,000
in the factor of		dirt to the playing field for better drainage. Replace the backstop fence. Add a scoreboard. Build a batting cage.	9	
City of Lewiston	City View Park	Ballfield, picnic shelter, restrooms, playground and basketball court and sand volleyball court.	\$40,000	\$80,000
City of Stockton	Hinton Park	·	\$10,000	\$20,000
City of Canby	Pine Street Park	Develop playground, skating, basketball courts and walking trail.	\$45,000	\$90,000
Greater MN Total 48			\$3,258,450	\$6,516,900
·				
City of East Bethel	John Anderson Park	Picnic shelter, restrooms, trails, playground, parking and warming house.	\$118,500	\$237,000
	Township of Fredenberg City of Paynesville City of Roscoe City of Sauk Centre City of St. Cloud City of Long Prairie City of Staples City of Elgin City of Plainview City of Plainview City of Verndale City of Stockton City of Canby	Township of Fredenberg City of Paynesville City of Roscoe City of Sauk Centre City of St. Cloud City of St. Cloud City of Long Prairie City of Staples City of Elgin City of Plainview City of Plainview City of Verndale City of Stockton City of Stockton City of Stockton City of Canby Greater MN Total 48 City of East Bethel City of Paynesville City Park City Park Morningview Park Morningview Park Morningview Park Swillson Park Morningview Park City Park Morningview Park Swimming Pool Wedgewood Park Baseball Park Hinton Park Pine Street Park	construct RV dump station, construct 17 additional campsites, develop three ADA campsites, install underground power lines and water lines to campsites & buildings. Township of Fredenberg City of Paynesville City Park City Park City of Roscoe City of Sauk Centre Morningview Park City of Sauk Centre Morningview Park City of St. Cloud Wilson Park Build the Kaleidoscope playground. City of St. Cloud Wilson Park Build the Kaleidoscope playground In Wilson Park. The project consists of a fully accessible playground structure designed for all abilities with resilient rubber matt surfacing. City of Long Prairie Harmony Park Construct combination picnic shelter, environmental interpretive center, warming house. City of Staples Dower Lake Park City of Elgin Whitewater Trout Stream Trail City of Plainview Orchard Hills Park City of Plainview City of Plainview City of Plainview City of Plainview City of Verndale Baseball Park Baseball Park Baseball Park City of Lewiston City of Lewiston City View Park City of Stockton City of Stockton City of Canby Greater MN Total 48 City of East Bethel John Anderson Picnic shelter, restrooms, trails, playground, parking and warming house. City of East Bethel John Anderson Picnic shelter, restrooms, trails, playground, parking and warming house.	City of Eveleth Veteran's Park Construct ADA shower/restroom, install sanitary sewer service to building, construct RV dump station, construct 17 additional campistes, develop three ADA campsites, install underground power lines and water lines to campsites & buildings. Community Park City Park Construct new playground. City of Sauk Centre Morningview Park Vilson Park Build the Kaleidoscope playground In Wilson Park. The project consists of a fully accessible playground structure designed for all abilities with resilient rubber matt surfacing. City of Long Prairie Harmony Park City of Staples City of Staples City of Staples City of Plainview City of Verndale Baseball Park City View Park City View Park City View Park City Of Staples City Canby Greater MN Total 48 Construct ADA shower/restroom, install sanitary sewer service to duditional campises, install underground power lines and water lines to campsites & buildings, install underground power lines and water lines to campsites & \$50,000 State and park with rail connections to local area trails State and park and park with trail connections to local area trails Suild the Kaleidoscope playground In Wilson Park. The project consists of a fully accessible playground structure designed for all abilities with resilient rubber matt surfacing. Construct combination picnic shelter, environmental interpretive center, stage and surfacing. Construct combination picnic shelter, environmental interpretive center, stage and surfacing. Stage and surfacing. City of Elgin Vihitewater Trout Viliant park Pricinic shelter Viliant park Pricinic shelter Viliant park Vili

OR	City of Fridley	Tennis Courts	Replace and resurface existing tennis courts.	\$21,500	\$42,000
OR	City of Ramsey	Lion's Park	Construct a 5,000 sq ft park building in either Elmcrest or Central Park.	\$250,000	\$500,000
OR	City of Champlin	All parks	City parks.	\$500,000	\$1,000,000
OR	City of Minneapolis Park & Recreation Board	Kenwood Park	Reconstruction of 6 tennis courts, fencing, windscreens, backboard, landscaping and drinking fountain.	\$75,000	\$150,000
OR	City of Mound	Sorbo Park	Replace playground.	\$20,500	\$41,000
OR	City of North St. Paul	Snowman Park	Develop a gateway park connecting the local community to the trail and provide parking, restrooms and cultural resources to trail users predominantly from outside the area.	\$450,000	\$900,000
OR	City of Hugo	Diamond Point East Park	Neighborhood park.	\$125,000	\$250,000
OR	City of Newport	Loveland Park	Redevelop hockey and pleasure rinks, lighting, warming house, and rehabilitation of the current warming house into a picnic shelter.	\$75,000	\$150,000
OR	City of Oakdale	Garden Boulevard Park	Playground, trails, basketball court, open play areas, parking, site amenities and parking.	\$165,000	\$330,000
	Metro Total 10			\$1,800,500	\$3,600,000
	Total 58		Total acquisition: 24 acres	\$5,058,950	\$10,116,900



Metro Greenways

Protecting and Enhancing Natural Lands in the Metropolitan Region



Current Need: >\$4,000,000

Governor's Request: \$1,000,000

Regionally Important Natural
Areas Unprotected:
Over 100,000 acres

Development Rate in Metropolitan Region: 60 acres/day

Proposed Results with \$4M: 1000 acres protected

Metro Greenways Leverage of Federal, Local, and Private Funds:

1: 2 federal, local and private funds

Priority Project Areas:

Minnetrista Greenway
Crow River Area
Upper Mississippi and Elk
River Area
Sand Hill Crane Natural Area
Cedar Creek Natural Area
Carlos Avery/Sunrise River
Rush Creek Headwaters
St. Croix River Valley
Rice Creek Area
Lower Mississippi River
Northern Dakota Greenway
Vermillion River Area
Cannon River/Chub Creek
Minnesota River Valley

As communities in the Twin Cities metropolitan region grow, the natural lands so essential to their quality of life are under increasing pressure from development, and communities need help protecting priority lands to provide critical economic, social, and environmental benefits.

Loss of Open Space: Each day, nearly 60 acres of fields, forests and wetlands in the metro area are lost to development as one million more people and 500,000 more households are arriving here in the next 30 years. Of the region's original habitat, only four percent remains, and over 100,000 acres is now unprotected.

Increasing Demand and Need for Assistance: Communities metro-wide recognize that this pressure on the area's remaining natural lands is intensifying, but many lack the technical expertise and funds to protect them and are asking for help.

Attract and Retain Businesses and Residents: People choose to live where they have access to natural areas, and a healthy metropolitan region will continue to attract and retain businesses and residents.

Sustain the Local Property Tax Base: Conservation helps maintain or enhance nearby private property values.

Provide Access to Fish and Wildlife Recreation: Providing fish and wildlife recreation opportunities close to home is important in high growth Minnesota; children growing up in developed areas will be able to experience the natural world.

Working with willing sellers, local governments, and nonprofit conservation partners, DNR Metro Greenways will provide grants or directly purchase conservation easements or fee title in focus areas mapped with community participation (see map on reverse side).

Bonding \$4M for DNR Metro Greenways will:

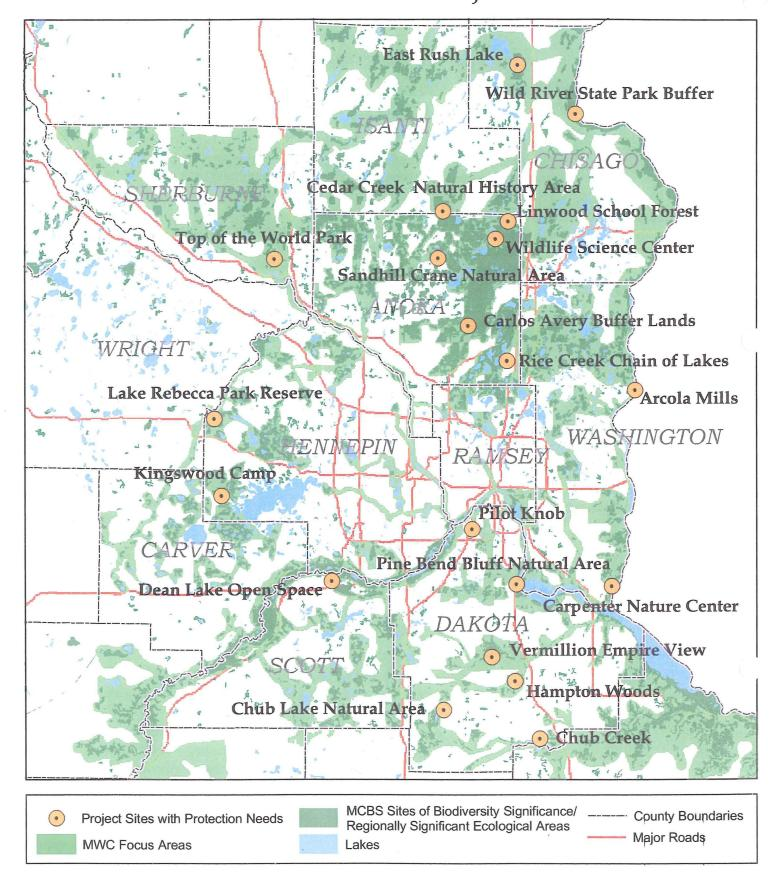
- help communities protect and connect the best remaining habitat areas,
- efficiently leverage private and public funding and assistance, and
- increase access to nature-related recreation.

Absent this investment, much of the region's remaining native habitat is likely to be lost, and what remains will continue to escalate in price, making its preservation even more difficult in the future.

For more information, please contact:

Cordelia Pierson, The Trust for Public Land
651-999-5312 cordelia.pierson@tpl.org

Metro Greenways Land Protection - Project Sites



Metro Greenways Site Nominations 2004 DRAFT 12/21/04

DISTRICT	NOMINATOR	PROJECT NAME	LOCATION	DESCRIPTION	ACRES	4.48(3)(3)(3)	OTAL OST 5	Metro Greenways REQUEST	
	Minnesota Land Trust (MLT)		Sunrise Township, Chisago County	High-quality forested property adjacent to Wild River State Park to be protected with conservation easement on private land	80	S	425,000	\$ 200,00	landowner partial donation, MLT
	The Trust for Public Land (TPL)	East Rush Lake	Nessel Township, Chisago County	High-quality mixed hardwoods, wetland and lakeshore for new Wildlife Management Area/Aquatic Management Area acquisition	670	S	800,000	\$ 450,00	TPL, DNR Div. of Fish and Wildlife, private donors
, ,	Three Rivers Park District	Lake Rebecca Park Reserve Addition	Greenfield, Hennepin County	Three river-front parcels on Crow River to be acquired and added to Lake Rebecca Regional Park	13	\$ 1	,500,000	\$ 900,00	Metropolitan Council
33A Olson, Smith	Hennepin County	Kingswood Camp	Minnetrista, Hennepin County	Rare tamarack bog and adjacent maple-basswood forest to be protected with conservation easement on private camp land	10	\$	175,000	\$ 150,00	Hennepin County, potential landowner partial donation
35A Robling, Beard	City of Shakopee	Dean Lake Park/Open Space	Shakopee, Scott County	City to protect key open space on larger parcel	63	\$ 2	,535,000	\$ 535,00	0 City of Shakopee
	Dakota County/ Stephen Gergen	Chub Creek	Randolph, Dakota County	Forested land on Chub Creek to be protected with conservation easement and fee title for city park/school facility	34	S	600,000	\$ 200,00	Dakota County
	Friends of the Mississippi River	Chub Lake Natural Area- Swedeen	Eureka, Dakota County	Oak forested parcel with Chub Lake shoreline adjacent to Wildlife Management Area to be protected with conservation easement	13	\$	60,000	\$ 30,00	0 Dakota County
	Friends of the Mississippi River	Chub Lake Natural Area- Kuhns	Eureka, Dakota County	Oak forested parcel with Chub Lake shoreline adjacent to Wildlife Management Area to be protected with conservation easement	18	S	108,000	\$ 40,00	0 Dakota County
	Friends of the Mississippi River	Hampton Woods	Hampton Township, Dakota County	Good-quality oak forest to be protected with conservation easement on private land	55	S	440,000	\$ 200,00	Dakota County
	The Trust for Public Land	Pilot Knob/Oheyawahi - Phase 1	Mendota Heights, Dakota County	Protection of key natural, historic, and cultural site at junction of Minnesota and Mississippi Rivers through acquisition of fee title on 8 acres and conservation easement on 4 acres, with City, County and DNR partnership proposed	12	S 2	,000,000	\$ 750,00	Dakota County, City of Mendota Heights, Natural and Scenic Area and Remediation Fund Grants, private sources
Hackbarth	Anoka Conservation District	Cedar Creek Natural History Area	East Bethel, Anoka County	Enhance and buffer existing Cedar Creek Natural History Area prairie with conservation easements on multiple parcels with Minnesota County Biological Survey-mapped natural communities	260	\$	970,000	\$ 950,00	0 Anoka Conservation District and Cedar Creek Natural History Study Area
	Anoka County Parks	Sandhill Crane Natural Area	East Bethel, Anoka County	Enhance and buffer existing Sandhill Crane Natural Area with conservation easements on four parcels, some containing Minnesota County Biological Survey-mapped natural communities	253	\$ 1	,265,000	\$ 500,00	possible landowner donations
48A Jungbauer, Hackbarth	City of Elk River	Top of the World Park Addition	Elk River, Sherburne County	High quality oak forest to be acquired and added to existing City open space/passive park	80	\$ 1	,800,000	\$ 500,00	O City of Elk River, Natural and Scenic Area Grant
Vandeveer	Anoka Conservation District	Linwood School Forest	Linwood Township, Anoka County	Land with a variety of Minnesota County Biological Survey-mapped natural communities adjacent to Mikkleson Wildlife Management Area to be protected with conservation easement	160	\$ 1	000,000	\$ 160,00	0 landowner (township) donation
Vandeveer	Anoka Conservation District	Wildlife Science Center	Linwood Township, Anoka County	A variety of Minnesota County Biological Survey-mapped natural communities adjacent to Carlos Avery Wildlife Management Area to be protected with conservation easement	140	S	850,000	\$ 200,00	0 landowner donation
	Anoka County Parks	Rice Creek Chain of Lakes Park Preserve Addition	Centerville, Anoka County	Addition of land with a variety of natural communities on Centerville Lake to existing city park land	88	S	950,000	\$ 570,00	0 Metropolitan Council
	Arcola Mills Historic	Arcola Mills	Stillwater, Washington County	High-quality forested land on St. Croix River and tributary stream to be protected with conservation easement	45	\$ 1	,500,000	\$ 500,00	landowner partial donation, possible federal Forest Legacy funds
	Foundation	ļ	1					1	runus

State Forest Land Acquisition

Leveraging Federal Forest Legacy Funds to Keep Working Forestlands Working and Protecting Key Forestlands



Current Need (Total of two parts):

\$3,300,000

Governor's Request:

\$1,000,000

Part 1: Leveraging Federal Forest Legacy Funds: \$2,000,000

Part 2: Key Forestland Acquisition: \$1,300,000

Part 1: Proposed Forest Legacy Projects:

Brainerd Lakes Forest Legacy
Over 5000 acres private, working forestlands in
Pillsbury and Crow Wing state forests
Over 6.5 miles of riverfront lands plus shallow lakes

DNR would acquire conservation easements on private, working forestlands in the high-growth Brainerd Lakes region, including 5000 acres within and adjacent to the Pillsbury and Crow Wing State Forests, 6 ½ miles on the Pine River and Pelican and Peterson creeks, and numerous shallow lakes. The federal Forest Legacy program would provide \$3M, as recommended by President Bush, for \$1M of state investment. The private landowner has already signed an option to protect these 5000 acres with a working forest conservation easement. Negotiations are underway to protect more forestland, leveraging more federal Forest Legacy funds in other areas of Minnesota.

Forest Legacy Project Benefits:

- Protect key habitat and water quality
- Support local forest economy and tax base
- Prevent incompatible development
- Provide public access on private working forest lands with conservation easement

Part 2: Key Forest Acquisition:

344 acres state forest Sand Dunes State Forest Richard J. Dorer State Forest St. Croix State Forest

Project Benefits:

- Protect trout streams and floodplain forests
- Allow public access to waterways and missing trail segments
- Facilitate management

DNR would acquire fee title on 344 acres of private lands from willing sellers within Sand Dunes, Richard J. Dorer, and St. Croix state forests. These acquisitions would provide access to and protect a trout stream and protect the integrity of floodplain forests.

For more information, please contact:

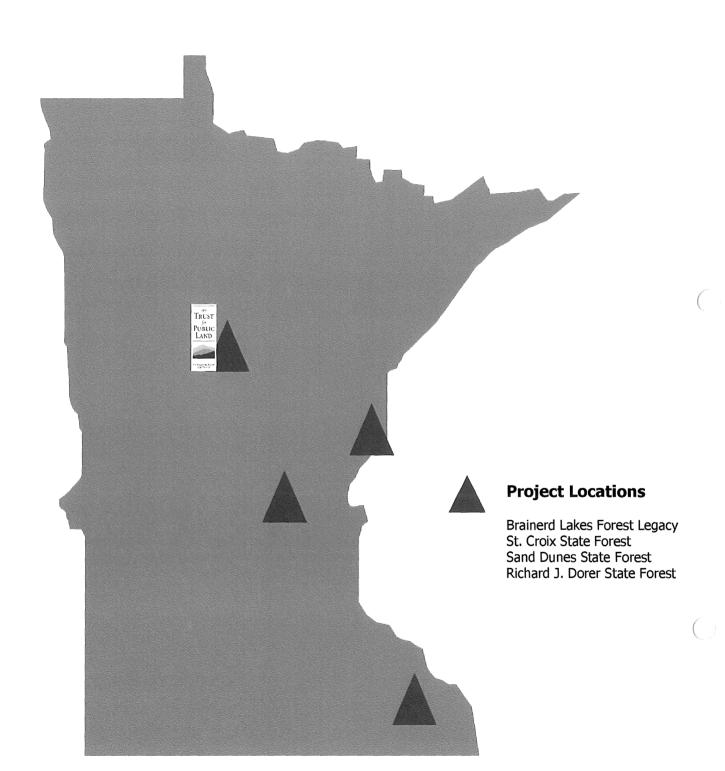
Cordelia Pierson
The Trust for Public Land
651-999-5312 cordelia.pierson@tpl.org
Allison Wolf
The Nature Conservancy

awolf@tnc.org

612-331-0778

State Forest Land Acquisition

Leveraging Federal Forest Legacy Funds to Keep Working Forestlands Working and Protecting Key Forestlands




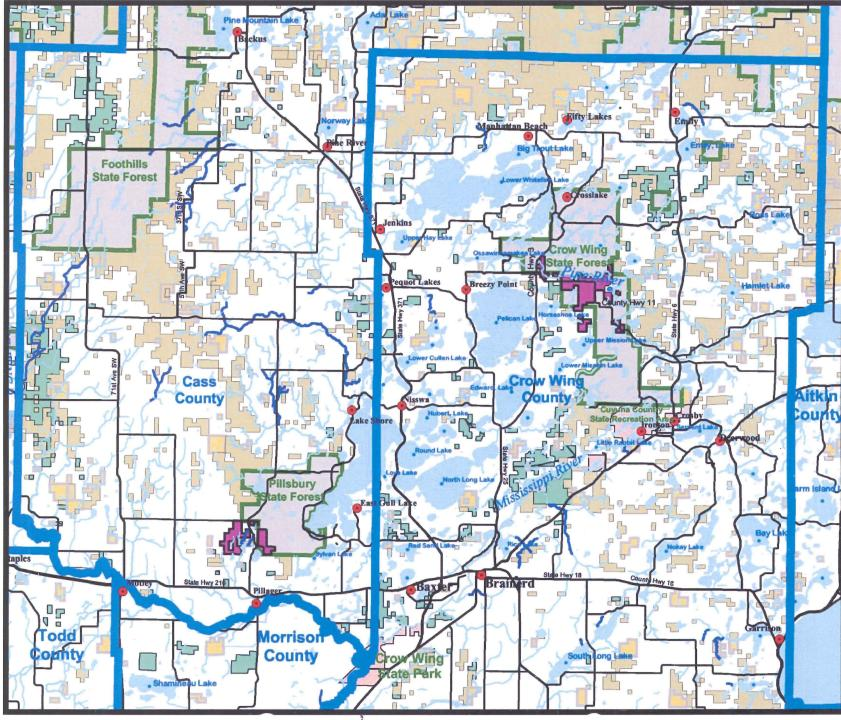
0 1 2

Scale:









TRUST for PUBLIC LAND



Midwest Regional Office 2610 University Ave. Suite 300 St. Paul, M N 55114 T. 651-917-2240 F. 651-917-2248 www.tpl.org To: Senate Capital Investment

From: Cordelia Pierson, The Trust for Public Land

Date: January 5, 2005

Re: State Commitment to Match Federal Forest Legacy Funds to Purchase Working Forest Conservation Easements

Minnesota can become competitive nationally to keep working forestlands working by committing state bonding funds to match federal Forest Legacy funds, with every state dollar bringing up to three federal dollars to Minnesota. (3:1 ratio of federal to state funds) Including \$3M in the bonding bill for State Forest Acquisition, with part to match federal Forest Legacy funds, will help Minnesota compete for more federal funds beyond the \$2M secured in November 2004 for Minnesota's top priority Brainerd Lakes Forest Legacy and is strongly supported (see list on reverse). Funding below \$3M may compromise Minnesota's competitiveness for these federal funds.

Other states have committed substantial funds and have attracted major federal investments in working forests:

- Maine: \$2.45M from Land for Maine's Future Board to protect 25,800 acres at Mt. Blue/Tumbledown Mountain area, leveraging \$3.1M in federal funds (\$2.77M from Forest Legacy (FL) and \$366,000 from state-side Land and Water Conservation Fund (LWCF)); voters passed \$50M statewide bond in Nov. 1999
- Montana: \$6.3M from Montana Fish, Wildlife and Parks to protect 140,000 acres in Thompson and Fisher river valleys, leveraging \$26M in federal funds (\$15.7 M FL; \$10.3 M Coop. Endangered Species Act Section 6/Habitat Conservation Plan)
- New Hampshire: \$2M state grant to protect 171,000 acres at Connecticut Lakes, south of the Canadian border, leveraging \$11.25M in federal funds; part of over \$11M state funding for Land and Community Heritage Investment Program
- New Jersey: \$1.8M from NJ DEP Green Acres Program funds to protect 600-acre Crown Towers and 1200-acre Gerard Woods properties, leveraging \$6.2 M of federal funds (FL); roughly \$115M per year for NJ DEP Green Acres program
- New York: \$500,000 from State Environmental Protection Fund (EPF) for protection of 600 acres at Pochuck Mountain, leveraging over \$1.28M in federal funds (FL); EPF \$30 38M annually from 2001-2004, with \$285M for all state land acquisition from 2000-2004
- Massachusetts: State Self-Help Watershed Protection Program to protect 235 acres at Belmont Springs with \$1.383M in federal funds; state invested \$235.3 million from 2000 2004

Brainerd Lakes Forest Legacy List of Supporters of State Request to Match Federal Funding

Cass County Board of Commissioners Crow Wing County Board of Commissioners Crow Wing County Parks Commission

Brainerd Lakes Area Conservation Collaborative (BLACC)

Initiative Foundation

Minnesota Conservation Federation

Minnesota Deer Hunters Association (MDHA)

Minnesota Environmental Partnership (MEP) and 53 of its member organizations

Minnesota Forest Industries Association

Minnesota Land Trust

Minnesota Lakes Association

Potlatch Corporation

Rivers Council

Ruffed Grouse Society

The Nature Conservancy (TNC)

The Trust for Public Land (TPL)

Whitefish Area Property Owners Association

1000 Friends of Minnesota

Senate authors:House authors:Senator Tom SaxhaugRep. Larry HowesSenator Carrie RuudRep. Loren SolbergSenator Leroy StumpfRep. Tom HackbarthSenator Tom BakkRep. Joe HoppeSenator Rod SkoeRep. David Dill

State agencies supporting federal request:

MN Board of Water and Soil Resources (BWSR)

MN Department of Natural Resources (DNR)

MN Pollution Control Agency (MPCA)

Minnesota House Speaker Sviggum and Rep. Zellers also sent letters to the Minnesota delegation supporting the federal request.

Rep. Irv Anderson

Dear Majority Leader Johnson and Senator Langseth:

As you negotiate a bonding bill, we request that you include four forestry priorities:

Reforestation:
County Reforestation:
Forest Roads and Bridges:
State Forest Acquisition, incl. Forest Legacy:

\$3M (House \$3M, SF 3057 \$3M) \$1M (House \$0, SF 3057 \$1M) \$1M (House \$0, SF 3057 \$1M) \$3M (House \$1M, SF 3057 \$2M)

These four priorities help Minnesota implement the recommendations of the Task Force on the Competitiveness of Minnesota's Primary Forest Products Industry while continuing to protect the state's waters and wildlife lands.

The two reforestation requests and the forest road and bridges request help "increase wood and fiber availability, quality and production from public and private lands while continuing to protect the environment," the first recommendation of the Task Force on the Competitiveness of Minnesota's Primary Forest Products Industry. Minnesota Forest Industries (MFI) selected these three requests as its top priorities, with State Forest Acquisition as its second priority.

With a State Forest Acquisition appropriation of \$3M, Minnesota will leverage 3:1 federal to state funds to keep working forests working in Minnesota. A total of \$3 M would provide \$1M to match pending Forest Legacy requests on additional forest industry lands. The US House Interior Appropriations Subcommittee is considering cutting federal Forest Legacy in the next two weeks, and a strong commitment of state matching funds is critical now to keep Minnesota competitive nationally for federal Forest Legacy funds.

Thank you for considering these forestry-related requests as you conclude negotiations on a bonding bill.

Allison Wolf

The Nature Conservancy

Cordelia Pierron

Cordelia Pierson
The Trust for Public Land

Potlatch Corporation


Wayne Brandt

Lisa Stocker

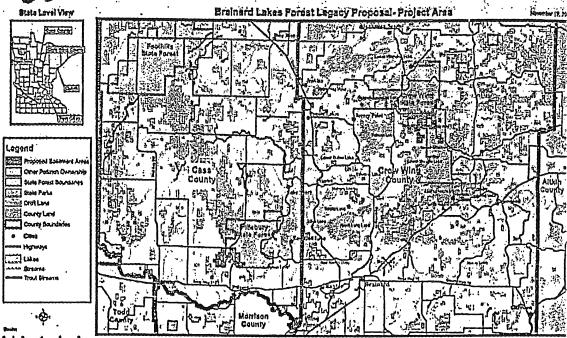
Minnesota Forest Industries

Cc: Rep. Matt Entenza

Rep. Loren Solberg



FUIÇICI GESEMBIL PROGRAMA 'UULU-UULU'UN TOPESES



A working-forest agreement, which is contingent upon federal Forest Legacy program funding between the Trust for Public Land and Potlatch Corp would protect nearly 5,000 acres of lan (shown in purple) adjacent to the Crow Wing and Pillsbury State Forests from development, thu connecting more than 22,000 acres of already-protected forest lands vulnerable to the resider tial and commercial growth pressures in the area.

By Vince Meyer Contributing Writer

Brainerd, Minn. — A grant is awaited for a proposed agreement between the Trust for Public Land and Potlatch Corp., that would keep 4,790 acres of Crow Wing County forest forever protected from development.

The land, valued at \$4 million, is about 15 miles north of Brainerd and located in two separate parcels adjacent to Crow Wing State Forest and Pillsbury State Forest. Potlatch would retain management rights, but the land would not be developed and would remain open to public recreation.

The plan is contingent on the Trust for Public Land getting a \$3 million grant from the federal government through its Forest Legacy Program, which protects forests from being converted to other uses.

"I feel very optimistic that it will happen," said Susan Schmidt, state director for the Trust for Public Land. "Of all the conservation tools we have, this is one of the few that is getting increased funding at the federal level. It's not facing the tight purse strings that other programs are."

Schmidt said she will learn within the next month if the grant has been approved.

"This is meant to buffer and protect the existing state forests and is in the path of very heavy development out of Brainerd," she said. The Trust, a national land-conservation organization, said half the land is a combination of naturally regenerating aspen, birch, jack or red pine, oak, lowland hardwoods, wetlands and open water. The other half is reforested red or jack pine.

Potlatch has been under pressure in recent years to sell its lands in areas where the population is growing fast, such as the Brainerd lakes area, said Mark Benson, Potlatch public affairs director. Recently, Potlatch sold a 66-acre tract north of Pillager to a private developer who is building single-family homes on the land, much to the consternation of local residents. This new "conservation easement" would prohibit that from happening elsewhere.

"This is a win-win situation for Potlatch, Minesotans, and conservation," Benson said.
"This is an alternative to selling lands for deveopment. We will continue to manage the land in a sustainable manner and the public will retain access to that land."

This is the first agreement of this type between Potlatch and the Trust for Public Lanin Minnesota. A similar agreement was reache in Idaho. Potlatch also has sold land to The Nature Conservancy in Arkansas. If this new Minnesota sale happens it would create a nearly 22,000-acre tract of public land.

SOUTH SUBURBAN EDITION . WWW.TWINCITIES.COM

LOCAL NEWS

METRO/REGION

BRAINERD

*Plan would protect 5,000 acres of forest

Land Trust, Potlatch to seek easement

BY DENNIS LIEN
Pioneer Press

Almost 5,000 acres of forest in the Brainerd area would be protected from rapidly encroaching development under a conservation easement being worked out by the Trust for Public Land and the Potlatch Corp.

The two organizations have agreed to pursue the easement, which would permanently bar residential and commercial development on the property but would allow Washington-based Potlatch to retain owner-

ship and to continue to log trees in a sustainable way.

The land that would be protected is about 15 miles north of Brainerd, a prime vacation destination, and is next to the Crow Wing and Pillsbury state forests. The deal depends on funding from the federal Forest Legacy program, which is designed to prevent forests from being converted to other uses.

"This is meant to buffer and protect the existing state forests and is in the path of very heavy development out of Brainerd," said Susan Schmidt, Minnesota director of Trust for Public Land.

"Potlatch has already sold some land and is feeling a tremendous amount of pressure," she said. "Their lands can't compete in the private marketplace. This is a perfect solution, if we succeed."

The Trust for Public Land, a national land-conservation organization, said half the land is a combination of naturally regenerating aspen, birch, jack or red pine, oak, lowland hardwoods, wetlands and open water. The other half is reforested red or jack pine.

If the easement, a tool commonly used for protecting property from development, is placed on the property, it would be one of Minnesota's largest

Forest Legacy-funded protection efforts. The easement, which would give the public some recreational and hunting access to the property, would be held by the Minnesota Department of Natural Resources.

The DNR has submitted a Forest Legacy Program funding request of \$2.8 million to the U.S. Forest Service, which will consider the state's request and submit recommendations to Congress. Almost \$1 million in non-federal matching still must be raised from a variety of state, county and private sources.

Dennis Lien can be reached at dlien@pioneerpress.com or 651-228-5588.